scientific data

Check for updates

DATA DESCRIPTOR

OPEN Country Compendium of the Global RIPTOR Register of Introduced and Invasive Species

Shyama Pagad^{1,2 ⊠}, Stewart Bisset³, Piero Genovesi^{2,4}, Quentin Groom⁵, Tim Hirsch^{®6}, Walter Jetz^{7,8}, Ajay Ranipeta^{7,8}, Dmitry Schigel^{®6}, Yanina V. Sica^{7,8} & Melodie A. McGeoch^{®2,3} ⊠

The Country Compendium of the Global Register of Introduced and Invasive Species (GRIIS) is a collation of data across 196 individual country checklists of alien species, along with a designation of those species with evidence of impact at a country level. The Compendium provides a baseline for monitoring the distribution and invasion status of all major taxonomic groups, and can be used for the purpose of global analyses of introduced (alien, non-native, exotic) and invasive species (invasive alien species), including regional, single and multi-species taxon assessments and comparisons. It enables exploration of gaps and inferred absences of species across countries, and also provides one means for updating individual GRIIS Checklists. The Country Compendium is, for example, instrumental, along with data on first records of introduction, for assessing and reporting on invasive alien species targets, including for the Convention on Biological Diversity and Sustainable Development Goals. The GRIIS Country Compendium provides a baseline and mechanism for tracking the spread of introduced and invasive alien species across countries globally.

Background & Summary

The need for up-to-date information on introduced species that harm the natural environment grows alongside their numbers, distributions and impacts on biodiversity and ecosystem service¹. An assessment of the current status and trends in invasive alien species, their impacts and drivers, as well as their management and policy options is currently underway by the Intergovernmental Science-Policy Platform on Biodiversity and Ecosystem Services (IPBES)^{2,3}. The post-2020 target for invasive alien species by Parties to the Convention on Biological Diversity is under consideration⁴, and the 2030 Sustainable Development Goals include a target on the prevention of invasive alien species on land and in water systems⁵. These policy instruments require baseline data on the presence, trends of introduction and establishment, and impacts of invasive alien species.

Central to informing these processes, and to refining management and policy responses so that more rapid progress is made to achieving them, is information on the identity and distributions of the species concerned⁶. To support prioritisation of management efforts, information is also specifically needed on that subset of introduced species that negatively impact biodiversity and ecosystems⁷. Countries require such data, inter alia, to identify and keep track of novel invasions, prioritise investment in prevention and control efforts and meet multinational reporting obligations. Global aggregates of such data are essential (i) for countries to identify invasion risks from neighbouring regions, (ii) to identify gaps in taxonomic and distributional information, (iii) to prioritise and implement suitable prevention and surveillance measures, and (iv) for mandated policy reporting on this threat to biodiversity and ecosystems.

While substantive progress has been made over the recent decade to collate data on alien species and their distributions (e.g.⁸⁻¹⁰), these are largely taxon-specific, remain in the research arena and are not readily accessible to countries. Mostly they do not distinguish between alien species per se and the subset of these that harm

¹University of Auckland, Auckland, New Zealand. ²IUCN SSC Invasive Species Specialist Group, Auckland, New Zealand. ³Department of Environment and Genetics, LaTrobe University, Melbourne, 3086, Victoria, Australia. ⁴Institute for Environmental Protection and Research (ISPRA), Rome, Italy. ⁵Meise Botanic Garden, Meise, Belgium. ⁶Global Biodiversity Information Facility (GBIF) Secretariat, Universitetsparken 15, DK-2100, Copenhagen Ø, Denmark. ⁷Department of Ecology & Evolutionary Biology, Yale University, New Haven, CT, USA. ⁸Center for Biodiversity & Global Change, Yale University, New Haven, CT, USA. [⊠]e-mail: s.pagad@auckland.ac.nz; m. mcgeoch@latrobe.edu.au

Term	Description
Alien	Synonymous with Introduced. A species, subspecies or (for plants) variety or cultivar, moved by human activities beyond the limits of its native geographic range, or resulting from breeding or hybridization and being released into an area in which it does not naturally occur ^{29,31} , and includes any part, gametes or propagule of such species that might survive and subsequently reproduce.
Native Alien	Species native to some areas of a country or territory but introduced by humans into places outside of their natural range of distribution in that country, where they become established and disperse.
Cryptogenic Uncertain	Species of unknown biogeographic history that cannot be ascribed to being native or alien, or species recognised as clearly alien although their specific geographic origin is unknown ⁵² .
Introduced	See Alien
Invasive	A taxon whose introduction and/or spread threatens biological diversity (Convention on Biological Diversity; http://www.cbd.int/decision/cop/?id=7197). In GRIIS, a species is attributed the status of invasive alien species when, jointly, its establishmentMeans is 'Alien' and in addition the isInvasive field is 'Invasive'.
Host	A host plant or host animal in the case of, for example, parasites or plant diseases.
Checklist	A regional, national or thematic taxonomic enumeration.
Naturalised	Synonymous with established. Those alien species that sustain self-replacing populations ⁵² .
Origin	The area in which a species arose and/or where it first arrived by natural means (through range expansion), without human intervention (modified from ⁵²).

Table 1. Glossary of general terms and their ecological meaning used in the Global Register of Introduced and Invasive Species (updated and modified from¹³).

.....

biodiversity and ecosystems (i.e. invasive alien species, Table 1). In addition, no process exists for ensuring that policy-relevant information on the essential features of biological invasion (i.e. species identity, distribution and impact) is up to date and accessible, although numerous support tools are available¹¹. Recent efforts of the GEO Biodiversity Observation Network (GEO BON) have highlighted the potential of Essential Biodiversity Variables (EBVs) for Species Populations to provide a foundation for the assessment and monitoring of the redistribution of species, including those considered invasive¹². To progress work in this direction, a collaborative partnership process has been designed to support invasive alien species data updates¹³, and to support their EBV-based integration with other data sources to deliver indicators and other policy-relevant information¹⁴.

The purpose of GRIIS is to provide a range of products, including annotated checklists and checklist-based aggregations of information on introduced (naturalised) and invasive alien species (here, "species" refers to a species, subspecies or lower taxon, and includes any part, gametes, seeds, eggs, or propagules of such species that might survive and subsequently reproduce¹⁵) (Table 1, Fig. 1). GRIIS, and the methods used to compile it, were introduced in 2018 using 20 exemplar country checklists¹³. The GRIIS Country Compendium presented here adds new value, inclusive of data of all countries that are Party to the Convention on Biological Diversity¹⁶ and the contiguous United States of America. The collation and publication of the Compendium presents a development advance over individual country checklists, including new data fields that enable cross-country and -taxon comparisons. It represents a significant advance from the estimated 52% of countries in 2010 with any form of listing of invasive alien species (not harmonised, necessarily accessible or taxonomically representative)¹⁷, to the GRIIS Country Compendium that now delivers comparable information across multiple taxa and for all countries. The Compendium is in a form that is findable, accessible, as interoperable as has been appropriate to achieve thus far, and reusable (FAIR¹⁸).

Here we publish and provide an overview of the GRIIS Country Compendium that provides a single, integrated dataset for research, assessment, monitoring and reporting at a global scale, including for example regional single and multi-species and taxon assessments and comparisons. It provides a key reference and baseline for future monitoring of the distribution and invasion status of the species⁴ involved, and for tracking progress toward global or local targets (Fig. 1).

Methods

GRIIS and the Country Compendium. The Global Register of Introduced and Invasive Species (GRIIS) arose following recognition of the need for a product of this nature in discussions on implementation of the Convention on Biological Diversity (CBD). In 2011, a joint work programme to strengthen information services on invasive alien species as a contribution towards Aichi Biodiversity Target 9 was developed¹⁹. The Global Invasive Alien Species Information Partnership (GIASI Partnership) was then established to assist Parties to the CBD, and others, to implement Article 8(h) and Target 9 of the Aichi Biodiversity Targets. The Conference of Parties (COP-11) welcomed the development of the GIASI Partnership and requested the Executive Secretary to facilitate its implementation (paragraph 22 of decision XI/28). In 2013, the development of GRIIS was identified as a key priority to be led by the IUCN ISSG and Partners built on a prototype initiated almost a decade earlier (Item 4, Report of the Global Invasive Alien Species Information Partnership, Steering Committee, 1st meeting Montreal, 15 October 2013)²⁰.

GRIIS is a database of discrete checklists of alien species that are present in specified geographic units (including not only countries, but also as yet unpublished checklists of islands, offshore territories, and protected areas) (Fig. 1). The GRIIS Country Compendium is a collation and key product that derives and is updatable from the working GRIIS Research Database that underpins this and other GRIIS products (Fig. 1). Individual checklists are published to GBIF through an installation of the Integrated Publishing Toolkit²¹ (IPT) and hosted by the GBIF Secretariat. Exceptions include the Belgium (hosted by the Research Institute for Nature and Forest)

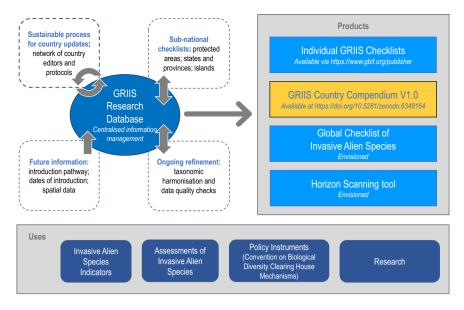


Fig. 1 The GRIIS Country Compendium V1.0 (orange text box, right) shown as one of the key products of the Global Register of Introduced and Invasive Species (GRIIS) Research Database (centre left). Other data products are identified, including individual Checklists (including GRIIS country checklists¹³) available via GBIF.org, and the envisioned Global Checklist of Invasive Alien Species and Horizon Scanning tool. Grey arrows denote the envisaged interactive updates and information flows: Country updates are envisioned to occur over time, with the GRIIS Research Database supporting taxonomic harmonisation and data quality checks from information gathered through a global network of Country Editors. Each data product is then updated regularly as versioned snapshots of GRIIS. Uses of GRIIS (below) include use in global policy assessment and reporting and for research, such as by GEO BON, IPBES and the Convention on Biological Diversity Clearing House Mechanisms.

and U.S.A checklists (hosted by the United States Geological Survey). Data are published as Darwin Core (dwc namespace) Archive files and the terms and structure follow that standard exchange format²².

The GRIIS Country Compendium is an aggregation of 196 GRIIS country checklists of which 82% have been verified by Country Editors (see¹³), along with revised and additional fields that enable global level analysis and country and taxon comparisons (Tables 2, 3). Checklists for the 196 countries were combined into a single file (Table 3). A field was added to indicate which country the checklist belonged to, and the ISO 3116-1 Alpha-2 and Alpha-3 country codes are included to facilitate dataset integration (see 'Usage notes') (Table 2). A field was also added to indicate the verification status of each checklist (Table 2). The ID field was renamed (originally 'taxonID' and now 'recordID'), as the data now represent a country-level occurrence dataset containing multiple records per species, rather than checklist-type data that contains one record per species. In total, the data now include 18 fields as described in Table 2, encompassing taxonomic, location, habitat, occurrence, introduced and invasive alien status (see also Table 1). This publication represents a versioned, citable snapshot of the Compendium (Fig. 1) that is ready for analysis and integration with other data sources (e.g. workflow²³ and 'Example applications of the Compendium' outlined further below).

Population of data fields in GRIIS. The methods by which GRIIS is populated were described in 2018¹³ and are summarised in brief here. A systematic decision-making process is used for each geographic unit by species record to designate non-native origin and evidence of impact (see Fig. 2 in Pagad *et al.*¹³). Comprehensive searches are undertaken for each country. Records are included from the earliest documented to the most recent accessed record prior to the date of the latest published checklist version. Information sources include peer-reviewed scientific publications, national checklists and databases, reports containing results of surveys of alien and invasive alien species, general reports (including unpublished government reports), and datasets held by researchers and practitioners¹³. A log of the changes to each checklist is available on the GBIF IPT²⁴, with the changes to the Belgium checklist available at the INBO IPT²⁵. The most up to date version of each checklist is thus available via GBIF,org, as is a list of all GRIIS checklists at GBIF.org²⁴.

Introduced species of all taxonomic groups are considered for inclusion in GRIIS. Habitats include terrestrial, freshwater, brackish, marine and also host (i.e. for species that are not free-living) (Table 2, Pagad *et al.*¹³). The habitat information in GRIIS (Table 2) is sourced from taxon and region-specific databases such as WoRMS (World Register of Marine Species), FishBase, Pacific Island Ecosystems at Risk, and the USDA Plants Database. Typically, GRIIS records are at the species level, but in some cases, other ranks are more appropriate including infraspecies (including forms, varieties and subspecies). A separate field is provided for hybrids (Table 2). Where species are present and both native to parts of a country and alien in other parts of the country, their introduction status (dwc:establishmentMeans) is included as Native|Alien (Tables 1, 2)²⁶. If there is limited knowledge about the Origin of the species, its introduction status (dwc:establishmentMeans) is included as Cryptogenic|Uncertain (Tables 1, 2).

Field	Description	Terms in field
recordID [taxonID]	GRIIS record identifier.	
acceptedNameUsage*	The accepted name of the taxon, primarily according to GBIF and in some cases adjusted by GRIIS editors.	
scientificName*	The name of the taxon as recorded during the data collection process, for example, the name by the country in question or in the original source material.	
species	The accepted name of the taxon, given as a binomial name excluding subspecies and authorship information. The suffix "sp." is appended for genus-level records.	
kingdom*		
phylum*	D] GRIIS record identifier. age* The accepted name of the taxon, primarily according to GBIF and in some cases adjusted by GRIIS editors. The name of the taxon as recorded during the data collection process, for example name by the country in question or in the original source material. The accepted name of the taxon, given as a binomial name excluding subspecies authorship information. The suffix "sp." is appended for genus-level records. Higher level taxonomy, primarily according to GBIF and in some cases adjusted GRIIS editors. Where not present or not relevant, "NOT ASSIGNED" is used. The rank of the taxon. Whether the taxon is considered a hybrid. The name of the country as used by the United Nations. Note that country-level checklists only cover the mainland of a country. The alpha-2 code of the country according to the ISO 3166 standard. ha3 The alpha-3 code of the country according to the ISO 3166 standard. The dominant environment or environments occupied by a taxon. Multiple term delimited by a pipe character (]). * Presence or inferred absence of the taxon in the country. A species is designated as 'Invasive' in a country using the systematic decision pr	
class*		
order*		
family*		
taxonRank*	The rank of the taxon.	genus; species; subspecies; variety; form
isHybrid**	Whether the taxon is considered a hybrid.	true; false
country*	The name of the country as used by the United Nations. Note that country-level GRIIS checklists only cover the mainland of a country.	
countryCode*	The alpha-2 code of the country according to the ISO 3166 standard.	
countryCode_alpha3	The alpha-3 code of the country according to the ISO 3166 standard.	
habitat*	bitst* The dominant environment or environments occupied by a taxon. Multiple terms are	
occurrenceStatus*	Presence or inferred absence of the taxon in the country.	present
establishmentMeans*	Introduced status of the taxon in the country.	Alien; Native Alien; Cryptogenic Uncertain
isInvasive**	A species is designated as 'Invasive' in a country using the systematic decision process outlined in Fig. 2 of Pagad <i>et al.</i> ¹³ .	Invasive; null

Table 2. Fields and field terms in the GRIIS Country Compendium. An asterisk (*) denotes a field using a Darwin Core term²², while two asterisks indicate a term from the GBIF Species Profile extension⁴⁴. The mapping of terms from the GRIIS Country Compendium to GRIIS Checklist Darwin Core Archive (available via GBIF) is shown in square brackets in the Field ('taxonomicStatus' has no equivalent in GRIIS).

.....

Two types of evidence are considered to assign a species by country record as invasive (Table 1, see also Pagad *et al.*¹³): (i) when any authoritative source (e.g. from the primary literature or unpublished reports from country/species experts), describe an environmental impact, and/or (ii) when any source determines the species to be widespread, spreading rapidly or present in high abundance (based on the assumption that cover, abundance, high rates of population growth or spread are positively correlated with impact)^{27,28}. Each record is assigned either invasive or null in the isInvasive field to reflect the presence of evidence of impact, or absence of evidence of impact (note, not 'evidence of absence of impact'), for that species by country record (Table 2). In the future this information may be supplemented with impact scores^{29–31}. Finally, a draft checklist is sent to Country Editors for validation and revision (see Technical Validation).

Taxonomic harmonization and normalization. The use of different synonyms across countries to refer to the same taxonomic concept is frequent³². The species in each Country Checklist were thus harmonised against the GBIF Backbone Taxonomy³³. The names in each checklist were matched using a custom script that integrates with the GBIF API³⁴, and the accepted name, taxon rank, status and higher taxonomy (Table 2) were obtained at this stage. Spelling and other errors in assigning species authorship were corrected where appropriate.

To validate the taxonomic harmonisation, every name variant present in the GRIIS Country Compendium was checked against the GBIF Backbone Taxonomy using the API³³. A unique list of names (i.e. acceptedName Usage) was thus produced and the source name retained as 'scientificName' (that can differ across countries) (Table 2). Over 95% of names across all kingdoms matched exactly at 98% or greater confidence (Table 4). All names that were below 98% confidence or had a match type other than 'Exact' were checked and modified if appropriate to do so. Of the non-matches (n = 253, those with a match type of 'None'), most were formulaic hybrid names of plants and animals (~62%), which are not officially supported by GBIF³⁵. The remaining non-matches were names of mostly plants (17%), but also animals (8%), viruses (8%) and chromists (3%).

Data summary. There are currently ~23 700 species represented by 101 000 taxon-country combination records, across 196 countries in the GRIIS Country Compendium. All raw numbers are provided to the nearest order of magnitude to reflect the taxonomic uncertainty and dynamic nature of GRIIS (see 'Known data gaps and uncertainties'). The vast majority of records are at the species level (97.6%), with the remaining present as subspecies (1.7%), varieties (0.6%), genera (0.1%) and forms (<0.1%). In addition, approximately 0.5% of records are either named or hybrid formulae. For the purpose of providing an overview of the content of the Compendium, we counted species using the accepted species name in the 'species' field (for this purpose not differentiating by taxonRank) (Table 2).

Afghanistan	Cook Islands	India	Mozambique*	Sierra Leone
Albania	Costa Rica	Indonesia	Myanmar	Singapore
Algeria	Côte d'Ivoire	Iran	Namibia	Slovakia*
Andorra	Croatia	Iraq	Nauru	Slovenia
Angola	Cuba	Ireland	Nepal	Solomon Islands
Antigua and Barbuda	Cyprus	Israel	Netherlands	Somalia*
Argentina	Czech Republic	Italy	New Zealand	South Africa
Armenia	Democratic People's Republic of Korea*	Jamaica	Nicaragua*	South Sudan*
Australia	Democratic Republic of the Congo	Japan	Niger	Spain
Austria	Denmark	Jordan	Nigeria	Sri Lanka
Azerbaijan*	Djibouti	Kazakhstan*	Niue	State of Palestine*
Bahamas*	Dominica	Kenya	North Macedonia	Sudan*
Bahrain*	Dominican Republic*	Kiribati	Norway	Suriname
Bangladesh	Ecuador	Kuwait*	Oman	Sweden
Barbados	Egypt	Kyrgyzstan	Pakistan	Switzerland
Belarus	El Salvador*	Lao People's Democratic Republic*	Palau	Syrian Arab Republic
Belgium	Equatorial Guinea*	Latvia	Panama	Tajikistan*
Belize*	Eritrea	Lebanon	Papua New Guinea	Tanzania
Benin	Estonia	Lesotho	Paraguay*	Thailand
Bhutan	Eswatini	Liberia	Peru*	Timor-Leste
Bolivia*	Ethiopia	Libya	Philippines	Тодо
Bosnia and Herzegovina	Fiji*	Liechtenstein	Poland	Tonga
Botswana	Finland	Lithuania	Portugal	Trinidad and Tobago*
Brazil	France	Luxembourg	Qatar	Tunisia
Brunei Darussalam	Gabon	Madagascar	Republic of Korea*	Turkey
Bulgaria	Gambia (the)	Malawi	Republic of Moldova	Turkmenistan
Burkina Faso	Georgia	Malaysia*	Romania	Tuvalu
Burundi	Germany	Maldives	Russian Federation	Uganda
Cabo Verde	Ghana	Mali	Rwanda	Ukraine
Cambodia	Greece	Malta	Saint Kitts and Nevis	United Arab Emirates
Cameroon	Grenada*	Marshall Islands	Saint Lucia	United Kingdom
Canada*	Guatemala*	Mauritania	Saint Vincent and the Grenadines	United States of America
Central African Republic*	Guinea	Mauritius	Samoa	Uruguay
Chad	Guinea-Bissau	Mexico	San Marino*	Uzbekistan
Chile	Guyana	Micronesia (Federated States of)	Sao Tome and Principe	Vanuatu
China	Haiti*	Monaco*	Saudi Arabia	Venezuela
Colombia	Honduras*	Mongolia	Senegal	Vietnam
Comoros	Hungary	Montenegro	Serbia	Yemen
	0 /			
Congo*	Iceland*	Morocco	Seychelles	Zambia

Table 3. Countries in the GRIIS Country Compendium and their review status. Countries listed with an asterisk (*) have not (yet) been validated by country experts.

.....

Most country checklists include between 100–1000 species; 36 checklists have <100 species and 23 checklists with >1000 species (minimum = 5; maximum values = 5649). On average the number of species per country is 516 (721 s.d.), with the fewest records for San Marino, South Sudan and Monaco (<12) and most for the U.S.A, France and Australia (>2900). The taxonomic and habitat coverage in the Compendium is broad, with 55 phyla, 149 classes, 630 orders and 2305 families represented across terrestrial, marine, freshwater and brackish habitats (Fig. 2). Those currently represented include Animalia, Bacteria, Chromista, Fungi, Plantae, Protista (Protozoa), and Viruses. Over 98% of records have establishmentMeans as simply alien, whereas 1% of records are Cryptogenic Uncertain and 1% Native Alien (Tables 1, 3).

As expected for invasive alien species, the Compendium is dominated by plant and invertebrate species and records (Fig. 2a,c). Overall, 16% (n = 16 221) of all records are associated with impact (isInvasive, Table 2), and 22% of species (n = 5199) are associated with evidence of impact in at least one country. Terrestrial habitats have most species and records associated with evidence of impact, followed by freshwater and marine species and records (Fig. 2b,d). Approximately 15% of plant (n = 11,436) and 16% of invertebrate (n = 2300) species by country records are associated with evidence of impact, whereas mammal (42%, n = 644) and amphibian (34%, n = 84) records have higher percentages of evidence of impact at the country level. Over half of the species in the Compendium are recorded from only a single country, with 10.5% present in more than 10 countries (Fig. 3a). As expected, the numbers of 'isInvasive' records per species are lower than the total number of records

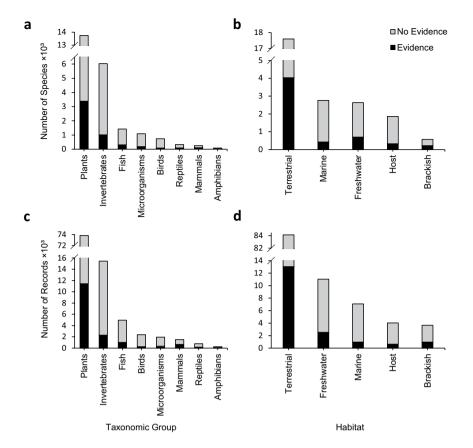


Fig. 2 Summary of data in the GRIIS Country Compendium. Number of invasive alien species by major taxonomic group (**a**) and habitat (**b**). Number of records per major taxonomic groups (**c**) and habitat (**d**). The number of species and records associated with invasion impact (i.e. isInvasive) are shown in black. Note different y-axis scales in each case.

per species, although species with many country occurrence records do tend to have many 'isInvasive' status annotations (Fig. 3b).

Example applications of the Compendium. The GRIIS Country Compendium enables the first multitaxon assessment of the most widely distributed subset of introduced species that harm biodiversity and ecosystems. These 'worst' invasive alien species (in terms of realised impact across most countries), include wild sage, black rat, common carp, red-eared slider turtle, American bullfrog, common myna, sea walnut and giant African snail (Table 5). To demonstrate key envisaged uses of the Compendium, it has been incorporated in Map of Life enabling: (1) multitaxon mapping of richness patterns in invasive alien species (e.g. Fig. 4), and (2) the combination, at the species level, of alien information along with point observations, expert defined ranges and other types of data describing species distributions worldwide (Fig. 5). This facilitates model-based integration of the Compendium data with environmental data to assess changes and trends in species distributions. The Compendium also enables the consideration of gaps and inferred absences of species at the country scale, useful for the purpose of surveillance, updating country checklists, informing risk assessments and for research on the drivers of invasive alien species spread and establishment^{23,36}. For example, occurrence records for the red eared slider turtle in East Africa, the Middle East and Australia (Fig. 5) suggest that GRIIS country checklists for the countries concerned may need to be updated, triggering an update to the Compendium. A growing number of publications now cite use of multiple GRIIS checklists, accessed through GBIF, by use of Digital Object Identifiers³⁷. The Compendium will now streamline and facilitate such multi-checklist applications.

The Compendium will further facilitate international research avoiding the need for repeated multi-country data integration by individual researchers. In support of surveillance and information currency, it provides a mechanism for generating automated alerts of risks of new incursions by analysing presence in neighbouring countries, especially through development of further workflows reporting new occurrence data published through GBIF. The Compendium may be used in decision support, contributing to invasion pathway and impact analyses and horizon-scanning exercises, as well as presence-absence inference in risk analysis³⁶. In addition to the GRIIS country checklists available to national governments through the CBD Clearing House Mechanism (CHM) and national CHMs, the GRIIS Country Compendium provides a foundation for long-term reporting on progress towards meeting invasive alien species-relevant goals and targets under the Convention on Biological Diversity, the Sustainable Development Goals and regional or thematic goals and targets. For example, the habitat data included in the Compendium could be disaggregated and used by relevant conventions, such

Match type	Animalia	Bacteria	Chromista	Fungi	Plantae	Total
Exact – 98% or greater confidence	31.32	0.13	1.69	1.89	59.93	95.00
Exact - below 98% confidence	0.34	0.00	0.03	0.02	1.85	2.23
Fuzzy – partial match	0.17	0.00	0.00	0.01	0.20	0.38
Higher rank – name matched to a taxon at a level higher than species	0.48	0.01	0.16	0.00	0.96	1.61
None – no match	NA	NA	NA	NA	NA	0.78

Table 4. Taxonomic matching results (percentages) by Kingdom using the GBIF Backbone Taxonomy³³. Results are shown as a percentage of the total number of unique names in the GRIIS Country Compendium (such that the table total sums to 100% of all unique names in GRIIS), including names from both scientificName and acceptedNameUsage fields. Results are split by the Kingdom of the matched species. Protozoa excluded (0.03% of names matched exactly at 98% or greater confidence).

as The Ramsar Convention on Wetlands and the Convention on Migratory Species. The Country Compendium data were also used in the development of the Global Biodiversity Outlook GBO5 and are being used in the IPBES Invasive Alien Species Assessment currently underway.

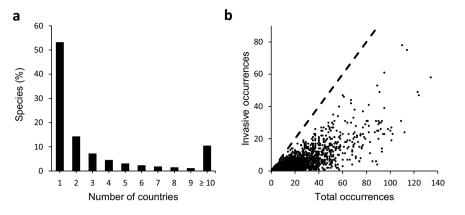
The Compendium provides the baseline used in the development of the invasive alien species headline indicator that measures trends in introduction events. It provides the key information source for Essential Biodiversity Variable-based indicators of invasion, including rate of spread, impact and status information^{6,14}. This includes an indicator for reporting against the draft post-2020 Global Biodiversity Framework (CBD/WG2020/3/3) Target 5 and associated Headline Indicator – Rate of Invasive Alien Species Spread (CBD/WG2020/3/3/ADD1), enabling the calculation of baseline values at different scales, including the country level. Aggregated data from GRIIS, now published as the GRIIS Country Compendium, have thus already supported multiple research and key policy activities.

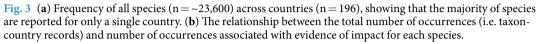
Known data gaps and uncertainties. One of the principal objectives of GRIIS is to provide a geographically and taxonomically comparable source of information on invasive alien species. The intent is to collate the taxonomy and use the same approach to designating every taxon as alien, Native|Alien, Cryptogenic, invasive or not (Table 1). These factors have previously been the cause of major uncertainty in collations of information on alien species. Nonetheless, a number of known gaps and uncertainties remain in the Compendium.

Taxonomy. Sources of taxonomic uncertainty include multiple accepted names (acceptedNameUsage) for the same species concept - including author variations, lexical variants and potentially different taxonomic interpretation from the source. For example, the bay barnacle is associated with both *Balanus improvisus* and *Amphibalanus improvisus*. There are also multiple scientificName variants for individual 'acceptedNameUsage' cases (Table 2). No attempt has been made to edit or match species authorities or reference literature defining the taxon concepts. The species-level prevalence of lexical variants, synonyms and infraspecific names used across countries in the scientificName field is 20%, i.e. ~ 4740 species with more than one scientific name used, ~1520 species with more than 2 names, 14 species with more than 10 names and a maximum of fifteen scientificName variants for a single species. Overall, 4.5% of unique species names are associated with an infraspecific name. The average percentage of such cases across species groups is ~14%, with the lowest percentage for birds (~9%) and the highest for plants (~ 27%) (microorganisms not considered).

The taxonomic information in the Compendium thus includes sources of uncertainty in common with all interspecific inventories of taxonomic information³⁸, including different usage of synonyms across countries that could result in the inclusion of the same species as multiple taxa³⁹. A shortage of editors specializing in particular taxonomic groups within countries is a recurring problem, as is the time necessary for editors to conduct and return reviews of draft checklists. Nonetheless, the most appropriate approach for harmonising taxonomy is determined by the intended use of the dataset. The Compendium provides both harmonised and un-harmonised taxonomic data in different fields to enable users to select the appropriate data for their use case. The 'acceptedNameUsage' cases provided are not necessarily the most taxonomically up to date usage, or necessarily the preferred usage of a particular country, but this field is included to enable comparisons across countries. For instance, Map of Life uses harmonized taxonomic data excluding all infraspecies level records (i.e., subspecies, hybrids, varieties) to integrate GRIIS data with other types of data describing the distribution of species (e.g., species occurrence data mediated through GBIF, or expert range maps) (Fig. 5).

Completeness. Invasive alien species checklists are inherently dynamic, and indeed the value they embody is in the changes in the inclusion and exclusion of species over time. Alien and invasive alien species databases and lists are by nature dynamic for multiple reasons, including the population and range dynamics of alien species, the time lag that often occurs between establishment and spread of alien species outside of their native ranges, and time lags between such events and the quantification and documentation of their impacts⁴⁰. Other biases include those well known for alien species, including geographic and habitat bias (such as marine invasions being generally less well known than terrestial ones⁴¹ and taxonomic gaps, language barriers to information access and collation, and inconsistent use of invasion terminology across information sources^{40,42}). In addition, potential sources of uncertainty and error include (i) misidentification of particular species in particular countries, (ii) species listed as being present that have subsequently become extinct or been eradicated, (iii) species





.....

listed as present based on in-country occurrence records but where the species has not established, and (iv) cases where particular taxonomic groups are undergoing rapid or regular taxonomic revision.

GRIIS aims to be a list, as complete as possible, of those alien species both confirmed to be present and also associated with evidence of impact in one or more countries, i.e. of 'true presences' of introduced species with evidence of impact. It is less complete as a list of true presences of alien species for which no evidence of negative impacts on biodiversity and ecosystems exists. In other words its focus is on the subset of alien species most likely to be a policy and management priority⁷. GRIIS should be regarded and appreciated as an evidence-based information repository designed for the purpose of improving and monitoring change in alien and invasive status and properties. Acknowledging the uncertainties and the dynamic properties of these data (in some cases inherent and in other cases by design), by providing a transparent, traceable process of data collation, the GRIIS Compendium provides a platform for delivering, refining and updating information on invasive alien species needed for global reporting, a baseline for ongoing updates, and a platform for sustainable delivery of this information (Fig. 1).

Data Records

The static, versioned GRIIS Country Compendium (V1.0) is available via Zenodo as a ZIP archive, containing a UTF-8 Comma Separated Values file⁴³. At the same time, dynamic individual country checklists are available, as outlined¹³, through GRIIS.org. Each row in the Compendium represents the presence of a taxon in a country. Where possible, we present the original name usages in 'scientificName' (the name used by the original source or by the country itself), to allow users to harmonise the names according to their need (Table 2). We also provide 'acceptedNameUsage', which is the accepted name recorded during the data aggregation process (Table 2). Finally, we provide 'species', which is the accepted binomial name (ie. excluding infraspecies epithet) which is useful for comparing species across countries where differentiating infraspecies is not desired (Table 2). While field names are consistent with Darwin Core terms^{22,26} and appropriate extensions⁴⁴ as far as practicably possible, the data also include additional non-standard terms for accuracy, clarity, and ease-of-use (Table 2). GRIIS taxon-country records are publicly available for visualisation in Map of Life species page under the 'Detailed Map' tab (e.g.⁴⁵, Fig. 5) for any given species included in the Compendium for major taxonomic groups. Aggregated records by species and country are also available for visualization on the Map of Life patterns page⁴⁶.

Technical Validation

The validation of species present in a country and evidence of their impact in that country followed the same process outlined in Pagad *et al.*¹³. Validation involves the harmonization of taxonomy, assigning the habitat for each species, checking that the interpretation of the taxonomic status of the species, its introduction status, occurrence status and evidence of impact (Tables 1 and 2) are correctly recorded. In total, 82% of checklists in the GRIIS Country Compendium were reviewed prior to publication (review has not yet proved possible for the remaining 18% of countries) (Table 3). Country Editors reviewed the accuracy and completeness of records based on their specific expertise (Table 3), and the information and knowledge available to them (see¹³ for the details of this process). These Country Editors are authors of the published country checklists.

Usage Notes

End-user harmonisation. If the end-user intends to harmonise the names provided in GRIIS, using the 'scientificName' field is recommended. The names provided in the 'species' and 'acceptedNameUsage' fields have already undergone some harmonisation to the GBIF Backbone Taxonomy.

Mapping GRIIS and geographic boundaries. If the end-user intends to map the data, or use the ISO 3166 country codes to map to other data sources, they should be aware that the country-level GRIIS Checklists provided here generally pertain to the mainland of the country only, with some exceptions, e.g., the United States

Group - Species (Common name)	Io	То	Group - Species (Common name)	Io	То
Plants			Mammals		
Lantana camara (Wild sage)	78	110	Rattus rattus (Black rat)	61	95
Eichhornia crassipes (Water hyacinth)	75	114	Mus musculus (House mouse)	53	89
Leucaena leucocephala (White popinac)	58	134	Rattus norvegicus (Norway rat)	49	91
Chromolaena odorata (Bitter bush)	47	60	Felis catus (Domestic cat)	40	57
Ricinus communis (Castor bean)	47	124	Sus scrofa (Pig)	34	56
Fish			Reptiles		
Cyprinus carpio (Common carp)	49	123	Trachemys scripta (Red-eared slider turtle)	31	81
Gambusia holbrooki (Eastern mosquitofish)	42	67	Hemidactylus frenatus (Common house gecko)	13	32
Dreochromis niloticus (Nile tilapia)	30	92	Hemidactylus mabouia (Tropical house gecko)	8	26
Dreochromis mossambicus (Mozambique tilapia)	25	89	Iguana iguana (Common green iguana)	5	18
Oncorhynchus mykiss (Rainbow trout)	25	100	<i>Chelydra serpentina</i> (Common snapping turtle)	4	12
Amphibians			Birds		
Lithobates catesbeianus (American bullfrog)	25	42	Acridotheres tristis (Common myna)	22	46
Rhinella marina (Marine toad)	14	30	Columba livia (Rock pigeon)	20	90
Kenopus laevis (African clawed frog)	10	16	Corvus splendens (House crow)	17	34
Friturus carnifex (Italian crested newt)	4	6	Passer domesticus (House sparrow)	14	55
Eleutherodactylus johnstonei (Johnstone's robber frog)	3	12	Psittacula krameri (Rose-ringed parakeet)	13	50
Marine invertebrates			Terrestrial invertebrates		
Mnemiopsis leidyi (Sea walnut)	18	29	Lissachatina fulica (Giant African snail)	31	53
Magallana gigas (Pacific oyster)	15	52	Tapinoma melanocephalum (Ghost ant)	28	71
Ficopomatus enigmaticus (Australian tubeworm)	15	31	Pheidole megacephala (Big-headed ant)	27	52
Acanthaster planci (Crown-of-thorns starfish)	14	18	Aedes albopictus (Asian tiger mosquito)	24	70
Eriocheir sinensis (Chinese mitten crab)	14	26	Solenopsis geminata (Tropical fire ant)	19	35
Freshwater invertebrates			Microorganisms (including macroalga)		
Corbicula fluminea (Asian clam)	23	37	Vibrio cholerae (Asiatic cholera)	17	22
Dreissena polymorpha (Eurasian zebra mussel)	21	35	Aphanomyces astaci (Crayfish plague)	13	16
Procambarus clarkii (Red swamp crayfish)	d swamp crayfish) 19 40 <i>Batrachochytrium dendrobatidis</i> (Amphibian chytrid fungus)			10	25
	+	1	1	1	1
Pacifastacus leniusculus (Signal crayfish)	19	27	Undaria pinnatifida (Asian kelp)	10	17

Table 5. Top five species per taxonomic group by number of country by species records (occurrences) flagged as invasive in the GRIIS Country Compendium. Invertebrates split by 'habitat' field; with parasitic (host) and brackish invertebrates omitted. Invertebrates in multiple environments were assigned marine, terrestrial, or freshwater in that order. Common name sourced from⁵³. Io = Invasive occurrences; To = Total occurrences.

that includes the contiguous 48 states (excluding Hawaii and Alaska). Spatial data on geopolitical boundaries is increasingly available to support mapping of GRIIS data at sub-country level, differentiating mainland and offshore territories⁴⁷, and this will in future support the creation of checklists for islands and offshore territories.

Mapping the Country Compendium to GBIF Darwin Core Archives. The GRIIS Country Compendium includes four fields not present in Darwin Core Archives of GRIIS Checklists (Table 2). The 'tax-onID' field was renamed 'recordID' to clarify that it is a unique identifier for the GRIIS record, rather than an identifier for the taxonomic concept. The 'countryCode_alpha3' field was added to further enable dataset integration. The 'species' field was added to enable data analysis, while the 'isHybrid' field was added to provide additional context to the record.

Maintenance, updates and expansion. GRIIS is being continually improved and updated, triggered by updates from Country Editors (see Technical Validation), new scientific literature, feedback from users, and/or analysis of occurrence data published through GBIF.org as a source of evidence that an alien species has not been currently included (Fig. 1). Any updates follow a process of validation and verification. It is envisioned that future updates will be released, with additional species and corrections (Fig. 1).

Ongoing, versioned updates to the GRIIS Country Compendium V1.0 can occur as a result of (i) improved knowledge of alien species and their impacts in countries, and (ii) the dynamics of invasive alien species distributions as a consequence of ongoing range expansions, as well as reductions as a consequence of control efforts. Subject to the availability of funding, engagement with Country Editors and incremental updates are planned on an on-going basis (e.g., data available as a result of new research, surveys, publications, changes in the status of species, new incursions, successful and proved eradications, and occurrence data published from multiple sources through GBIF). Scheduled major updates are planned in such a way that a review and major

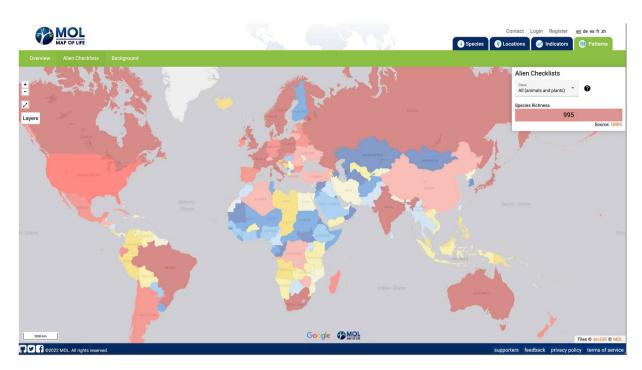


Fig. 4 Use of GRIIS Country Compendium data to map the richness of invasive alien species. Here shown for vertebrate and plant species across countries (n = 196) and taxonomic groups (~5600 species). The aggregated data here include all records from amphibians, reptiles, birds, mammals and plants that were identified at the species level and exclude infraspecies. Countries or regions in grey not represented in GRIIS. Map compiled in and visible at Map of Life⁴⁵.

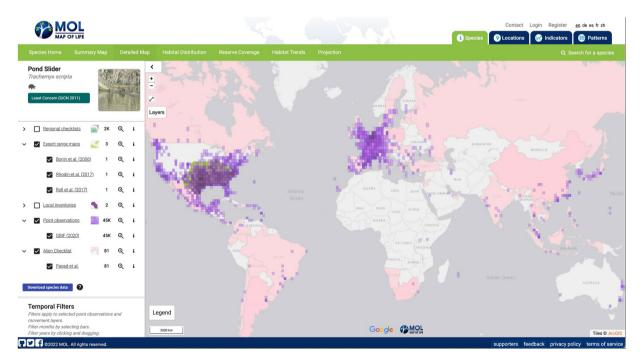


Fig. 5 Example of a species page illustrating the complementary information value of GRIIS data, species occurrence records (mediated through GBIF) and native range information (in green). The example here is of the invasive alien Red eared slider turtle (*Trachemys scripta*, n = 65), which, based on the Compendium data, has the most widely distributed evidence of impact outside of its native geographic range of any amphibian species (Table 5). GRIIS taxon-country records (in pink) are overlaid with individual occurrence records (purple) and include expert native range information (green). Map compiled in and visible at Map of Life⁴⁶.

update of every GRIIS country checklist is completed once every two years, with automated integration into the Compendium (Fig. 1).

The intention is to continue to add key data fields to the published Compendium as they are completed or verified. Envisaged GRIIS developments to follow include: publication of known dates of introduction or first report for species; coded source information for each record; checklists for all European Overseas territories; known pathways of country by species records; impact mechanisms for species; mechanisms of impact aligned with EICAT²⁹⁻³¹; other geographic units encompassed by GRIIS (islands, offshore territories, and protected areas); spatial data designating the relevant boundaries (for example combining national and sub-national information from the Database of Global Administrative Areas (gadm.org) with coastline and island information from remote-sensed, high-resolution global shoreline vector (GSV-USGS⁴⁷).

Following a process of taxonomic harmonisation, a Global Checklist of Invasive Alien Species could be published as a further product of GRIIS, flagging individual alien species known to be invasive anywhere in the world (Fig. 1). This is a key step to enabling the integration of GRIIS data with other invasion-relevant data compilations, including genetic data, because such integration will occur via the acceptedNameUsage and ScientificName fields (Table 2). Work by all invasive alien species data providers to use Darwin Core terms and definitions for taxonomic information will greatly facilitate future integration across data types pertinent to biological invasion.

GRIIS Citation guidelines. A number of data citation options are available to cover reference to GRIIS work and data: (i) To refer to the Compendium and latest progress by GRIIS, cite this paper; (ii) to cite the GRIIS .org portal, cite¹³; (iii) to cite national or subnational datasets as available through GBIF.org, refer to the Citation sections at the bottom of each checklist dataset page, e.g. for Australia cite⁴⁸, and see GBIF citation guidelines⁴⁹; (iv) to cite GRIIS based data products from Map of Life, cite⁵⁰; (v) to cite GRIIS checklists as national reference points for the Convention of Biological Diversity, cite¹³. It is also possible to query combinations of individual records and cite the resulting data downloads, access data via GBIF API³⁴, or cite the DOI for derived datasets⁵¹.

Ongoing support for the development and maintenance of GRIIS. The daily maintenance and management of GRIIS is based on a low-cost model and currently includes a team of two, with expert input from key ISSG members. The IUCN ISSG researcher and practitioner networks that have been built over two decades are key supporters and contributors. The initial development of the country checklists as well as their integration with the GBIF data infrastructure have been supported through time-limited grants provided by, among others, the CBD and GBIF. However, the current model based on project funding is proving to be an impediment to provision of data and information on real time to support informed global and national decision making. Maintenance and regular updating of GRIIS, keeping abreast of evolving data standards, with sufficient funding and human resources, are clearly essential if its utility as an information source is to be continued into the long term. The GRIIS team is working with relevant partners to solicit support from governments and institutions to enable this critical work to continue in a sustainable way.

Code availability

No custom computer code or algorithms were used to generate or process the data presented in this manuscript.

Received: 25 April 2022; Accepted: 23 June 2022; Published online: 09 July 2022

References

- IUCN. The Honolulu Challenge on Invasive Alien Species https://www.iucn.org/theme/species/our-work/invasive-species/honoluluchallenge-invasive-alien-species (2016).
- 2. Stoett, P., Roy, H. E. & Pauchard, A. Invasive alien species and planetary and global health policy. *Lancet Planetary Health* 3, e400-e401 (2019).
- IPBES. Intergovernmental Science-Policy Platform on Biodiversity and Ecosystem Services. Information on scoping for a thematic assessment of invasive alien species and their control (deliverable 3 (b) (ii)) https://ipbes.net/sites/default/files/ipbes-6-inf-10_ en.pdf (2018).
- CBD. Convention on Biological Diversity. Preparations for the Post-2020 Biodiversity Framework https://www.cbd.int/conferences/ post2020.) (2020).
- 5. UN_SDG. United Nations Sustainable Development Goals. Goal 15 Targets and Indicators https://sdgs.un.org/goals/goal15 (2021).
- 6. Latombe, G. et al. A vision for global monitoring of biological invasions. Biol Conserv 213, 295-308 (2017).
- 7. McGeoch, M. A. *et al.* Prioritizing species, pathways, and sites to achieve conservation targets for biological invasion. *Biol Invasions* **18**, 299–314 (2016).
- 8. Biancolini D. et al. DAMA: the global Distribution of Alien Mammals database. Ecology e03474 (2021).
- 9. Dyer, E. E., Redding, D. W. & Blackburn, T. M. The global avian invasions atlas, a database of alien bird distributions worldwide. *Sci Data* **4**, 170041 (2017).
- 10. van Kleunen, M. et al. The Global Naturalized Alien Flora (GloNAF) database. Ecology https://doi.org/10.1002/ecy.2542 (2018).
- Pagad, S., Genovesi, P., Carnevali, L., Scalera, R. & Clout, M. IUCN SSC Invasive Species Specialist Group: invasive alien species information management supporting practitioners, policy makers and decision takers. *Manag Biol Invasions* 6, 127 (2015).
- Jetz, W. *et al.* Essential biodiversity variables for mapping and monitoring species populations. *Nat Ecol Evol* 3, 539–551 (2019).
 Pagad, S., Genovesi, P., Carnevali, L., Schigel, D. & McGeoch, M. A. Data Descriptor: Introducing the Global Register of Introduced
- and Invasive Species. Sci Data 5, 170102 (2018).
- 14. McGeoch, M. & Jetz, W. Measure and Reduce the Harm Caused by Biological Invasions. One Earth 1, 171-174 (2019).
- CBD. Convention on Biological Diversity. Report on the Sixth Meeting of the Conference of the Parties to the Convention on Biological Diversity https://www.cbd.int/kb/record/meetingDocument/2303 (2002).
- 16. CBD. Convention on Biological Diversity. List of Parties https://www.cbd.int/parties (n.d.).
- 17. McGeoch, M. A. et al. Global indicators of biological invasion: species numbers, biodiversity impact and policy responses. Divers Distrib 16, 95–108 (2010).
- 18. Wilkinson, M. D. et al. The FAIR Guiding Principles for scientific data management and stewardship. Sci Data 3, 160018 (2016).

- CBD. Convention on Biological Diversity. Joint work program to strengthen information services on alien species as a contribution towards Aichi Biodiversity Target 9. Subsidiary Body on Scientific, Technical and Technological Advice Fifteenth Meeting https:// www.cbd.int/kb/record/meetingDocument/83089?RecordType=meetingDocument&Event=SBSTTA-15 (2011).
- CBD. Convention on Biological Diversity. Report of the Global Invasive Alien Species Information Partnership, Steering Committee, 1st meeting Montreal, 15 October. https://www.cbd.int/invasive/doc/giasip/sc-meeting-01-report-en.pdf (2013).
- 21. Robertson, T. *et al.* The GBIF integrated publishing toolkit: facilitating the efficient publishing of biodiversity data on the internet. *PloS one* **9**, e102623 (2014).
- 22. Wieczorek, J. et al. Darwin Core: an evolving community-developed biodiversity data standard. PloS one 7, e29715 (2012).
- 23. Seebens, H. et al. A workflow for standardising and integrating alien species distribution data. Neobiota 59, 39–59 (2020).
- 24. GBIF_ISSG. Global Register of Introduced and Invasive Species resources available through GBIF Integrated Publishing Toolkit https://cloud.gbif.org/griis (n.d.).
- GBIF_INBIO. Research Institute for Nature and Forest (INBO) Resources available through GBIF Integrated Publishing Toolkit https:// ipt.inbo.be/ (n.d.).
- Groom, Q. et al. Improving Darwin Core for research and management of alien species. Biodiversity Information Science and Standards 3, https://doi.org/10.3897/biss.3.38084 (2019).
- Thiele, J., Kollmann, J., Markussen, B. & Otte, A. Impact assessment revisited: improving the theoretical basis for management of invasive alien species. *Biol Invasions* 12, 2025–2035 (2010).
- Crystal-Ornelas, R. & Lockwood, J. L. The 'known unknowns' of invasive species impact measurement. *Biol Invasions* 22, 1513–1525 (2020).
- 29. Hawkins, C. L. *et al.* Framework and guidelines for implementing the proposed IUCN Environmental Impact Classification for Alien Taxa (EICAT). *Divers Distrib* **21**, 1360–1363 (2015).
- 30. Clarke, D. A. et al. Options for reducing uncertainty in impact classification for alien species. Ecosphere 12, e03461 (2021).
- 31. Kumschick, S. *et al.* Appropriate uses of EICAT protocol, data and classifications. *NeoBiota* **62**, 193–212 (2020).
- 32. Grenié, M. *et al.* Harmonizing taxon names in biodiversity data: A review of tools, databases and best practices. *Methods Ecol Evol*, https://doi.org/10.1111/2041-210X.13802. (2022).
- 33. Registry-Migration.Gbif.Org GBIF Backbone Taxonomy. GBIF Secretariat https://doi.org/10.15468/39omei (2021).
- 34. GBIF.org. API Summary https://www.gbif.org/developer/summary [2 March 2022] (2022).
- Grosjean M. Six questions answered about the GBIF Backbone Taxonomy. GBIF data blog https://data-blog.gbif.org/post/gbifbackbone-taxonomy/ (2019).
- Roigé, M., McGeoch, M. A., Hui, C. & Worner, S. P. Cluster validity and uncertainty assessment for self-organizing map pest profile analysis. *Methods Ecol Evol* 8, 349–357 (2017).
- GBIF.org. Citation metrics for data resources published by the Invasive Species Specialist Group. https://www.gbif.org/publisher/ cdef28b1-db4e-4c58-aa71-3c5238c2d0b5/metrics (2022).
- 38. Sigovini, M., Keppel, E. & Tagliapietra, D. Open Nomenclature in the biodiversity era. Methods Ecol Evol 7, 1217–1225 (2016).
- Gatto, F., Katsanevakis, S., Vandekerkhove, J., Zenetos, A. & Cardoso, A. C. Evaluation of Online Information Sources on Alien Species in Europe: The Need of Harmonization and Integration. *Environ Manage* 51, 1137–1146 (2013).
- 40. McGeoch, M. A., Spear, D., Kleynhans, E. J. & Marais, E. Uncertainty in invasive alien species listing. Ecol Appl 22, 959-971 (2012).
- Watkins, H. V., Yan, H. F., Dunic, J. C. & Côté, I. M. Research biases create overrepresented "poster children" of marine invasion ecology. *Conserv Letters* 14, e12802 (2021).
- 42. Büttemeyer, W. Popper on Definitions. J Gen Philos 36, 15-28 (2005).
- Pagad, S., Bisset, S. & McGeoch, M. Country Compendium of the Global Register of Introduced and Invasive Species. Zenodo https://doi.org/10.5281/zenodo.6348164 (2022).
- GBIF.org. Global Biodiversity Information Facility Registered Extensions https://rs.gbif.org/extensions.html#http://rs.tdwg.org/dwc/ terms/Event (2022).
- 45. Map of Life. Trachemys scripta https://mol.org/species/map/Trachemys_scripta (2022).
- 46. Map of Life. Alien country richness https://mol.org/patterns/aliens (2022).
- Sayre, R. et al. A new 30 meter resolution global shoreline vector and associated global islands database for the development of standardized ecological coastal units. J Oper Oceanogr 12, S47–S56 (2019).
- Randall, J., McDonald, J., Wong, L. J. & Pagad, S. Global Register of Introduced and Invasive Species Australia. *Invasive Species Specialist Group ISSG* https://doi.org/10.15468/3pz20c (2022).
- 49. GBIF.org. Citation guidelines https://www.gbif.org/citation-guidelines [2 March 2022] (2022).
- Jetz, W., McPherson, J. M. & Guralnick, R. P. Integrating biodiversity distribution knowledge: toward a global map of life. Trends Ecol Evol 27, 151–159 (2012).
- 51. GBIF.org. Derived dataset tool https://www.gbif.org/derived-dataset/about [2 March 2022] (2022).
- 52. Richardson DME. Fifty years of invasion ecology: The legacy of Charles Elton. Wiley-Blackwell (2011).
- 53. GISD. Global Invasive Species Dataset http://www.iucngisd.org/gisd/ (n.d.).

Acknowledgements

GRIIS was developed and managed by the IUCN SSC Invasive Species Specialist Group (ISSG), with cofunding from the European Union through the Secretariat of the Convention on Biological Diversity within the framework of the Global Invasive Alien Species Information Partnership (GIASIPartnership). We are exceptionally grateful to the over 400 number of Country Editors who contributed to verifying draft country checklists and particular taxonomic groups (Country Editor information is available and associated with GRIIS country checklists at: https://www.gbif.org/publisher/cdef28b1-db4e-4c58-aa71-3c5238c2d0b5). Major support from the Global Biodiversity Information Partnership (GBIF) enabled the completion of the global coverage and publication of GRIIS country checklists. We thank Joe Miller, Marcus Döring, Daniel Noesgaard, Tim Robertson, Andrea Hahn, and the Data Products team of GBIF for comments on the manuscript and support with the repository. MM acknowledges GEO BON support of this initiative, Australian Research Council - Discovery Project DP200101680 and ARC SRIEAS Grant SR200100005 Securing Antarctica's Environmental Future. We thank Reid Tingley, Aram Pili and Donald Hobern for their contribution to identifying types of uncertainty in the data.

Author contributions

The partnership supporting GRIIS includes its development (the IUCN SSC ISSG, GBIF and network of Country Editors), scientific support (M. McGeoch, Q. Groom) and use (CBD, GEO BON, IPBES and Map of Life). S.P. led the GRIIS Project Team, co-designed the Register, conducted data collection and entry, contacted and communicated with the Country Editors, generated the published checklists and co-wrote the manuscript. S.B.

contributed to data curation, analysis and writing of the manuscript. P.G. co-designed the Register, and as Chair of the IUCN SSC ISSG led the partnership that resulted in the development of GRIIS. Q.G., T.H., W.J. and D.S. contributed conceptually to the work and to writing the manuscript. A.R. and Y.S. contributed to the analysis and writing of the manuscript. M.A.M. provided technical advice on and staffing support for the design and population of the Register and led the analysis and writing of the manuscript.

Competing interests

The authors declare no competing interests.

Additional information

Correspondence and requests for materials should be addressed to S.P. or M.A.M.

Reprints and permissions information is available at www.nature.com/reprints.

Publisher's note Springer Nature remains neutral with regard to jurisdictional claims in published maps and institutional affiliations.

Open Access This article is licensed under a Creative Commons Attribution 4.0 International License, which permits use, sharing, adaptation, distribution and reproduction in any medium or format, as long as you give appropriate credit to the original author(s) and the source, provide a link to the Creative Commons license, and indicate if changes were made. The images or other third party material in this article are included in the article's Creative Commons license, unless indicated otherwise in a credit line to the material. If material is not included in the article's Creative Commons license and your intended use is not permitted by statutory regulation or exceeds the permitted use, you will need to obtain permission directly from the copyright holder. To view a copy of this license, visit http://creativecommons.org/licenses/by/4.0/.

© The Author(s) 2022