### SCHEDULE OF CONSERVATION MEASURES IN FORCE 2015/16 SEASON

# (As amended by the Commission at the Thirty-fourth Meeting, 19 to 30 October 2015)

This schedule lists conservation measures adopted by the Commission in accordance with Article IX of the Convention on the Conservation of Antarctic Marine Living Resources.

Each conservation measure is identified by a numeric code consisting of a leading 2-digit code designating the category to which the measure belongs, and a trailing 2-digit code uniquely identifying the measure within that category; the year in which the latest version of the measure was adopted or revised follows in brackets. Each resolution is identified by a consecutive number followed by the number (Roman numeral) of the meeting when the latest version of the resolution was adopted or revised.

All cross references to conservation measures in this publication refer to measures in force unless clearly specified otherwise.

The texts of the CCAMLR System of Inspection and the CCAMLR Scheme of International Scientific Observation are appended.

# CONTENTS

Page

Map of the Convention Area	(ix)
Categories and Codes used to Classify Conservation Measures	(x)
Scientific and Alternate Names of Species where Limits Apply in the Conservation Measures	(xi)
Summary of Conservation Measures and Resolutions in Force	(xii)
Application of Conservation Measures to Fisheries in the Convention Area	(xxi)
Directed fishing subject to seasonal limits and closures in 2015/16 (table)	(xxiv)
Directed fishing subject to seasonal limits and closures in 2015/16 (map)	(xxvi)
History of Conservation Measures and Resolutions	(xxvii)
Summary of Conservation Measures Adopted Each Year	(xxxvii)

CONSERVATION MEASURE 10-01 (2014) Marking of fishing vessels and fishing gear Annex 10-01/A	1 2
CONSERVATION MEASURE 10-02 (2015) Licensing and inspection obligations of Contracting Parties with regard to their flag vessels operating in the Convention Area Annex 10-02/A	3 6
CONSERVATION MEASURE 10-03 (2015) Port inspections of fishing vessels carrying Antarctic marine living resources Annex 10-03/A Annex 10-03/B	7 10 13
CONSERVATION MEASURE 10-04 (2015) Automated satellite-linked Vessel Monitoring Systems (VMS) Annex 10-04/A Annex 10-04/B Annex 10-04/C	18 23 25 28

CONSERVATION MEASURE 10-05 (2015)	
Catch Documentation Scheme for Dissostichus spp	29
Annex 10-05/A	34
Attachment 1: Dissostichus Catch Document (from 1 March 2016)	38
Dissostichus Export Document (from 1 March 2016)	39
Dissostichus Re-export Document (from 1 March 2016)	40
Annex 10-05/B	41
Annex 10-05/C	42
CONCERNATION MEASURE 10.0C (2000)	
CONSERVATION MEASURE 10-06 (2008)	
Scheme to promote compliance by Contracting Party vessels	
with CCAMLR conservation measures	44
CONSERVATION MEASURE 10-07 (2009)	
Scheme to promote compliance by non-Contracting Party vessels	
with CCAMLR conservation measures	51
	01
CONSERVATION MEASURE 10-08 (2009)	
Scheme to promote compliance by Contracting Party nationals	
with CCAMLR conservation measures	59
CONSERVATION MEASURE 10-09 (2011)	
Notification system for transhipments within the Convention Area	61
Annex 10-09/A	62
CONSERVATION MEASURE 10 10 (2015)	
CONSERVATION MEASURE 10-10 (2015) CCAMLR Compliance Evaluation Procedure	62
Annex 10-10/A	66
Annex 10-10/A	69
7 milex 10-10/D	09
CONSERVATION MEASURE 21-01 (2010)	
Notification that Members are considering initiating a new fishery	71
Annex 21-01/A	73
CONSERVATION MEASURE 21-02 (2015)	
Exploratory fisheries	74
CONSERVATION MEASURE 21 02 (2015)	
CONSERVATION MEASURE 21-03 (2015)	-
Notifications of intent to participate in a fishery for <i>Euphausia superba</i>	78
Annex 21-03/A	79
Annex 21-03/B	82
CONSERVATION MEASURE 22-01 (1986)	
Regulation on mesh size measurement	85
CONSERVATION MEASURE 22-02 (1984)	
Mesh size	87
CONSERVATION MEASURE 22-03 (1990)	
Mesh size for <i>Champsocephalus gunnari</i>	87

CONSERVATION MEASURE 22-04 (2010) Interim prohibition of deep-sea gillnetting	88
CONSERVATION MEASURE 22-05 (2008) Restrictions on the use of bottom trawling gear in high-seas areas of the Convention Area	89
CONSERVATION MEASURE 22-06 (2015)	
Bottom fishing in the Convention Area	89
Annex 22-06/A	93
Annex 22-06/B	95
CONSERVATION MEASURE 22-07 (2013) Interim measure for bottom fishing activities subject to Conservation Measure 22-06 encountering potential vulnerable marine ecosystems in the Convention Area	96
CONSERVATION MEASURE 22-08 (2009)	
Prohibition on fishing for <i>Dissostichus</i> spp. in depths	
shallower than 550 m in exploratory fisheries	98
CONSERVATION MEASURE 22-09 (2012) Protection of registered vulnerable marine ecosystems in subareas, divisions, small-scale research units, or management areas open to bottom fishing Annex 22-09/A	98 99
CONSERVATION MEASURE 23-01 (2005) Five-day Catch and Effort Reporting System	99
CONSERVATION MEASURE 23-02 (1993)	
Ten-day Catch and Effort Reporting System	101
CONSERVATION MEASURE 23-03 (1991) Monthly Catch and Effort Reporting System	102
CONSERVATION MEASURE 23-04 (2000) Monthly Fine-Scale Catch and Effort Data Reporting System for Trawl, Longline and Pot Fisheries	102
CONSERVATION MEASURE 23-05 (2000) Monthly Fine-Scale Biological Data Reporting System for Trawl, Longline and Pot Fisheries	103
CONSERVATION MEASURE 23-06 (2012) Data Reporting System for <i>Euphausia superba</i> Fisheries	104
CONSERVATION MEASURE 23-07 (2012) Daily Catch and Effort Reporting System for Exploratory	105
Fisheries, with the exception of exploratory krill fisheries	105

CONSERVATION MEASURE 24-01 (2013) The application of conservation measures to scientific research Annex 24-01/A Annex 24-01/B	106 108 110
CONSERVATION MEASURE 24-02 (2014) Longline weighting for seabird conservation	111
CONSERVATION MEASURE 25-02 (2015) Minimisation of the incidental mortality of seabirds in the course of longline fishing or longline fishing research in the Convention Area Annex 25-02/A Annex 25-02/B Annex 25-02/C	116 118 119 120
CONSERVATION MEASURE 25-03 (2011) Minimisation of the incidental mortality of seabirds and marine mammals in the course of trawl fishing in the Convention Area	120
CONSERVATION MEASURE 26-01 (2015) General environmental protection during fishing	121
CONSERVATION MEASURE 31-01 (1986) Regulation of fishing around South Georgia (Statistical Subarea 48.3)	123
CONSERVATION MEASURE 31-02 (2007) General measure for the closure of all fisheries	123
CONSERVATION MEASURE 32-01 (2001) Fishing seasons	125
CONSERVATION MEASURE 32-02 (2012) Prohibition of directed fishing Annex 32-02/A	125 126
CONSERVATION MEASURE 32-09 (2015) Prohibition of directed fishing for <i>Dissostichus</i> spp. except in accordance with specific conservation measures in the 2015/16 season	127
CONSERVATION MEASURE 32-18 (2006) Conservation of sharks	127
CONSERVATION MEASURE 33-01 (1995) Limitation of the by-catch of <i>Gobionotothen gibberifrons</i> , <i>Chaenocephalus aceratus</i> , <i>Pseudochaenichthys georgianus</i> , <i>Notothenia rossii</i> and <i>Lepidonotothen squamifrons</i> in Statistical Subarea 48.3	128
CONSERVATION MEASURE 33-02 (2015) Limitation of by-catch in Statistical Division 58.5.2 in the 2015/16 season	128

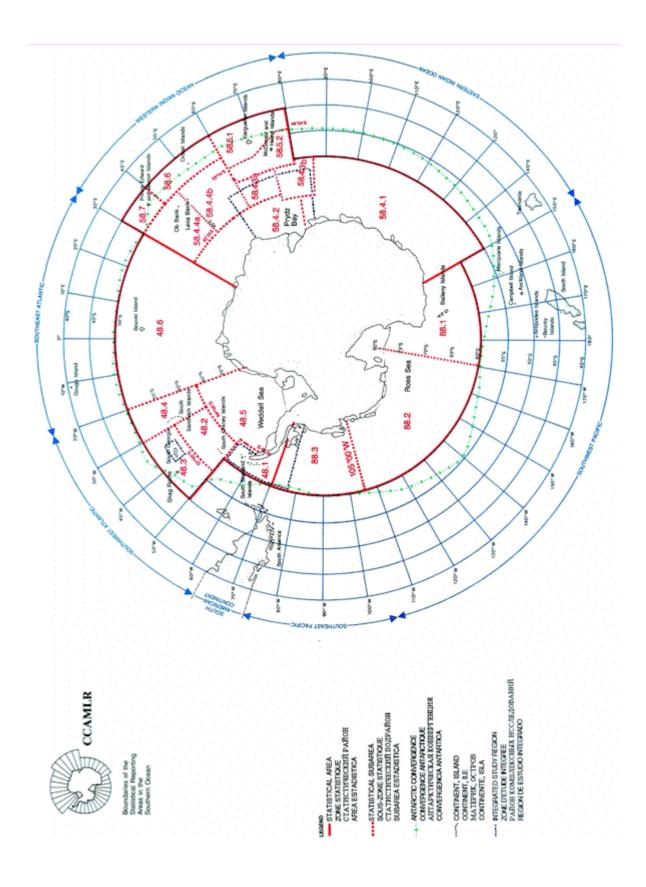
CONSERVATION MEASURE 33-03 (2015)	
Limitation of by-catch in new and exploratory fisheries in the 2015/16 season Annex 33-03/A	129 130
CONSERVATION MEASURE 41-01 (2015)	
General measures for exploratory fisheries for <i>Dissostichus</i> spp.	
in the Convention Area in the 2015/16 season	131
Annex 41-01/A	132
Annex 41-01/B	133
Annex 41-01/C	137
CONSERVATION MEASURE 41-02 (2015)	
Limits on the fishery for Dissostichus eleginoides in Statistical Subarea 48.3	
in the 2015/16 and 2016/17 seasons	139
Annex 41-02/A	141
CONSERVATION MEASURE 41-03 (2015)	
Limits on the fishery for <i>Dissostichus</i> spp. in Statistical Subarea 48.4	
in the 2015/16 season	142
Annex 41-03/A	144
CONCEDUATION MEASURE $41.04.(2015)$	
CONSERVATION MEASURE 41-04 (2015) Limits on the exploratory fishery for <i>Dissostichus</i> spp.	
in Statistical Subarea 48.6 in the 2015/16 season	145
Annex 41-04/A	146
CONCERNATION MEASURE 41.05 (2015)	
CONSERVATION MEASURE 41-05 (2015) Limits on the exploratory fishery for <i>Dissostichus</i> spp.	
in Statistical Division 58.4.2 in the 2015/16 season	148
Annex 41-05/A	150
CONSERVATION MEASURE 41-06 (2015)	
Limits on the exploratory fishery for <i>Dissostichus</i> spp. on Elan Bank (Statistical Division 58.4.3a) outside areas of national jurisdiction	
in the 2015/16 season	150
Annex 41-06/A	152
CONSERVATION MEASURE 41-07 (2015)	
Limits on the exploratory fishery for <i>Dissostichus</i> spp. on BANZARE Bank (Statistical Division 58.4.3b) outside areas of national jurisdiction	
in the 2015/16 season	152
	-
CONSERVATION MEASURE 41-08 (2015)	
Limits on the fishery for <i>Dissostichus eleginoides</i> in	1.7.4
Statistical Division 58.5.2 in the 2015/16 and 2016/17 seasons Annex 41-08/A	154 156
AIIIICA +1-00/A	100
CONSERVATION MEASURE 41-09 (2015)	
Limits on the exploratory fishery for Dissostichus spp.	
in Statistical Subarea 88.1 in the 2015/16 season	157

CONSERVATION MEASURE 41-10 (2015)	
Limits on the exploratory fishery for <i>Dissostichus</i> spp. in Statistical Subarea 88.2 in the 2014/15 and 2015/16 seasons	160
Annex 41-10/A	160
Annex 41-10/B	163
CONSERVATION MEASURE 41-11 (2015)	
Limits on the exploratory fishery for <i>Dissostichus</i> spp.	
in Statistical Division 58.4.1 in the 2015/16 season	166
Annex 41-11/A	168
CONSERVATION MEASURE 42-01 (2015)	
Limits on the fishery for Champsocephalus gunnari	
in Statistical Subarea 48.3 in the 2015/16 and 2016/17 seasons	169
CONSERVATION MEASURE 42-02 (2015)	
Limits on the fishery for <i>Champsocephalus gunnari</i>	
in Statistical Division 58.5.2 in the 2015/16 season	172
Annex 42-02/A Annex 42-02/B	174 175
Amicx 42-02/D	175
CONSERVATION MEASURE 51-01 (2010)	
Precautionary catch limitations on <i>Euphausia superba</i>	1.5
in Statistical Subareas 48.1, 48.2, 48.3 and 48.4	176
CONSERVATION MEASURE 51-02 (2008)	
Precautionary catch limitation on Euphausia superba	
in Statistical Division 58.4.1	177
CONSERVATION MEASURE 51-03 (2008)	
Precautionary catch limitation on Euphausia superba	
in Statistical Division 58.4.2	178
CONSERVATION MEASURE 51-04 (2015)	
General measure for exploratory fisheries for <i>Euphausia superba</i>	
in the Convention Area in the 2015/16 season Annex 51-04/A	179
Annex 51-04/A	180 181
CONSERVATION MEASURE 51-06 (2014)	
General measure for scientific observation in fisheries	
for <i>Euphausia superba</i>	185
CONSERVATION MEASURE 51-07 (2014)	
Interim distribution of the trigger level in the fishery for <i>Euphausia superba</i>	
in Statistical Subareas 48.1, 48.2, 48.3 and 48.4	186
CONSERVATION MEASURE 91-01 (2004)	
Procedure for according protection to CEMP sites	187
Annex 91-01/A	189

CONSERVATION MEASURE 91-02 (2012)	
Protection of the values of Antarctic Specially Managed and Protected Areas Annex 91-02/A	192 194
CONSERVATION MEASURE 91-03 (2009) Protection of the South Orkney Islands southern shelf Annex 91-03/A	194 196
CONSERVATION MEASURE 91-04 (2011) General framework for the establishment of CCAMLR Marine Protected Areas	197
RESOLUTION 7/IX Driftnet fishing in the Convention Area	201
RESOLUTION 10/XII Resolution on harvesting of stocks occurring both within and outside the Convention Area	201
RESOLUTION 14/XIX Catch Documentation Scheme: implementation by Acceding States and non-Contracting Parties	202
RESOLUTION 15/XXII Use of ports not implementing the Catch Documentation Scheme for <i>Dissostichus</i> spp.	203
RESOLUTION 16/XIX Application of VMS in the Catch Documentation Scheme	203
RESOLUTION 17/XX Use of VMS and other measures for the verification of CDS catch data for areas outside the Convention Area, in particular, in FAO Statistical Area 51	203
RESOLUTION 18/XXI Harvesting of <i>Dissostichus eleginoides</i> in areas outside of Coastal State jurisdiction adjacent to the CCAMLR Area in FAO Statistical Areas 51 and 57	204
RESOLUTION 19/XXI Flags of non-compliance	205
RESOLUTION 20/XXII Ice-strengthening standards in high-latitude fisheries	206
RESOLUTION 22/XXV International actions to reduce the incidental mortality of seabirds arising from fishing Appendix 1	207 209

RESOLUTION 23/XXIII Safety on board vessels fishing in the Convention Area	209
RESOLUTION 25/XXV Combating illegal, unreported and unregulated fishing in the Convention Area by the flag vessels of non-Contracting Parties	210
RESOLUTION 27/XXVII Use of a specific tariff classification for Antarctic krill	211
RESOLUTION 28/XXVII Ballast water exchange in the Convention Area	
RESOLUTION 29/XXVIII Ratification of the Salvage Convention by Members of CCAMLR	214
RESOLUTION 30/XXVIII Climate change	215
RESOLUTION 31/XXVIII Best available science	216
RESOLUTION 32/XXIX Prevention, deterrence and elimination of IUU fishing in the Convention Area	218
RESOLUTION 33/XXX Provision of flag vessel information to Maritime Rescue Coordination Centres	221
RESOLUTION 34/XXXI Enhancing the safety of fishing vessels in the Convention Area	221
RESOLUTION 35/XXXIV Vessels without nationality	222
Policy to Enhance Cooperation between CCAMLR and non-Contracting Parties	223
Text of the CCAMLR System of Inspection	231
Text of the CCAMLR Scheme of International Scientific Observation	241

# MAP OF THE CONVENTION AREA



# CATEGORIES AND CODES USED TO CLASSIFY CONSERVATION MEASURES

Category	2-digit Code
Compliance	10
General Fishery Matters	
Notifications	21
Gear regulations	22
Data reporting	23
Research and experiments	24
Minimisation of incidental mortality	25
Environmental protection	26
Fishery Regulations	
General measures	31
Fishing seasons, closed areas and prohibition of fishing	32
By-catch limits	33
Finfish Fisheries	
Toothfish	41
Icefish	42
Other finfish	43
Crustacean Fisheries	
Krill	51
Crab	52
Mollusc Fisheries	
Squid	61
Protected Areas	91

Species name	Alternate names	Common name	Nom vernaculaire	Обычное название	Nombre Común
Rajiiformes* Sharks*		Skates and rays Sharks	Raies Requins	Скатообразные Акулы	Rayas Tiburones
Squalidae <i>Somniosus</i> spp.		Sleeper sharks	Requins dormeurs	Полярные акулы	Tollo de Groenlandia
Myctophidae Electrona carlsheroi		I anternfish	L'anternule	Электиона каппсбенга	Linternilla subantártica
Macrouridae					
Macrourus caml		Caml grenadier	Grenadier M. caml		Granadero caml
Macrourus carinatus		Ridge-scaled rattail	Grenadier M. carinatus	Гребенчаточешуйный макрурус	Granadero carinatus
Macrourus holotrachys		Bigeye grenadier	Grenadier gros yeux	Южноатлантический макрурус	Granadero ojisapo
Macrourus wnusom Macrourus spp. Netothemiidae		wnitson s grenadier Rattails, grenadiers	Grenadier M. wmtsont Grenadiers	макрурус витсона Макрурусы	Oranadero <i>wnusom</i> Granaderos, colas de rata
		D	T 2 - : 1 -	5	
Dissosticnus eleginotaes Dissostichus mawsoni	D. amissus	Patagonian toouniisn Antarctic toothfish	Legine australe Légine antarctique	патагонскии клыкач Антарктический клыкач	Austromeriuza negra Austromerluza antártica
Dissostichus spp.		Toothfish	Légine	клыкач	Austromerluza
Gobionotothen gibberifrons	Notothenia gibberifrons	Humped rockcod	Bocasse bossue	Зеленая нототения	Trama jorobada
Notothenia rossii	N. rossii marmorata	Marbled rockcod	Bocasse marbrée	Мраморная нототения	Trama jaspeada
Lepidonotothen squamifrons	Notothenia squamifrons	Grey rockcod	Bocasse grise	Серая нототения	Trama gris
	N. brevipectoralis, N. kempi				
Patagonotothen brevicauda	P. guntheri, Notothenia guntheri	Patagonian rockcod	Bocasse de Patagonie	Короткохвостая патагонская нототения	Trama patagonica
Channichthyidae	1				
Chaenocephalus aceratus	C. bouvetensis	Blackfin icefish	Grande-gueule antarctique	Крокодиловая белокровка	Draco antártico
Champsocephalus gunnari		Mackerel icefish	Poisson des glaces	Ледяная рыба	Draco rayado
Channichthys rhinoceratus	C. rugosus, Chaenichthys rhinoceratus	Unicorn icefish	Grande-gueule	Носорожья белокровка	Draco rinoceronte
Decudochanichthus coordiants		South Georgia ineffect	Cronodila da Gánraia	Tanting ferrorica	Drace cocodrilo
r seuuornaenicninys georgianus Euphausiidae		Journ Ucolgia Iccilsii	CINCOULTE LE DEUTSIE	I CMHAN UCJUNDUBKA	
Euphausia superba		Antarctic krill	Krill antarctique	Антарктический криль	Kril antártico
		•		:	
Paralomis formosa Paralomis spinosissima		Antarctic king crab Antarctic king crab	Crabe royal de l'Antarctique Crabe royal de l'Antarctique	Антарктический краб Антарктический краб	Centolla antártica Centolla antártica
Ommastrephidae		)	•	1	
Martialia hyadesi		Sevenstar flying squid	Encornet étoile	Кальмар мартиалия	Pota festoneada
Seabirds*		Seabirds	Oiseaux de mer	Морские птицы	Aves marinas

SCIENTIFIC AND ALTERNATE NAMES OF SPECIES WHERE LIMITS APPLY IN THE CONSERVATION MEASURES

\* All species caught

SUMMARY OF CONSERVATION MEASURES AND RESOLUTIONS IN FORCE

	Conservation Measure (CM)	Region	Species/Fishery	Period in force
No.	Title		(catch limit, if applicable)	and/or fishing season
	GENE	<b>GENERAL FISHERY MATTERS</b>	ATTERS	
Notifications				
21-01 (2010) <sup>1,2</sup>	Notification that Members are considering initiating a new fishery	All areas	All new fisheries	All seasons
21-02 (2015) <sup>1,2</sup>	Exploratory fisheries	All areas	All exploratory fisheries	All seasons
21-03 (2015)	Notifications of intent to participate in a fishery for <i>Euphausia superba</i>	All areas	Krill fisheries	All seasons
Gear Regulations	15			
22-01 (1986)	Regulation on mesh size measurement	All areas	Supplements CM 22-02	All seasons
22-02 (1984)	Mesh size	All areas	Dissostichus eleginoides, Gobionotothen gibberifrons, Lepidonotothen squamifrons, Notothenia kempi, Notothenia rossii	All seasons
22-03 (1990) <sup>1</sup>	Mesh size for Champsocephalus gunnari	All areas	Champsocephalus gunnari	All seasons
22-04 (2010)	Interim prohibition of deep-sea gillnetting	All areas	Gillnet fisheries	All seasons
22-05 (2008)	Restrictions on the use of bottom trawling gear in high-seas areas of the Convention Area	High seas	Bottom trawl fisheries	All seasons
22-06 (2015) <sup>1,2</sup>	Bottom fishing in the Convention Area	High seas (see paragraphs 1 and 2)	Bottom fisheries	All seasons
22-07 (2013) <sup>1,2</sup>	Interim measure for bottom fishing activities subject to Conservation Measure 22-06 encountering potential vulnerable marine ecosystems in the Convention Area	As for CM 22-06 Bottom fisheries	Bottom fisheries	All seasons
22-08 (2009)	Prohibition on fishing for <i>Dissostichus</i> spp. in depths shallower than 550 m in exploratory fisheries	Various	Exploratory fisheries for Dissostichus spp.	All seasons

	Conservation Measure (CM)	Region	Species/Fishery	Period in force
No.	Title		(catch limit, if applicable)	and/or fishing season
Gear regulations (continued)	continued)			
22-09 (2012)	Protection of registered vulnerable marine ecosystems in subareas, divisions, small-scale research units, or management areas open to bottom fishing	Various	Various fisheries	All seasons
Data Reporting				
23-01 (2005)	Five-day catch and effort reporting system	Various	Various fisheries	All seasons
23-02 (1993)	Ten-day catch and effort reporting system	Various	Various fisheries	All seasons
23-03 (1991)	Monthly catch and effort reporting system	Various	Various fisheries	All seasons
23-04 (2000) <sup>1,2</sup>	Monthly fine-scale catch and effort data reporting system for trawl, longline and pot fisheries	All areas	All except krill fisheries	All seasons
23-05 (2000) <sup>1,2</sup>	Monthly fine-scale biological data reporting system for trawl, longline and pot fisheries	All areas	All except krill fisheries	All seasons
23-06 (2012)	Data reporting system for Euphausia superba fisheries	All areas	All krill fisheries	All seasons
23-07 (2012)	Daily catch and effort reporting system for exploratory fisheries, with the exception of exploratory krill fisheries	Various	Exploratory fisheries except exploratory krill fisheries	All seasons
<b>Research and Experiments</b>	periments			
24-01 (2013) <sup>1,2</sup>	The application of conservation measures to scientific research	All areas	All fisheries	All seasons
24-02 (2014)	Longline weighting for seabird conservation	48.4, 48.6, 58.4.1, 58.4.2, 58.4.3a, 58.4.3b, 58.5.2, 88.1, 88.2	Longline fisheries	All seasons

	Conservation Measure (CM)	Region	Species/Fishery	Period in force
No.	Title		(catch limit, if applicable)	and/or fishing season
linimisation of	Minimisation of Incidental Mortality			
25-02 (2015) <sup>1,2</sup>	Minimisation of the incidental mortality of seabirds in the course of longline fishing or longline fishing research in the Convention Area	All areas	All longline fisheries	All seasons
25-03 (2011) <sup>1</sup>	Minimisation of the incidental mortality of seabirds and marine mammals in the course of trawl fishing in the Convention Area	All areas	All trawl fisheries	All seasons
Environmental Protection	Protection			
26-01 (2015) <sup>1,2</sup>	General environmental protection during fishing	All areas	All fisheries	All seasons
	FISI	FISHERY REGULATIONS	SUOILE	
<b>General Measures</b>	es.			
31-01 (1986)	Regulation of fishing around South Georgia (Statistical Subarea 48.3)	48.3	All species on which fisheries are permitted	All seasons
31-02 (2007) <sup>1,2</sup>	General measure for the closure of all fisheries	All areas	All fisheries	All seasons
ishing Seasons.	Fishing Seasons, Closed Areas and Prohibition of Fishing			
32-01 (2001)	Fishing seasons	All areas	All fisheries	All seasons
32-02 (2012)	Prohibition of directed fishing	Various	Various species	All seasons
32-09 (2015)	Prohibition of directed fishing for <i>Dissostichus</i> spp. except in accordance with specific conservation measures in the 2015/16 season	48.5	Dissostichus spp.	2015/16 season
32-18 (2006)	Conservation of sharks	All areas	Sharks	All seasons

	Conservation Measure (CM)	Region	Species/Fishery	Period in force
No.	Title		(catch limit, if applicable)	and/or fishing season
<b>By-catch Limits</b>				
33-01 (1995)	Limitation of the by-catch of Gobionotothen gibberifrons, Chaenocephalus aceratus, Pseudochaenichthys georgianus, Notothenia rossii and Lepidonotothen squamifrons in Statistical Subarea 48.3	48.3	Gobionotothen gibberifrons (1 470 tonnes), Chaenocephalus aceratus (2 200 tonnes), and Pseudochaenichthys georgianus, Notothenia rossii and Lepidonotothen squamifrons (300 tonnes each)	All seasons
33-02 (2015)	Limitation of by-catch in Statistical Division 58.5.2 in the 2015/16 season	58.5.2	Channichthys rhinoceratus (1 663 tonnes), Lepidonotothen squamifrons (80 tonnes), Macrourus caml and Macrourus whitsoni (409 tonnes), Macrourus holotrachys and Macrourus carinatus (360 tonnes), skates and rays (120 tonnes), other fish by-catch species (50 tonnes per species)	2015/16 season
33-03 (2015) <sup>1,2</sup>	Limitation of by-catch in new and exploratory fisheries in the 2015/16 season	Various	Skates and rays, <i>Macrourus</i> spp. and other by-catch species in all new and exploratory fisheries (see Annex 33-03/A)	2015/16 season
Toothfish				
41-01 (2015) <sup>1,2</sup>	General measures for exploratory fisheries for <i>Dissostichus</i> spp. in the Convention Area in the 2015/16 season	Various	<i>Dissostichus</i> spp. All exploratory fisheries	2015/16 season
41-02 (2015)	Limits on the fishery for <i>Dissostichus eleginoides</i> in Statistical Subarea 48.3 in the 2015/16 and 2016/17 seasons	48.3	<i>Dissostichus eleginoides</i> (2 750 tonnes in each season) Longline and pot fisheries	Longline fishery: 16 April to 14 September in each season* Pot fishery: 1 December to 30 November* in each season
41-03 (2015)	Limits on the fishery for <i>Dissostichus</i> spp. in Statistical Subarea 48.4 in the 2015/16 fishing season	48.4	Dissostichus eleginoides (47 tonnes) Dissostichus mawsoni (39 tonnes) Longline fishery	1 December 2015 to 30 November 2016*
41-04 (2015)	Limits on the exploratory fishery for <i>Dissostichus</i> spp. in Statistical Subarea 48.6 in the 2015/16 season	48.6	Dissostichus spp. (538 tonnes) Exploratory longline fishery	1 December 2015 to 30 November 2016*

	Conservation Measure (CM)	Region	Species/Fishery	Period in force
No.	Title		(catch limit, if applicable)	and/or fishing season
Toothfish (continued)	(penu			
41-05 (2015)	Limits on the exploratory fishery for <i>Dissostichus</i> spp. in Statistical Division 58.4.2 in the 2015/16 season	58.4.2	Dissostichus spp. (35 tonnes) Exploratory longline fishery	1 December 2015 to 30 November 2016*
41-06 (2015)	Limits on the exploratory fishery for <i>Dissostichus</i> spp. on Elan Bank (Statistical Division 58.4.3a) outside areas of national jurisdiction in the 2015/16 season	58.4.3a	<i>Dissostichus</i> spp. (32 tonnes) Exploratory longline fishery	1 December 2015 to 30 November 2016*
41-07 (2015)	Limits on the exploratory fishery for <i>Dissostichus</i> spp. on BANZARE Bank (Statistical Division 58.4.3b) outside areas of national jurisdiction in the 2015/16 season	58.4.3b	<i>Dissostichus</i> spp. (0 tonnes) Exploratory longline fishery	1 December 2015 to 30 November 2016*
41-08 (2015)	Limits on the fishery for <i>Dissostichus eleginoides</i> in Statistical Division 58.5.2 in the 2015/16 and 2016/17 seasons	58.5.2 west of 79°20'E	Dissostichus eleginoides (3 405 tonnes in each season) Longline, trawl and pot fisheries	Longline fishery: 1 May to 14 September in each season#* Trawl and pot fishery: 1 December to 30 November in each season*
41-09 (2015)	Limits on the exploratory fishery for <i>Dissostichus</i> spp. in Statistical Subarea 88.1 in the 2015/16 season	88.1	<i>Dissostichus</i> spp. (2 870 tonnes) Exploratory longline fishery	1 December 2015 to 31 August 2016*
41-10 (2015)	Limits on the exploratory fishery for <i>Dissostichus</i> spp. in Statistical Subarea 88.2 in the 2014/15 and 2015/16 seasons	88.2	Dissostichus spp. (619 tonnes) Exploratory longline fishery	1 December 2015 to 31 August 2016*
41-11 (2015)	Limits on the exploratory fishery for <i>Dissostichus</i> spp. in Statistical Division 58.4.1 in the 2015/16 season	58.4.1	Dissostichus spp. (660 tonnes) Exploratory longline fishery	1 December 2015 to 30 November 2016*
Icefish				
42-01 (2015)	Limits on the fishery for <i>Champsocephalus gunnari</i> in Statistical Subarea 48.3 in the 2015/16 and 2016/17 seasons	48.3	Champsocephalus gunnari (2 074 tonnes) Trawl fishery	1 December to 30 November in each season* with closure of inshore waters within 12 n miles of South Georgia from 1 March to 31 May in each season
42-02 (2015)	Limits on the fishery for <i>Champsocephalus gunnari</i> in Statistical Division 58.5.2 in the 2015/16 season	58.5.2	<i>Champsocephalus gunnari</i> (482 tonnes) Trawl fishery	1 December 2015 to 30 November 2016*

	Conservation Measure (CM)	Region	Species/Fishery	Period in force
No.	Title		(catch limit, if applicable)	and/or fishing season
Krill				
51-01 (2010)	Precautionary catch limitations on <i>Euphausia superba</i> in Statistical Subareas 48.1, 48.2, 48.3 and 48.4	48.1, 48.2, 48.3, 48.4	<i>Euphausia superba</i> (5.61 million tonnes with a trigger level of 620 000 tonnes) Fishing method as in Annex 21-03/A See also Conservation Measure 51-07	All seasons*
51-02 (2008)	Precautionary catch limitation on <i>Euphausia superba</i> in Statistical Division 58.4.1	58.4.1	<i>Euphausia superba</i> (440 000 tonnes with a limit of 277 000 tonnes west of 115°E, 163 000 tonnes east of 115°E) Fishing method as in Annex 21-03/A	All seasons*
51-03 (2008)	Precautionary catch limitation on <i>Euphausia superba</i> in Statistical Division 58.4.2	58.4.2	<i>Euphausia superba</i> (2 645 000 tonnes with trigger levels of 260 000 tonnes west of 115°E, 192 000 tonnes east of 115°E) Fishing method as in Annex 21-03/A	All seasons*
51-04 (2015)	General measure for exploratory fisheries for <i>Euphausia</i> superba in the Convention Area in the 2015/16 season	Various	<i>Euphausia superba</i> All exploratory fisheries	2015/16 season
51-06 (2014)	General measure for scientific observation in fisheries for <i>Euphausia superba</i>	All areas	Euphausia superba	2014/15 and 2015/16 seasons
51-07 (2014)	Interim distribution of the trigger level in the fishery for <i>Euphausia superba</i> in Statistical Subareas 48.1, 48.2, 48.3 and 48.4	48.1, 48.2, 48.3, 48.4	Euphausia superba	2014/15 to 2015/16 seasons
	Conservation Measure		Pe	Period in force
No.	Title			
	PRO	PROTECTED AREAS	AREAS	
91-01 (2004)	Procedure for according protection to CEMP sites		Inde	Indefinite
91-02 (2012)	Protection of the values of Antarctic Specially Managed and Protected Areas	nd Protected A		Indefinite
91-03 (2009)	Protection of the South Orkney Islands southern shelf		Rev	Reviewed at five-year intervals
91-04 (2011)	General framework for the establishment of CCAMLR Marine Protected Areas	arine Protecte		Indefinite

	Resolution	Region	Species/Fishery	Period in force
No.	Title			and/or fishing season
		RESOLUTIONS		
XI/L	Driftnet fishing in the Convention Area	All areas	All driftnet fisheries	All seasons
10/XII	Resolution on harvesting of stocks occurring both within and outside the Convention Area	All areas	All fisheries	All seasons
14/XIX	Catch Documentation Scheme: implementation by Acceding States and non-Contracting Parties	All areas	Dissostichus spp.	All seasons
15/XXII	Use of ports not implementing the Catch Documentation Scheme for <i>Dissostichus</i> spp.	All areas	Dissostichus spp.	All seasons
16/XIX	Application of VMS in the Catch Documentation Scheme	All areas	Dissostichus spp.	All seasons
17/XX	Use of VMS and other measures for the verification of CDS catch data for areas outside the Convention Area, in particular, in FAO Statistical Area 51	Areas outside the Convention Area, in particular Area 51	Dissostichus spp.	All seasons
18/XXI	Harvesting of <i>Dissostichus eleginoides</i> in areas outside of Coastal State jurisdiction adjacent to the CCAMLR area in FAO Statistical Areas 51 and 57	High seas in Areas 51 and 57	Dissostichus eleginoides	All seasons
19/XXI	Flags of non-compliance	All areas	All fisheries	All seasons
20/XXII	Ice-strengthening standards in high-latitude fisheries	South of 60°S	All fisheries	All seasons
22/XXV	International actions to reduce the incidental mortality of seabirds arising from fishing	All areas	All fisheries	All seasons
23/XXIII	Safety on board vessels fishing in the Convention Area	All areas	All fisheries	All seasons
25/XXV	Combating illegal, unreported and unregulated fishing in the Convention Area by the flag vessels of non-Contracting Parties	All areas	All fisheries	All seasons

	Resolution	Region	Species/Fishery	Period in force
No.	Title			and/or fishing season
Resolutions (continued)	continued)			
27/XXVII	Use of a specific tariff classification for Antarctic krill	All areas	Euphausia superba	All seasons
28/XXVII	Ballast water exchange in the Convention Area	All areas	All fisheries	All seasons
29/XXVIII	Ratification of the Salvage Convention by Members of CCAMLR	All areas	All fisheries	All seasons
30/XXVIII	Climate change	All areas	All species	All seasons
31/XXVIII	Best available science	All areas	All species	All seasons
32/XXIX	Prevention, deterrence and elimination of IUU fishing in the Convention Area	All areas	All species	All seasons
33/XXX	Provision of flag vessel information to Maritime Rescue Coordination Centres	All areas	All species	All seasons
34/XXXI	Enhancing the safety of fishing vessels in the Convention Area	All areas	All species	All seasons
35/XXXIV	Vessels without nationality	All areas	All species	All seasons

	Conservation Measure									Fisherie	s in the	Conver	Fisheries in the Convention Area	_			
	(Abbreviated Title)					Tc	Toothfish					Ic	Icefish		Krill		General
		48.3	48.4	48.6	58.4.1	58.4.2	58.4.3a	58.4.3b	58.5.2	88.1	88.2	48.3	58.5.2	48.1-4	58.4.1	58.4.2	
-	COMPLIANCE																
10-01	Marking of fishing vessels and gear	Х	x	x	x	x	x	х	Х	X	Х	x	х	х	Х	x	
10-02	Licensing and inspection obligations of Contracting Parties	x	x	×	x	×	×	×	X	×	×	×	×	×	×	×	
10-03	Port inspections of fishing vessels	Х	х	х	Х	Х	х	Х	Х	Х	Х	Х	Х	Х	Х	х	
10-04	Automated satellite-linked vessel monitoring systems (VMS)	х	x	×	x	×	×	×	X	×	×	×	×	×	х	x	
10-05	Catch Documentation Scheme (CDS) for Dissostichus spp.	х	×	×	x	×	×	×	×	×	×						
10-06	Scheme to promote compliance by Contracting Party vessels	х	x	×	х	×	×	×	х	×	×	×	×	×	Х	×	
10-07	Scheme to promote compliance by non-Contracting Party vessels	Х	х	x	х	X	×	×	Х	×	×	×	X	X	Х	x	
10-08	Scheme to promote compliance by Contracting Party nationals	Х	x	x	x	x	х	×	Х	×	×	×	X	X	Х	х	
10-09	Notification system for transhipments	Х	х	Х	Х	х	х	Х	Х	Х	Х	x	Х	Х	Х	Х	
10-10	CCAMLR Compliance Evaluation Procedure	Х	х	х	х	x	x	Х	Х	х	х	×	х	х	Х	х	
-	<b>GENERAL FISHERY MATTERS</b>																
	Notifications																
21-01	Notification for new fisheries																new fisheries
21-02	Notification for exploratory fisheries			х	×	×	×	x		×	X						exploratory fisheries
21-03 ]	Notifications for krill fisheries													Х	Х	x	krill fisheries*
	Gear Regulation																
22-01	Regulation on mesh size measurement								X			X	Х				
22-02	Mesh size								X			×	X				
22-03 1	Mesh size for Champsocephalus gunnari											×	x				
22-04 ]	Prohibition of deep-sea gillnetting																all gillnetting except research
22-05	Restriction on bottom trawling in high-seas areas																bottom trawling in high seas*
22-06	Bottom fishing in the Convention Area			×	×	×	×	x		×	X						high seas*
22-07	Bottom fishing activities subject to Conservation Measure 22-06			x	x	X	×	×		×	×						high seas*
22-08 1	Prohibition on fishing in depths shallower than 550 m			x	x	х	х	х		х	Х						exploratory fisheries*
22-09	Drotection of registered VMEs in grees open to bottom																

# APPLICATION OF CONSERVATION MEASURES TO FISHERIES IN THE CONVENTION AREA

	(Abbreviated Title)					To	Toothfish					Ice	Icefish		Krill		General
		48.3	48.4	48.6	58.4.1	58.4.2	58.4.3a	58.4.3b	58.5.2	88.1	88.2	48.3	58.5.2	48.1-4	58.4.1	58.4.2	
1	Data Reporting																
	Five-day catch and effort reporting	Х	х									×					
-	Ten-day catch and effort reporting								х				Х	x		x	
	Monthly catch and effort reporting													×	x	×	
	Fine-scale catch and effort data	Х	Х	Х	х	Х	Х	Х	х	Х	х	Х	х				
	Fine-scale biological data	Х	х	Х	x	Х	х	х	x	Х	X	X	x				
	Data Reporting for krill fisheries													Х	Х	Х	
	Daily Catch and Effort Reporting			×	х	x	х	x		×	x						exploratory fisheries*
	Research and Experiments																
-	Application of measures to research	х	x	x	х	х	х	х	Х	x	×	х	Х	х	Х	х	all research fishing
	Longline weighting for seabird conservation		×	×	×	×	x	x	Х	×	×						
	Minimisation of Incidental Mortality																
	Minimisation of the incidental mortality of seabirds in the course of longlining	x	×	x	×	х	x	х	x	×	×						
	Minimisation of the incidental mortality of seabirds and marine mammals in the course of trawling								×			х	х	х	х	x	
	Environmental Protection	;	;	;	;	;	;	;	;	;	;	;	;	;	;	;	
-	General environmental protection during fishing	×	×	×	×	×	×	×	X	×	×	×	×	X	X	×	
	FISHERY REGULATIONS																
	General Measures																
	Regulation of fishing around South Georgia (Subarea 48.3)	×										×		х			
-	General measure for the closure of all fisheries	х	×	×	x	x	x	х	x	×	×	x	Х	х	Х	x	
	Fishing Seasons, Closed Areas and Prohibition of Fishing	shing															
	Fishing seasons	x	x	X	x	Х	х	Х	x	X	x	x	x	×	X	×	
	Prohibition of directed fishing																refer CM 32-02*
	Prohibition of directed fishing for Dissostichus spp. except in accordance with specific conservation measures																Dissostichus spp.
	Prohibition of directed fishing for sharks																shark species
	By-catch Limits																
	Limitation of the by-catch of Gobionotothen gibberifrons, Chaenocephalus aceratus, Pseudochaenichthys georgianus, Notothenia rossii and Lepidonotothen squamifrons in Subarca 48.3	×										x		×			
	Limitation of by-catch in Division 58.5.2								x				Х				
	Limitation of by-catch in new and exploratory fisheries			Х	х	x	Х	Х		х	х						

	Conservation Measure								Fisheri	ies in th	e Convei	Fisheries in the Convention Area	a				
	(Abbreviated Title)					Toothfish					Ic	Icefísh		Krill		0	General
		48.3 48.4	4 48.6	58.4.1	58.4.2	2 58.4.3a	3a 58.4.3b	.3b 58.5.2	5.2 88.1	1 88.2	2 48.3	58.5.2	48.1-4	4 58.4.1	58.4.2		
	Toothfish																
41-01	General measures for exploratory fisheries for <i>Dissostichus</i> spp.		х	×	Х	х	×		х	х							
41-02	Limits on the fishery for <i>Dissostichus eleginoides</i> in Subarea 48.3	×															
41-03	Limits on the fishery for <i>Dissostichus</i> spp. in Subarea 48.4	x															
41-04	Limits on the fishery for <i>Dissostichus</i> spp. in Subarea 48.6		х														
41-05	Limits on the fishery for <i>Dissostichus</i> spp. in Division 58.4.2				Х												
41-06	Limits on the fishery for <i>Dissostichus</i> spp. in Division 58.4.3a					x											
41-07	Limits on the fishery for <i>Dissostichus</i> spp. in Division 58.4.3b						Х										
41-08	Limits on the fishery for <i>Dissostichus</i> eleginoides in Division 58.5.2							x									
41-09	Limits on the fishery for <i>Dissostichus</i> spp. in Subarea 88.1								x								
41-10	Limits on the fishery for <i>Dissostichus</i> spp. in Subarea 88.2									х							
41-11	Limits on the fishery for <i>Dissostichus</i> spp. in Division 58.4.1			×													
	Icefish																
42-01	Limits on the fishery for <i>Champsocephalus gunnari</i> in Subarea 48.3										х						
42-02	Limits on the fishery for <i>Champsocephalus gumari</i> in Division 58.5.2											×					
	Krill																
51-01	Precautionary catch limitations on <i>Euphausia superba</i> in Subareas 48.1, 48.2, 48.3 and 48.4												Х			Subareas 48.1, 48.2, 48.3 and 48.4	8.2, 48.3 and 48.4
51-02	Precautionary catch limitation on <i>Euphausia superba</i> in Division 58.4.1													x			
51-03	Precautionary catch limitation on <i>Euphausia superba</i> in Division 58.4.2														×		
51-04	General measures for exploratory fisheries for <i>Euphausia superba</i>																
51-06	General measure for scientific observation in fisheries for Euphausia superba												×	×		Krill fisheries*	
51-07	Distribution of the trigger limit in the fishery for <i>Euphausia superba</i> in Subareas 48.1, 48.2, 48.3 and 48.4												×			Subareas 48.1, 48.2, 48.3, 48.4	8.2, 48.3, 48.4
	Marine Protected Area																
91-02	Protection of the values of Antarctic Specially Managed and Protected Areas								Х				x				
91-03	Protection of the South Orkney Islands southern shelf												Х				

## DIRECTED FISHING SUBJECT TO SEASONAL LIMITS AND CLOSURES IN 2015/16

Directed fishing (shaded areas) for icefish (*Champsocephalus gunnari*), toothfish (*Dissostichus* spp.) and krill (*Euphausia superba*) in the Convention Area subject to conservation measures (CMs) in force and seasonal closures.

Subarea or	Management area (MA),	Ta	arget species	5	Reference to CMs
division	small-scale research unit (SSRU) or other region	Icefish	Toothfish	Krill	
48.1	Whole subarea			e	51-01, 51-07, 91-02
48.2	Southern Shelf Marine Protected Area Elsewhere in subarea (not defined above)				51-01, 51-07, 91-03
48.3	MA A MA B MA C Elsewhere in subarea (not defined above)	a		-	41-02, 42-01, 51-01, 51-07
48.4	MA Elsewhere in subarea (not defined above)			_	41-03, 51-01, 51-07
48.5	Whole subarea				32-09
48.6	SSRU A SSRU B SSRU C SSRU D SSRU E SSRU F SSRU G		b, f b, f b, f b, f b, f b, f		22-08, 41-04
58.4.1	SSRU A SSRU B SSRU C SSRU D SSRU E SSRU F SSRU G SSRU H		b, f b, f b, f b, f b, f		22-08, 41-11, 51-02
58.4.2	SSRU A SSRU B SSRU C SSRU D SSRU E		b, f	-	22-08, 41-05, 51-03
58.4.3a	SSRU A outside areas of national jurisdiction		b, f		22-08, 41-06
58.4.3b	SSRU A outside areas of national jurisdiction SSRU B SSRU C SSRU D SSRU E				22-08, 41-07

Subarea or	Management area (MA),	Target species	Reference to CMs
division	small-scale research unit (SSRU) or other region	Icefish Toothfish Kril	L
58.4.4a	Outside areas of national jurisdiction		32-02
58.4.4b	Outside areas of national jurisdiction		32-02
58.6	Outside areas of national jurisdiction		32-02
58.7	Outside areas of national jurisdiction		32-02
58.5.1	Outside areas of national jurisdiction		32-02
58.5.2	Outside areas of national jurisdiction Inside areas of national jurisdiction	c	32-02, 41-08, 42-02
88.1	SSRU A SSRU B SSRU C SSRU D SSRU E SSRU F SSRU G SSRU H SSRU I SSRU J SSRU K SSRU L SSRU L SSRU M	b b 	22-08, 22-09, 41-09, 91-02
88.2	SSRU A SSRU B SSRU C SSRU D SSRU E SSRU F SSRU G SSRU H SSRU I	b, f b, f b, f b, f b, f b, f b	22-08, 32-02, 41-10
88.3	Whole subarea		32-02

a Fishing prohibited within 12 n miles of the coast during 1 March to 31 May (CM 42-01)

b Fishing prohibited in depths shallower than 550 m (CM 22-08)

c Fishing confined to the Heard Island Plateau (CM 42-02, Figure 1)

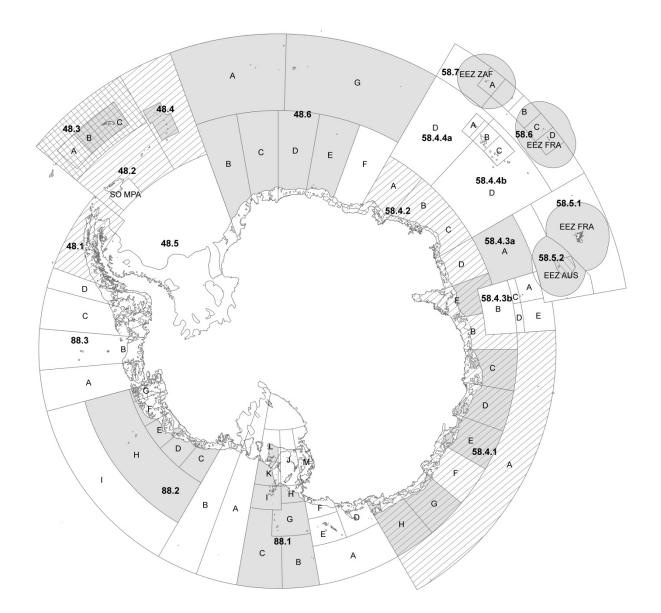
d Fishing prohibited in defined areas of registered VMEs (CM 22-09)

e Subject to the provisions of CM 91-02 Research fishing only

f

### DIRECTED FISHING SUBJECT TO SEASONAL LIMITS AND CLOSURES IN 2015/16

Directed fishing for icefish (*Champsocephalus gunnari* \\\), toothfish (*Dissostichus* spp. ) and krill (*Euphausia superba* ///) in the Convention Area in 2015/16, subject to conservation measures (CMs) in force and seasonal closures. Fishing for *Dissostichus* spp. in depths shallower than 550 m is prohibited in the exploratory fisheries; the 550 m contour is shown on the map.



Measur system events. or resol in a seri carried	Measures and resolutions currently in force are indicated by X and the system are given in brackets, with measures renumbered in 2002 indica events. The beginning of each series of events is identified by a single or resolution was adopted. If the only event in the series is the year of a in a series indicate the year of the meeting when that measure or resolucative derivated by an ellipsis ().	ir identificat ed by a doul isterisk (*). loption, ther ion was rev	Measures and resolutions currently in force are indicated by X and their identification numbers are given under 'History'. Measures adopted under the old numbering system are given in brackets, with measures renumbered in 2002 indicated by a double asterisk (**). Each measure or resolution has one or more time series of historical events. The beginning of each series of events is identified by a single asterisk (**). The year following the asterisk is the year of the meeting where a particular measure or resolution was adopted. If the only event in the series is the year of adoption, then that particular measure or resolution was in force for a single year only. Other events in a series indicate the year of the meeting when that measure or resolution was revised or lapsed (including rescinded). The period when the measure or resolution was control in a series indicated by an ellipsis ().
Number	sr Abbreviated title	In force	History
	COMPLIANCE		
	Harvesting of stocks occurring both within and outside the Convention Area (Resolution)	X	*1993(R10/XII)in force as 10/XII
	Harvesting of <i>Dissostichus eleginoides</i> in high seas in Areas 51 and 57 (Resolution)	Х	*2002(R18/XXI)in force as 18/XXI
	Non-Contracting Party cooperation enhancement program (Resolution)		*2005(R24/XXIV)
	Prevention, deterrence and elimination of IUU fishing in the Convention Area (Resolution)	X	*2010(R32/XXIX)in force as 32/XXIX
	Vessels without nationality (Resolution)	Х	*2015(R35/XXXIV)in force as 35/XXXIV
10-01	Marking of fishing vessels and gear	Х	*1998(146/XVII**)2014in force as 10-01(2014)
	Flags of non-Compliance (Resolution)	Х	*2002(R19/XXI)in force as 19/XXI
10-02	Licensing and inspection obligations of Contracting Parties	Х	*1997(119/XVI)1998(119/XVII)2001(119/XX**)2004200620072008 2010201120132015in force as 10-02(2015)
10-03	Port inspections of fishing vessels carrying Antarctic marine living resources	X	*1998(147/XVII)1999(147/XVIII)2000(147/XIX)2002200520082009 2012201320142015in force as 10-03(2015)
10-04	Automated satellite-linked vessel monitoring systems (VMS)	Х	*1998(148/XVII)2001(148/XX)2002200420052006200720102011 20132015in force as 10-04(2015)
	VMS (Resolution)		*1997(R12/XVI)
10-05	Catch Documentation Scheme (CDS) for Dissostichus spp.	X	*1999(170/XVIII)2000(170/XIX)2001(170/XX)20022003200420052006 200820092012201320142015in force as 10-05(2015)
	CDS: implementation by Acceding States and non-Contracting Parties (Resolution)	Х	*2000(R14/XIX)in force as 14/XIX
	Use of ports not implementing CDS (Resolution)	x	*2000(R15/XIX)2003(R15/XXII)in force as 15/XXII

HISTORY OF CONSERVATION MEASURES AND RESOLUTIONS

viii)	TAUTION	er Abbreviated title	In force	History
		Application of VMS in the CDS (Resolution)	x	*2000(R16/XIX)in force as 16/XIX
		Use of VMS and other measures for the verification of CDS data for areas outside the Convention Area (Resolution)	X	*2001(R17/XX)in force as 17/XX
		Implementation of the E-CDS (Resolution)		*2004(R21/XXIII)lapsed in 2009
-	10-06	Scheme to promote compliance by Contracting Party vessels	Х	*20022004200520062008in force as 10-06(2008)
-	10-07	Scheme to promote compliance by non-Contracting Party vessels	Х	*1997(118/XVI)1998(118/XVII)2001(118/XX)20022003200520062008 2009in force as 10-07(2009)
		Flagging and licensing of non-Contracting Party vessels (Resolution)		*2000(R13/XIX)lapsed in 2002
		Combatting IUU fishing by non-Contracting Party vessels (Resolution)	X	*2006(R25/XXV)in force as 25/XXV
1	10-08	Scheme to promote compliance by Contracting Party nationals	Х	*20062009in force as 10-08(2009)
-	10-09	Notification system for transhipments	Х	*200820092011in force as 10-09(2011)
1	10-10	Compliance evaluation	X	*201220142015in force as 10-10(2015)
		Tariff classification for Euphausia superba (Resolution)	X	*2008(R27/XXVII)in force as 27/XXVII
		<b>GENERAL FISHERY MATTERS</b>		
		Notifications		
7	21-01	Notification for new fisheries	Х	*1991(31/X)20022006200820092010in force as 21-01(2010)
2	21-02	Notification for exploratory fisheries	X	*1993(65/XII)2002200420052006200920102011201220132015 in force as 21-02(2015)
2	21-03	Notification for krill fisheries	X	*2006200720082009201020112012201320142015in force as 21-03(2015)
		Gear Regulation		
7	22-01	Regulation on mesh size measurement	Х	*1986(4/V**)in force as 22-01(1986)
7	22-02	Mesh size	Х	*1984(2/III**)in force as 22-02(1984)
7	22-03	Mesh size for Champsocephalus gunnari	Х	*1990(19/IX**)in force as 22-03(1990)
7	22-04	Prohibition of deep-sea gillnetting	X	*20062010in force as 22-04(2010)
		Prohibition of large-scale pelagic driftnet fishing (Resolution)	Х	*1990(R7/IX)in force as 7/IX
7	22-05	Restriction on bottom trawling in high-seas areas	X	*20062008in force as 22-05(2008)
7	22-06	Bottom fishing in the Convention Area	Х	*200720082009201020122015in force as 22-06(2015)
7	22-07	Bottom fishing activities subject to CM 22-06	Х	*2008200920102013in force as 22-07(2013)
2	22-08	Prohibition on fishing in depths shallower than 550 m	Х	*2009in force as 22-08(2009)

Number	r Abbreviated title	In force	History
22-09	Protection of registered VMEs in areas open to bottom fishing	X	*20112012in force as 22-09(2012)
	Data Reporting		
23-01	Five-day catch and effort reporting	X	*1991(36/X) *1992(51/XI)1993(51/XII)2000(51/XIX**)200320042005in force as 23-01(2005)
23-02	Ten-day catch and effort reporting	Х	*1992(61/XI)1993(61/XII**)in force as 23-02(1993)
23-03	Monthly catch and effort reporting	X	*1991(40/X**)in force as 23-03(1991)
23-04	Fine-scale catch and effort data	X	*1989(17/VIII) *1990(25/IX) *1992(52/XI)lapsed in 1996 *1996(117/XV) *1997(122/XVI)2000(122/XIX**)in force as 23-04(2000)
23-05	Fine-scale biological data	X	*1992(52/XI)lapsed in 1996
	Fine-scale data for Champsocephalus gunnari		*1987(9/VI)lapsed in 1989 *1995(98/XIV)
	Fine-scale data for Dissostichus eleginoides		*1990(26/IX) *1991(37/X) *1992(56/XI) *1993(71/XII) *1994(81/XIII) *1995(94/XIV)
	Fine-scale data for <i>Electrona carlsbergi</i>		*1991(39/X) *1992(54/XI)lapsed in 1995
23-06	Data reporting for krill fisheries	X	*2002200420052007200920102012in force as 23-06(2012)
23-07	Daily catch and effort reporting	Х	*200920102012in force as 23-07(2012)
	Research and Experiments		
	International Polar Year (Resolution)		*2007(R26/XXVI)lapsed in 2009
	Climate change (Resolution)	X	*2009(R30/XXVIII)in force as 30/XXVIII
	Best available science (Resolution)	X	*2009(R31/XXVIII)in force as 31/XXVIII
24-01	Application of measures to research	X	*1992(47/XI) *1993(64/XII)2000(64/XIX)20022003200520082009 2010201120122013in force as 24-01(2013)
	Application of measures to research (Resolution)		*1992(R9/XI)
24-02	Longline weighting for seabird conservation	Х	*2001(216/XX)200220032004200520082014in force as 24-02(2014)
24-03	Experimental integrated line-weighting trials		*2003
	Minimisation of Incidental Mortality		
	International action to reduce the mortality of seabirds arising from fishing (Resolution)	X	*2004(R22/XXIII)2006(R22/XXV)in force as 22/XXV
25-01	Regulation of the use and disposal of plastic packaging bands		*1993(63/XII)1996(63/XV**)lapsed in 2006
25-02	Minimisation of the incidental mortality of seabirds in the course of longlining	X	*1991(29/X)1992(29/XI)1993(29/XII)1994(29/XIII)1995(29/XIV) 1996(29/XV)1997(29/XVI)2000(29/XIX)20022003200520072008 2009201220142015in force as 25-02(2015)

Number	r Abbreviated title	In force	History
	Minimisation of the incidental mortality of seabirds in the course of longlining (Resolution)		*1989(R5/VIII)
25-03	Minimisation of the incidental mortality of seabirds and marine mammals in the course of trawling	Х	*1991(30/X)lapsed in 1999 *1999(173/XVIII**)200320092011in force as 25-03(2011)
	Environmental Protection		
26-01	Ballast water exchange (Resolution) General environmental protection during fishing	××	*2008(R28/XXVII)in force as 28/XXVII *2006200820092015in force as 26-01(2015)
	FISHERY REGULATIONS		
	General Measures		
	Ice-strengthening standards for fishing vessels (Resolution)	X	*2003(R20/XXII)in force as 20/XXII
	Safety on board vessels fishing (Resolution)	Х	*2004(R23/XXIII)in force as 23/XXIII
	Ratification of the Salvage Convention (Resolution)	Х	*2009(R29/XXVIII)in force as 29/XXVIII
	Provision of vessel information to Maritime Rescue Coordination Centres (Resolution)	X	*2011(R33/XXX)in force as 33/XXX
	Enhancing the safety of fishing vessels (Resolution)	Х	*2011(R34/XXX)2012(R34/XXXI)in force as 34/XXXI
31-01	Regulation of fishing around South Georgia (Subarea 48.3)	Х	*1986(7/V**)in force as 31-01(1986)
31-02	General measure for the closure of all fisheries	Х	*2007in force as 31-02 (2007)
	Fishing Seasons, Closed Areas and Prohibition of Fishing		
32-01	Fishing seasons	X	*2001(217/XX**)in force as 32-01(2001)
	Closure adjacent to South Georgia		*1984(1/III)lapsed in 1989 *1989(15/VIII) *1990(21/IX)
	Prohibition of directed fishery on <i>Notothenia rossii</i> in Subarea 58.5 (Resolution)		*1985(R3/IV)lapsed in 1987
32-02	Prohibition of directed fishing	Х	2012(72/XVIII**)in force as 32-02(2012)
	Prohibition of directed fishing for finfish in Subarea 48.1		*1990(27/IX) *1991(41/X) *1992(58/XI) *1993(72/XII)1997(72/XVI)1998(72/XVII**)consolidated in 2012
32-03	Prohibition of directed fishing for finfish in Subarea 48.2		*1990(27/IX) *1991(42/X) *1992(57/XI) *1993(73/XII)1997(73/XVI)1998(73/XVII**)lapsed in 2012
32-04	Prohibition of directed fishery on Notothenia rossii in Subarea 48.1		*1986(5/V**)lapsed in 2012
	Prohibition of directed fishery on <i>Notothenia rossii</i> in		*1985(R2/IV) *1986(R4/V)

Number	Abbreviated title	In force	History
	Prohibition of directed fishery on <i>Gobionotothen gibberifrons</i> in Subarea 48.1 (Resolution)		*1989(R6/VIII)
32-05	Prohibition of directed fishery on <i>Notothenia rossii</i> in Subarea 48.2		*1986(6/V**)lapsed in 2012
	Prohibition of directed fishery on <i>Notothenia rossii</i> in Subarea 48.2 (Resolution)		*1985(R2/IV) *1986(R4/V)
	Prohibition of directed fishery on <i>Gobionotothen gibberifrons</i> in Subarea 48.2 (Resolution)		*1989(R6/VIII)
32-06	Prohibition of directed fishery on <i>Notothenia rossii</i> in Subarea 48.3		*1985(3/IV**)lapsed in 2012
	Prohibition of directed fishing for <i>Champsocephalus gunnari</i> in Subarea 48.3		*1987(10/VI)
	Prohibition of directed fishery on <i>Notothenia rossii</i> in Subarea 48.3 (Resolution)		*1985(R1/IV)
32-07	Prohibition of directed fishery on <i>Gobionotothen gibberifrons</i> , <i>Chaenocephalus aceratus</i> , <i>Pseudochaenichthys georgianus</i> , <i>Lepidonotothen squamifrons</i> and <i>Patagonotothen guntheri</i> in Subarea 48.3		*1989(14/VIII) *1990(22/IX) *1991(34/X) *1992(48/XI)lapsed in 1994 *1994(76/XIII)lapsed in 1996 *1996(100/XV) *1997(127/XVI) *1998(152/XVII) *1999(171/XVIII**)lapsed in 2012
	Prohibition of directed fishery on <i>Patagonotothen guntheri</i> in Subarea 48.3		*1990(23/IX)
32-08	Prohibition of directed fishing for <i>Lepidonotothen squamifrons</i> in Division 58.4.4		*1991(43/X) *1997(129/XVI**)lapsed in 2012
32-09	Prohibition of directed fishing for <i>Dissostichus</i> spp. except in accordance with specific conservation measures	×	*1997(120/XVI) *1998(149/XVII) *1999(172/XVIII) *2000(193/XIX) *2001(218/XX) *2002 *2003 *2004 *2005 *2006 *2007 *2008 *2009 *2010 *2011 *2012 *2013 *2014 *2015in force as 32-09(2015)
	Prohibition of directed fishing for Dissostichus spp.		*2000(192/XIX)
32-10	Prohibition of directed fishing for <i>Dissostichus</i> spp. in Division 58.4.4 outside EEZ		*2002lapsed in 2012
32-11	Prohibition of directed fishing for <i>Dissostichus eleginoides</i> in Subarea 58.6 outside EEZs		*2002lapsed in 2012
32-12	Prohibition of directed fishing for <i>Dissostichus eleginoides</i> in Subarea 58.7 outside EEZ		*1998(160/XVII**)lapsed in 2012
32-13	Prohibition of directed fishing for <i>Dissostichus eleginoides</i> in Division 58.5.1 outside EEZ		*2003lapsed in 2012

Number	ber Abbreviated title	In force	History
32-14	Prohibition of directed fishing for <i>Dissostichus eleginoides</i> in Division 58.5.2 east of 79°20'E and outside EEZ		*2003lapsed in 2012
32-15	Prohibition of directed fishing for <i>Dissostichus</i> spp. in Subarea 88.2 north of 65°S		*2003lapsed in 2012
32-16	5 Prohibition of directed fishing for <i>Dissostichus</i> spp. in Subarea 88.3		*2003lapsed in 2012
32-17	7 Prohibition of directed fishing for <i>Electrona carlsbergi</i> in Subarea 48.3		*2003lapsed in 2012
32-18	8 Prohibition of directed fishing for sharks By-Catch Limits	X	*2006in force as 32-18(2006)
33-01	Limitation of the by-catch of Gobionotothen gibberiffons, Chaenocephalus aceratus, Pseudochaenichthys georgianus, Notothenia rossii and Lepidonotothen squamifrons in Subarea 48.3	X	*1992(50/XI) *1993(68/XII) *1994(85/XIII) *1995(95/XIV**)in force as 33-01(1995)
	Limitation of the by-catch of <i>Notothenia rossii</i> in Subarea 48.3 (Resolution)		*1985(R1/IV)
	Limitation of the by-catch of <i>Notothenia rossii</i> in Subareas 48.1 and 48.2 (Resolution)		*1985(R2/IV) *1986(R4/V)
	Limitation of the by-catch of <i>Gobionotothen</i> gibberifrons in Subareas 48.1 and 48.2 (Resolution)		*1989(R6/VIII)
33-02	2 Limitation of by-catch in Division 58.5.2	X	*1997(132/XVI) *1998(157/XVII) *1999(178/XVIII) *2000(198/XIX) *2001(224/XX) *2002 *2003 *2004 *2005 *2006 *2007 *2008 *2009 *2010 *2011 *2012 *2013 *2014 *2015in force as 33-02(2015)
33-03	3 Limitation of by-catch in new and exploratory fisheries	X	*2000(201/XIX) *2001(228/XX) *2002 *2003 *2004 *2005 *2006 *2007 *2008 *2009 *2010 *2011 *2012 *2013 *2014 *2015in force as 33-03(2015)
	Toothfish		
41-01	l General measures for exploratory fisheries for Dissostichus spp.	X	*1996(112/XV) *1997(133/XVI) *1998(161/XVII) *1999(182/XVIII) *2000(200/XIX) *2001(227/XX) *2002 *2003 *2004 *2005 *2006 *2007 *2008 *2009 *2010 *2011 *2012 *2013 *2014 *2015in force as 41-01(2015)
	Limits on the fishery for <i>Dissostichus</i> spp. in Subarea 48.1 Limits on the fishery for <i>Dissostichus</i> spp. in Subarea 48.2 Limits on the fishery for <i>Dissostichus</i> spp. in Division 58.4.1		*1997(134/XVI) *1997(135/XVI) *1998(166/XVII) *1999(185/XVIII)

Number	sr Abbreviated title	In force	History
	Limits on the fishery for Dissostichus spp. in Division 58.4.4		*1996(116/XV) *1997(138/XVI) *1998(164/XVII) *1999(188/XVIII) *2000(208/XIX) *2001(233/XX)
	Limits on the fishery for <i>Dissostichus</i> spp. in Subarea 88.3		*1997(140/XVI)
	Limits on the fishery for <i>Dissostichus eleginoides</i> in Subarea 58.6		*1996(116/XV) *1997(141/XVI) *1998(168/XVII) *1999(189/XVIII) *2000(209/XIX) *2001(234/XX)
	Limits on the fishery for <i>Dissostichus eleginoides</i> in Subarea 58.7		*1996(116/XV) *1997(142/XVI)
41-02	Limits on the fishery for <i>Dissostichus eleginoides</i> in Subarea 48.3	×	*1990(24/IX) *1991(35/X) *1992(55/XI) *1993(69/XII) *1994(80/XIII) *1995(93/XIV) *1996(102/XV) *1997(124/XVI) *1998(154/XVII) *1999(179/XVIII) *2000(196/XIX) *2001(221/XX) *2002 *2003 *2004 *2005 *2006 *20072008 *2009lapsed in 2011 *2011lapsed in 2013 *20132014 *2015in force as 41-02(2015)
41-03	Catch limit on <i>Dissostichus eleginoides</i> and <i>Dissostichus</i> <i>mawsoni</i> in Subarea 48.4	×	*1992(44/XI) *1993(70/XII) *1994(77/XIII) *1995(92/XIV) *1996(101/XV) *1997(128/XVI) *1998(156/XVII) *1999(180/XVIII**)lapsed in 2005 *20052006lapsed in 2008 *2008 *2009 *2010 *2011 *2012 *2013 *2014 *2015in force as 41-03(2015)
41-04	Limits on the fishery for <i>Dissostichus</i> spp. in Subarea 48.6	×	*1996(114/XV) *1997(136/XVI) *1998(162/XVII) *1999(184/XVIII) *2000(202/XIX) *2001(229/XX) *2002 *2003 *2004 *2005 *2006 *2007 *2008 *2009 *2010 *2011 *2012 *2013 *2014 *2015in force as 41-04(2015)
41-05	Limits on the fishery for <i>Dissostichus</i> spp. in Division 58.4.2	×	*1999(186/XVIII) *2000(207/XIX) *2001(230/XX) *2002 *2003 *2004 *2005 *2006 *2007 *2008 *2009 *2010 *2011 *2012 *2013 *2014 *2015in force as 41-05(2015)
41-06	Limits on the fishery for Dissostichus spp. in Division 58.4.3a	X	*1996(113/XV) *2003 *2004 *2005 *2006 *2007 *2008 *2009 *2010 *2011 *2012 *2013 *2014 *2015in force as 41-06(2015)
	CM 41-06 (longline only)		*1997(137/XVI) *1998(163/XVII) *1999(187/XVIII) *2000(206/XIX) *2001(231/XX) *2002
	CM 41-06 (trawl only)		*1995(88/XIV) *1997(144/XVI) *1998(167/XVII) *1999(185/XVIII) *2000(205/XIX)
41-07	Limits on the fishery for <i>Dissostichus</i> spp. in Division 58.4.3b	Х	*1996(113/XV) *2003 *2004 *2005 *2006 *2007 *2008 *2009 *2010 *2011 *2012 *2013 *2014 *2015in force as 41-07(2015)
	CM 41-07 (longline only)		*1997(137/XVI) *1998(163/XVII) *1999(187/XVIII) *2000(204/XIX) *2001(232/XX) *2002
	CM 41-07 (trawl only)		*1995(88/XIV) *1997(144/XVI) *1998(167/XVII) *1999(185/XVIII) *2000(203/XIX)

Number	r Abbreviated title	In force	History
41-08	Limits on the fishery for <i>Dissostichus eleginoides</i> in Division 58.5.2	X	*1994(78/XIII)1995(78/XIV) *1996(109/XV) *1997(131/XVI) *1998(158/XVII) *1999(176/XVIII) *2000(197/XIX) *2001(222/XX) *2002 *2003 *2004 *2005 *2006 *20072008 *2009lapsed in 2011 *2011lapsed in 2013 *2013 *2014 *2015in force as 41-08(2015)
41-09	Limits on the fishery for <i>Dissostichus</i> spp. in Subarea 88.1	X	*1996(115/XV) *1997(143/XVI) *1998(169/XVII) *1999(190/XVIII) *2000(210/XIX) *2001(235/XX) *2002 *2003 *2004 *2005 *2006 *2007 *2008 *2009 *2010 *2011 *2012 *2013 *2014 *2015in force as 41-09(2015)
41-10	Limits on the fishery for <i>Dissostichus</i> spp. in Subarea 88.2	×	*1996(115/XV) *1997(139/XVI) *1999(191/XVIII) *2000(211/XIX) *2001(236/XX) *2002 *2003 *2004 *2005 *2006 *2007 *2008 *2009 *2010 *2011 *2012 *2013 *20142015in force as 41-10(2015)
41-11	Limits on the fishery for <i>Dissostichus</i> spp. in Division 58.4.1	X	*2003 *2004 *2005 *2006 *2007 *2008 *2009 *2010 *2011 *2012 *2013 *2014 *2015in force as 41-11(2015)
	Icensh		
42-01	Limits on the fishery for <i>Champsocephalus gunnari</i> in Subarea 48.3	×	*1987(8/VI) *1988(11/VII) *1989(13/VIII) *1990(20/IX) *1991(33/X) *1992(49/XI) *1993(66/XII) *1994(86/XIII) *1995(97/XIV) *1996(107/XV) *1997(123/XVI) *1998(153/XVII) *1999(175/XVIII) *2000(194/XIX) *2001(219/XX) *2002 *2003 *2004 *2005 *2006 *2007 *2008 *2009 *2010 *2011 *2012 *2013 *2014 *2015in force as 42-01(2015)
42-02	Limits on the fishery for <i>Champsocephalus gunnari</i> in Division 58.5.2	X	*1994(78/XIII)1995(78/XIV) *1996(110/XV) *1997(130/XVI) *1998(159/XVII) *1999(177/XVIII) *2000(195/XIX) *2001(220/XX) *2002 *2003 *2004 *2005 *2006 *2007 *2008 *2009 *2010 *2011 *2012 *2013 *2014 *2015in force as 42-02(2015)
	Other Finfish		
	Catch limitation on <i>Patagonotothen guntheri</i> in Subarea 48.3 Catch limitation on <i>Lepidonotothen squamifrons</i> in Division 58.4.4		*1988(12/VII) *1989(16/VIII) *1990(28/IX) *1992(59/XI)lapsed in 1994 *1994(87/XIII)lapsed in 1996 *1996(105/XV)
	Limits of the fishery for deep-water species in Division 58.5.2		*1995(89/XIV) *1996(111/XV)
	Limits of the fishery for Macrourus spp. Division 58.4.2		*2001(230/XX)
43-01	Precautionary catch limit for <i>Electrona carlsbergi</i> in Subarea 48.3		*1991(38/X) *1992(53/XI) *1993(67/XII) *1994(84/XIII) *1995(96/XIV) *1996(103/XV) *1997(125/XVI) *1998(155/XVII) *1999(174/XVIII) *2000(199/XIX) *2001(223/XX) *2002
43-02	Limits on the fishery for Macrourus spp. in Division 58.4.3a		*2003
43-03	Limits on the fishery for Macrourus spp. in Division 58.4.3b		*2003

Number	r Abbreviated title	In force	History
43-04	Limits on the fishery for Chaenodraco wilsoni, Lepidonotothen kempi, Trematomus eulepidotus and Pleuragramma antarcticum in Division 58.4.2		*1999(186/XVIII) *2000(212/XIX) *2001(237/XX) *2003
	Krill		
51-01	Limits of the fishery for <i>Euphausia superba</i> in Subareas 48.1, 48.2, 48.3 and 48.4	×	*1991(32/X)2000(32/XIX)20022006200720082010in force as 51-01(2010)
	Allocation of precautionary catch limit in Area 48		*1992(46/XI)lapsed in 1994
51-02	Limits of the fishery for Euphausia superba in Division 58.4.1	Х	*1996(106/XV)2000(106/XIX)200220062008in force as 51-02(2008)
51-03	Limits of the fishery for Euphausia superba in Division 58.4.2	X	*1992(45/XI)1995(45/XIV)2001(45/XX)2002200620072008in force as 51-03(2008)
51-04	General measures for exploratory fisheries for Euphausia superba	×	*2008 *2009 *2010 *2011 *2012 *2103 *2014 *2015in force as 51-04(2015)
51-05	Limits of the fishery for Euphausia superba in Subarea 48.6		*2008 *2009
51-06	General measure for scientific observation in fisheries for <i>Euphausia superba</i>	X	*2009201020112012lapsed in 2014 *2014in force as 51-06(2014)
51-07	Distribution of the trigger limit in the fishery for <i>Euphausia</i> superba in Subareas 48.1, 48.2, 48.3 and 48.4	X	*20092011lapsed in 2014   *2014in force as 51-07(2014)
	Crab		
52-01	Limits on the fishery for crab in Subarea 48.3		*1992(60/XI) *1993(74/XII) *1994(79/XIII) *1995(91/XIV) *1996(104/XV) *1997(126/XVI) *1998(151/XVII) *1999(181/XVIII) *2000(215/XIX) *2001(225/XX) *2002 *2003 *2004 *2005 *2006 *2007 *2008 *2009 *2010
	Experimental harvest regime for the crab fishery in Subarea 48.3		*1993(75/XII**)lapsed in 1995 *1995(90/XIV**)1996(90/XV**)lapsed in 1998 *1998(150/XVII**)1999(150/XVIII**) *2000(214/XIX**) *2001(226/XX**) *2002(was 52-02) *2003(was 52-02) *2004(was 52-02) *2005(was 52-02) *2006(was 52-02) *2007(was 52-02)
52-02	Limits on the fishery for crab in Subarea 48.2		*2008 *2009
52-03	Limits on the fishery for crab in Subarea 48.4 Squid		*2008 *2009
61-01	Limits on the fishery for Martialia hyadesi in Subarea 48.3		*1996(99/XV) *1997(145/XVI) *1998(165/XVII) *1999(183/XVIII) *2000(213/XIX) *2001(238/XX) *2002 *2003 *2004 *2005 *2006 *2007 *2008

Number Abbreviated title	In force	History
PROTECTED AREAS		
91-01 Procedure for according protection to CEMP sites	X	*1990(18/IX)1994(18/XIII)2000(18/XIX**)2004in force as 91-01(2004)
91-02 Specially managed and protected areas	Х	*2012in force as 91-02(2012)
Protection of the Cape Shirreff CEMP site (Resolution)		*1993(R11/XII)1994(R11/XIII)
Protection of the Cape Shirreff CEMP site		*1994(82/XIII)2000(82/XIX**)2004lapsed in 2009
91-03 Protection of the South Orkney Islands southern shelf	Х	*2009in force as 91-03(2009)
Protection of the Seals Islands CEMP site (Resolution)		*1991(R8/X)
Protection of the Seals Islands CEMP site		*1992(62/XI)2000(62/XIX**)2004lapsed in 2007
91-04 General framework for the establishment of MPAs	Х	*2011in force as 91-04(2011)

(xxxvi)

Meeting	Year		Number of	Conservation	Measures	
CCAMLR		Lapsed*	Carried	Revised	New	In Force
Ι	1982	0	0	0	0	0
II	1983	0	0	0	0	0
III	1984	0	0	0	2	2
IV	1985	0	2	0	1	3
V	1986	0	3	0	4	7
VI	1987	0	7	0	3	10
VII	1988	2	8	0	3 2	10
VIII	1989	4	6	0	5	11
IX	1990	5	6	0	11	17
Х	1991	9	8	0	15	23
XI	1992	10	12	1	19	32
XII	1993	10	19	3	13	35
XIII	1994	10	23	2	11	36
XIV	1995	9	24	3	11	38
XV	1996	13	22	3	18	43
XVI	1997	17	23	3	28	54
XVII	1998	24	26	4	24	54
XVIII	1999	20	32	2	22	56
XIX	2000	19	25	12	24	61
XX	2001	24	32	5	23	60
XXI	2002	21	27	12	22	61
XXII	2003	18	36	7	27	70
XXIII	2004	22	37	11	18	66
XXIV	2005	19	36	11	19	66
XXV	2006	19	36	11	24	71
XXVI	2007	19	45	7	20	72
XXVII	2008	17	37	18	22	77
XXVIII	2009	23	39	15	26	80
XXIX	2010	19	48	13	16	77
XXX	2011	18	50	9	19	78
XXXI	2012	29	37	12	17	66
XXXII	2013	17	41	8	17	66
XXXIII	2014	18	40	8	18	66
XXXIV	2015	16	39	11	16	66
Total number of measures adopted by CCAMLR517						

\* Including rescinded

<b>CONSERVATION MEASURE 10-01 (2014)</b> <sup>1</sup>	Species	all
Marking of fishing vessels and fishing gear	Area	all
The hing of fishing ressels and fishing gear	Season	all
	Gear	all

The Commission hereby adopts the following conservation measure in accordance with Article IX of the Convention:

## Vessel markings

- 1. All Contracting Parties shall ensure that their fishing vessels licensed<sup>2</sup> in accordance with Conservation Measure 10-02 to operate in the Convention Area are marked in such a way that they can be readily identified, with markings prominently displayed at all times. Specifically:
  - the vessel's name and International Radio Call Sign (IRCS) shall be marked on the vessel's side or superstructure, port and starboard; fixtures inclined at an angle to the vessel's side or superstructure would be considered as suitable provided that the angle of inclination would not prevent sighting of the sign from another vessel or from the air;
  - (ii) in addition, the vessel's IRCS shall be marked on a deck<sup>3</sup>. Should an awning or other temporary cover be placed so as to obscure the mark on a deck, the awning or cover shall also be marked. These marks should be placed athwartships with the top of the numbers or letters towards the bow.
- 2. The marks shall:
  - (i) be placed as high as possible above the waterline on both sides (such parts of the hull as the bow and the stern shall be avoided);
  - (ii) be so placed that they are not obscured by the fishing gear whether it is stowed or in use;
  - (iii) be clear of flow from scuppers or overboard discharges including areas which might be prone to damage or discolouration from the catch of certain types of species;
  - (iv) not extend below the waterline.
- 3. Boats, skiffs and craft carried by the vessel for fishing operations shall bear the same mark as the vessel concerned.
- 4. The vessel markings required under paragraph 2 must meet the technical specifications outlined in Annex 10-01/A.

Marker buoys and similar objects

- 5. Marker buoys and similar objects floating on the surface and intended to indicate the location of fixed or set fishing gear shall be clearly marked at all times with the letter(s) and/or numbers of the vessels to which they belong.
  - <sup>1</sup> Except for waters adjacent to Kerguelen and Crozet Islands
  - <sup>2</sup> Includes permitted
  - <sup>3</sup> A deck is any surface lying in the horizontal plane, including the top of the wheelhouse.

## ANNEX 10-01/A

# **TECHNICAL SPECIFICATIONS**

- 1. Specifications of letters and numbers
  - (i) block lettering and numbering shall be used throughout;
  - (ii) the width of the letters and numbers shall be in proportion to the height as referred to in paragraph 1(iii) of this annex;
  - (iii) the height (h) of the letters and numbers shall be:
    - (a) a minimum of 1 metre for the IRCS, to be placed on the hull, superstructure and/or inclined surfaces; and
    - (b) for marks to be placed on deck: the height shall not be less than 0.3 metre.
  - (iv) the length of the hyphen shall be half the height of the letters and numbers;
  - (v) the width of the stroke for all letters, numbers and the hyphen shall be h/6;
  - (vi) spacing:
    - (a) the space between letters and/or numbers shall not exceed h/4 nor be less than h/6;
    - (b) the space between adjacent letters having sloping sides (e.g. A V) shall not exceed h/8 nor be less than h/10.

## 2. Painting

- (i) the marks shall be:
  - (a) white on a black background;
  - (b) black on a white background; or
  - (c) any colour that contrasts with the background so that the markings are clearly visible.

- (ii) the background shall extend to provide a border around the mark of not less than h/6;
- (iii) good quality marine paints to be used throughout;
- (iv) the use of retro-reflective or heat-generating substances shall be accepted, provided that the mark meets the requirements of these technical specifications;
- (v) the marks and the background shall be maintained in good condition at all times.

# CONSERVATION MEASURE 10-02 (2015)<sup>1,2</sup> Licensing and inspection obligations of Contracting Parties with regard to their flag vessels operating in the Convention Area

Species	all
Area	all
Season	all
Gear	all

- 1. Each Contracting Party shall prohibit fishing by its flag vessels in the Convention Area except pursuant to a licence<sup>3</sup> that the Contracting Party has issued setting forth the specific areas, species and time periods for which such fishing is authorised and all other specific conditions to which the fishing is subject to give effect to CCAMLR conservation measures and requirements under the Convention.
- 2. A Contracting Party may only issue such a licence to fish in the Convention Area to a vessel flying its flag, if the vessel has an IMO number and if the Contracting Party is satisfied of the vessel's ability to exercise its responsibilities under the Convention and its conservation measures, by requiring from the vessel, *inter alia*, the following:
  - (i) timely notification by the vessel to its Flag State of exit from and entry into any port;
  - (ii) notification by the vessel to its Flag State of entry into the Convention Area and movement between areas, subareas/divisions;
  - (iii) reporting by the vessel of catch data in accordance with CCAMLR requirements;
  - (iv) reporting, where possible, as set out in Annex 10-02/A by the vessel of sightings of fishing vessels<sup>4</sup> in the Convention Area;
  - (v) operation of a VMS system on board the vessel in accordance with Conservation Measure 10-04;
  - (vi) noting the International Management Code for the Safe Operation of Ships and for Pollution Prevention (International Safety Management Code), from 1 December 2009:
    - (a) adequate communication equipment (including MF/HF radio and carriage of at least one 406MHz EPIRB) and trained operators on board. Wherever possible, vessels should be fitted with Global Maritime Distress and Safety System (GMDSS) equipment;
    - (b) sufficient immersion survival suits for all on board;

- (c) adequate arrangements to handle medical emergencies that may arise in the course of the voyage;
- (d) reserves of food, fresh water, fuel and spare parts for critical equipment to provide for unforeseen delays and besetment;
- (e) an approved<sup>5</sup> Shipboard Oil Pollution Emergency Plan (SOPEP) outlining marine pollution mitigation arrangements (including insurance) in the event of a fuel or waste spill.
- 3. Each Contracting Party shall provide to the Secretariat within seven days of the issuance of each licence and prior to the vessel fishing in the Convention Area, the following information about licences issued:
  - (i) name of fishing vessel (any previous names if known)<sup>6</sup>, registration number<sup>7</sup>, IMO number, external markings and port of registry;
  - (ii) the nature of the authorisation to fish granted by the Flag State, specifying the date issued, time periods authorised for fishing (start and end dates), area(s), subareas or divisions of fishing, species targeted and gear used;
  - (iii) previous flag (if any)<sup>6</sup>;
  - (iv) international radio call sign;
  - (v) vessel communication types and numbers (e.g. INMARSAT A, B and C numbers);
  - (vi) name and address of vessel's owner(s), and any beneficial owner(s) if known;
  - (vii) name and address of licence owner (if different from vessel owner(s));
  - (viii) type of vessel;
  - (ix) where and when built;
  - (x) length (m);
  - (xi) high-resolution colour photographs of the vessel of appropriate brightness and contrast<sup>8</sup> which shall consist of:
    - one photograph not smaller than 12 x 7 cm showing the starboard side of the vessel displaying its full overall length and complete structural features;
    - one photograph not smaller than 12 x 7 cm showing the port side of the vessel displaying its full overall length and complete structural features;
    - one photograph not smaller than 12 x 7 cm showing the stern taken directly from astern;

- (xii) in accordance with paragraph 13 of Conservation Measure 10-04, Annex 10-04/C, details of the implementation of the tamper-proof requirements for all Automatic Location Communicators (ALCs) installed on board the vessel.
- 4. Each Contracting Party shall, to the extent practicable, also provide to the Secretariat at the same time as submitting information in accordance with paragraph 3, the following additional information in respect to each fishing vessel licensed:
  - (i) name and address of operator, if different from vessel owners;
  - (ii) names and nationality of master and, where relevant, of fishing master;
  - (iii) type of fishing method or methods;
  - (iv) beam (m);
  - (v) gross registered tonnage;
  - (vi) normal crew complement;
  - (vii) power of main engine or engines (kW);
  - (viii) carrying capacity (tonnes), number of fish holds and their capacity (m<sup>3</sup>);
  - (ix) details of ice classification (if any);
  - (x) any other information in respect of each licensed vessel they consider appropriate for the purposes of the implementation of the conservation measures adopted by the Commission.
- 5. Contracting Parties shall communicate without delay to the Secretariat any change to any of the information submitted in accordance with paragraphs 3 and 4.
- 6. The Executive Secretary shall place a list of licensed vessels on the public section of the CCAMLR website.
- 7. The licence, or an authorised copy of the licence, must be carried by the fishing vessel and must be available for inspection at any time by a designated CCAMLR inspector in the Convention Area.
- 8. Each Contracting Party shall verify, through inspections of all of its fishing vessels at the Party's departure and arrival ports, and where appropriate, in its Exclusive Economic Zone, its compliance with the conditions of the licence as described in paragraph 1 and with the CCAMLR conservation measures. In the event that there is evidence that the vessel has not fished in accordance with the conditions of its licence, the Contracting Party shall investigate the infringement and, if necessary, apply appropriate sanctions in accordance with its national legislation.
- 9. Each Contracting Party shall conduct an investigation into every very serious marine casualty in the CAMLR Convention Area involving a fishing vessel flying its flag. For the purposes of this conservation measure, a 'very serious marine casualty' means a

marine casualty involving the total loss of the fishing vessel, loss of life, severe damage to the marine environment<sup>9</sup>, serious injury to its own or another State's nationals, or serious damage<sup>10</sup> to its own or another State's vessels or installations. The Contracting Party shall forward its investigation report to the International Maritime Organization (IMO) and/or other relevant competent organisations, and also make available to CCAMLR Members a summary report of the findings and recommendations of relevance to CCAMLR. The Contracting Party shall notify CCAMLR of any findings made by the IMO and/or other organisations to which the investigation report was sent.

- <sup>1</sup> Except for waters adjacent to the Kerguelen and Crozet Islands
- <sup>2</sup> Except for waters adjacent to the Prince Edward Islands
- <sup>3</sup> Includes permit and authorisation.
- <sup>4</sup> Including support vessels such as reefer vessels.
- <sup>5</sup> Shipboard Oil Pollution Emergency Plan to be approved by the Maritime Safety Authority of the Flag State.
- <sup>6</sup> In respect of any vessel reflagged within the previous 12 months, any information on the details of the process of (reasons for) previous deregistration of the vessel from other registries, if known.
- <sup>7</sup> National registry number
- <sup>8</sup> All photographs shall be of sufficient quality to enable clear identification of the vessel.
- <sup>9</sup> For the purposes of this conservation measure, 'severe damage to the marine environment' refers to discharges of oil, hazardous substances, marine pollutants or noxious liquid substances (regardless of quantity) which produce a major deleterious effect upon the environment.
- <sup>10</sup> For the purposes of this conservation measure, 'serious damage' includes fire, explosion, collision, grounding, severe heavy weather or ice damage, hull cracking, severe structural damage, or breakdown necessitating towage or shore assistance.

ANNEX 10-02/A

# **REPORTING OF VESSEL SIGHTINGS**

- 1. In the event that the master of a licensed fishing vessel sights a fishing vessel<sup>4</sup> within the Convention Area, the master shall document as much information as possible on each such sighting, including:
  - (a) name and description of the vessel
  - (b) vessel call sign
  - (c) registration number and the Lloyds/IMO number of the vessel
  - (d) Flag State of the vessel
  - (e) photographs of the vessel to support the report
  - (f) any other relevant information regarding the observed activities of the sighted vessel.
- 2. The master shall forward a report containing the information referred to in paragraph 1 to their Flag State as soon as possible. The Flag State shall submit to the Secretariat any such reports that meet the criteria of paragraph 3 of Conservation Measure 10-06 or paragraph 8 of Conservation Measure 10-07.
- 3. The Secretariat shall use such reports for compiling estimates of IUU activities.

CONSERVATION MEASURE 10-03 (2015) <sup>1,2</sup>	Species	all
Port inspections of fishing vessels <sup>3</sup> carrying	Area	all
Antarctic marine living resources	Season	all
Antai cuc mai me nying resources	Gear	all

- 1. Contracting Parties shall undertake inspections of all fishing vessels carrying *Dissostichus* spp.<sup>4</sup> which enter their ports. The inspection shall be for the purpose of determining that if the vessel carried out harvesting activities in the Convention Area, these activities were carried out in accordance with CCAMLR conservation measures, and that if it intends to land or tranship *Dissostichus* spp., the catch to be unloaded or transhipped is accompanied by a *Dissostichus* catch document (DCD) required by Conservation Measure 10-05 and that the catch agrees with the information recorded on the document.
- 2. Contracting Parties shall inspect at least 50% of fishing vessels that enter their ports carrying species other than *Dissostichus* spp. that were harvested in the Convention Area and that have not been previously landed or transhipped at a port. The purpose of the inspection will be to determine whether harvesting activities in the Convention Area were carried out in accordance with CCAMLR conservation measures.
- 3. In determining which fishing vessels carrying species other than *Dissostichus* spp. to inspect pursuant to paragraph 2, Contracting Parties shall take into account:
  - (i) whether a vessel has previously been denied entry or use of a port in accordance with this or any other conservation measure;
  - (ii) requests from other Contracting Parties that a particular vessel be inspected; and
  - (iii) whether clear grounds exist for suspecting that a vessel has engaged in illegal, unreported and unregulated (IUU) fishing<sup>5</sup>, or fishing-related activities<sup>6</sup> in support of IUU fishing, including information derived from regional fisheries management organisations.
- 4. To facilitate the inspections referred to in paragraphs 1 and 2, Contracting Parties shall require vessels seeking entry to their ports to provide the information contained in the template in Annex 10-03/A and to convey a written declaration that they have not engaged in, or supported, IUU fishing in the Convention Area and have complied with relevant CCAMLR requirements. The Contracting Party shall require vessels seeking entry to their ports to provide the information contained in Annex 10-03/A at least 48 hours in advance to allow adequate time to examine the required information. Contracting Parties may designate ports to which fishing vessels may seek entry. Any such designations, and any subsequent changes, shall be notified to the Secretariat at least 30 days before they take effect. The Secretariat shall post information regarding designated ports on the CCAMLR website.
- 5. Inspections shall be carried out in accordance with international law, and shall be conducted within 48 hours of port entry and shall be carried out in an expeditious fashion. The inspection shall impose no undue burdens on the vessel or its crew and shall be guided by the relevant provisions of the CCAMLR System of Inspection. The collection of information during a port inspection shall be guided by the template provided in Annex 10-03/B.

- 6. Consistent with the provisions of Conservation Measures 10-06 and 10-07, except for the purposes of inspection, enforcement action or emergency, Contracting Parties shall take all necessary measures, subject to, and in accordance with, their applicable laws and regulations and international law, to deny port access to fishing vessels not entitled to fly their flag that:
  - (i) are included in a list of IUU vessels adopted by CCAMLR in accordance with Conservation Measure 10-06 or 10-07;
  - (ii) declare that they have been involved in IUU fishing; or
  - (iii) fail to make a declaration or provide advance notice as required under paragraph 4.

Contracting Parties shall inspect any such fishing vessels that are granted port access for the purposes of inspection, enforcement action or emergency or that enter port without authorisation.

- 7. In the event that there is evidence that the vessel has fished in contravention of CCAMLR conservation measures, in particular when the fishing vessel is included in a list of IUU vessels adopted by CCAMLR in accordance with Conservation Measure 10-06 or 10-07, the Contracting Party shall prohibit the vessel from landing or transhipping the catch, or take other monitoring, control, surveillance or enforcement action of equivalent or greater severity in accordance with international law. The Contracting Party shall inform the Flag State of the vessel of its inspection findings and shall cooperate with the Flag State in taking such appropriate action as is required to investigate the alleged infringement and, if necessary, apply appropriate sanctions in accordance with national legislation.
- 8. Contracting Parties shall provide the Secretariat with a report, including photographs and other supporting documentation as appropriate, on the outcome of each inspection conducted under this conservation measure within 30 days of the port inspection or as soon as possible where compliance issues have arisen<sup>7</sup>. The Secretariat shall promptly convey the report to the Flag State of the inspected vessel.
- 9. All port inspection reports shall consist of the completed template provided in Annex 10-03/A and, if it is determined that harvesting activities were conducted in the Convention Area, the port inspection report will include the completed template provided in Annex 10-03/B. The Secretariat shall promptly convey reports of any vessels denied port access or permission to land or tranship *Dissostichus* spp., or any other species harvested in the Convention Area, to all Contracting Parties and to any non-Contracting Party participating in the Catch Documentation Scheme for *Dissostichus* spp. (CDS) under Conservation Measure 10-05, Annex 10-05/C.

<sup>&</sup>lt;sup>1</sup> Except for waters adjacent to the Kerguelen and Crozet Islands

<sup>&</sup>lt;sup>2</sup> Except for waters adjacent to the Prince Edward Islands <sup>3</sup> Each the management of this experimentation measure (Sching

For the purposes of this conservation measure, 'fishing vessel' means any vessel of any size used for, equipped to be used for or intended for use for the purposes of fishing or fishing related activities, including support ships, fish-processing vessels, vessels engaged in transhipment and carrier vessels equipped for the transportation of fishery products except container vessels and excluding Members' marine science research vessels. In relation to only carrier vessels equipped for transportation of fishery products, Contracting Parties shall conduct a preliminary assessment of the relevant

documentation. If that assessment raises concerns regarding compliance with CCAMLR conservation measures, an inspection according to the provisions of this conservation measure shall be required.

- <sup>4</sup> Excluding by-catches of *Dissostichus* spp. by trawlers fishing outside the Convention Area. A by-catch shall be defined as no more than 5% of total catch of all species and no more than 50 tonnes for an entire fishing trip by a vessel.
- <sup>5</sup> For the purposes of this conservation measure, 'IUU fishing' refers to the activities described in paragraph 5 of Conservation Measure 10-06 and paragraph 9 of Conservation Measure 10-07.
- <sup>6</sup> For the purposes of this conservation measure, 'fishing-related activities' mean any operation in support of, or in preparation for, fishing, including the landing, packaging, processing, transhipping or transporting of fish that have not previously been landed at a port, as well as the provisioning of personnel, fuel, gear and other supplies at sea.
- <sup>7</sup> Contracting Parties may elect not to submit to the Secretariat reports of inspections of their vessels if they determine that all fishing activity occurred in waters under their jurisdiction.

# PART A: CCAMLR PORT INSPECTION REPORT Port entry information

	Master to complete (in advance)	Inspector comments (to be completed during or following inspection)
Intended port and State of call		
Estimated date and time of arrival		
Purpose (e.g. refuelling, unloading, transhipping)		
Port and date of last port call		
Name of the vessel		
Flag State and home port		
Type of vessel and fishing gear used		
International radio call sign		
Vessel contact information		
Ship's agent while in port (name and contact details)		
Vessel owner and owner address		
Beneficial owner and address		
Vessel operator and address		
Certificate of registry ID		
IMO ship ID, if available		
External ID, if available		

[	Master to	complete	Inspector comment
VMS	No		
	Yes: National		
	Yes: CCAMLR		
	Type:		
	Official seal number(s), if any:		
Vessel dimensions	Length (m)		
	Beam (m)		
	Draft (m)		
Vessel master name and nationality			
Fishing master name and nationality			
Relevant fishing authorisation	Identifier		
	Issued by		
	Validity		
	Fishing areas (CCAMLR subarea/ division)		
	Species		
	Gear		
If transhipped product on board, provide transhipment authorisation details and a list of all vessels toothfish and/or other species were received from, including IMO number(s) and DCD number(s), if applicable			

	Master to complete	Inspector comment
Total catch on board (kg)	Species (including by-catch)ProductCatch area (CCAMLR subarea/ division)Quantity	
Catch to be landed or transhipped (kg)	Quantity	
If landing or transhipping toothfish, provide DCD number and Flag State confirmation number and provide a copy of the DCD to the Port State Authority		
Relevant documentary or photographic evidence, if any (attach)		
Provision of written declarations (see below)		

# CCAMLR Illegal, Unreported, or Unregulated Fishing Declaration

Signed:	 	 	 	
Date:	 			

# **CCAMLR** Compliance Declaration

Signed: ......Date: .....

ANNEX 10-03/B

# PART B: CCAMLR PORT INSPECTION REPORT Results of CCAMLR port inspection

Vessel name	
Home port and Flag State of vessel	
Port and State of inspection	
Date and time of inspection	
Name of inspector(s)	
Inspecting authority	

# A. CONFIRMATION OF ADVANCE NOTIFICATION INFORMATION

Confirm information provided in advance notification. See Part A CCAMLR Port Inspection Report.

Ref.	Requirement	Detail/comment
CM 10-02	CCAMLR licence details	
	Licence number	
	Area of authorisation	
	Authorised species	
	Period of permit/ authorisation	
	Name of issuing authority	
	Country of issuing authority	
CM 10-04	Operational Vessel Monitoring System	
	Make	
	Model	
	Serial number	
	Tamper-proof official seals, if used, are in place	
	Time and position of inspection (lat/long)	

# **B.** COMPLIANCE WITH CCAMLR CONSERVATION MEASURES

Ref.	Requirement	Detail/comment
CM 10-05 (for toothfish	<b>CCAMLR Catch</b> <b>Document</b> (note: section D covers unloaded product)	
only)	Quantity (kg) of target and by-catch species and process state	
	Location(s), time(s) and date(s) of harvest	
	Valid DCD (Yes/No)	
	GRT and net RT tonnage	
	Conversion factor used to convert processed fish to whole weight	
Area	Fishing gear on board	
CMs	Longline: Type of system, e.g. Spanish, autoline	
	Longline length (m)	
	Length of branch lines (m)	
	Number of hooks	
	Spacing of branch lines	
	Type of bait	
	Other characteristics	
	Trawl gear: Net type (pelagic or bottom trawl)	
	Manufacturer or design reference	
	Single or double twine	
	Net material	
	Condition of net (rigging, wet/dry)	

Ref.	Requirement	Detail/comment
Area CMs	Trawl gear (continued) Mesh size (mm)	
	Other gear: General description	
CM 10-01	Vessel markings comply with the specifications and requirements set out in CM 10-01	
	Marker buoys and similar objects marked with the letter(s) and/or number(s) of the vessel to which they belong	
CM 24-02	Line sink rate trials Bottle tests or time- depth recorders used to monitor line sink rate?	
	System on board to weight lines, i.e. either weights to attach to lines or weight- integrated backbone?	
CM 25-02	Streamer line meets specifications	
CM 10-08	Crew details Names, nationalities and function (Attach copy of ship's crew list separately)	

# C. CATCH LANDED OR TRANSHIPPED IN PORT FROM VESSEL (if relevant):

Species	Code*	Declared weight (kg)	Verified weight (kg)	Difference (kg)	Destination

#### \* Product codes:

Description	CCAMLR code
Whole	WHO
Gutted	GUT
Head and tail removed	HAT
Mealed	MEA
Filleted	FLT
Headed and gutted	HAG
Headed, gutted and tail removed	HGT

# D. CATCH RETAINED ON BOARD (if relevant):

Species	Code*	Declared weight (kg)	Verified weight (kg)	Difference (kg)	Destination

# E. ADDITIONAL COMMENTS/INSTRUCTIONS/HIGHLIGHT AREAS OF NON-COMPLIANCE

Examination of logbook(s) and other documentation: Yes No Comments

Inspector's findings:

Master's statement:

# F. COMPLETION OF INSPECTION

Inspecting Officer	
Full name	Signature
Date	-

Acknowledgement and receipt of report

I, the undersigned, Master of the vessel....., hereby confirm that a copy of this report has been delivered to me on this date. My signature does not constitute acceptance of any part of the contents of the report.

Vessel Master	
Full name	Signature

Date.....

# CONSERVATION MEASURE 10-04 (2015) Automated satellite-linked Vessel Monitoring Systems (VMS)

Species	all
Area	all
Season	all
Gear	all

The Commission,

- <u>Recognising</u> that in order to promote the objectives of the Convention and further improve compliance with the relevant conservation measures,
- <u>Convinced</u> that illegal, unreported and unregulated (IUU) fishing compromises the objective of the Convention,

<u>Recalling</u> that Contracting Parties are required to cooperate in taking appropriate action to deter any fishing activities which are not consistent with the objective of the Convention,

<u>Mindful</u> of the rights and obligations of Flag States and Port States to promote the effectiveness of conservation measures,

Wanting to reinforce the conservation measures already adopted by the Commission,

<u>Recognising</u> the obligations and responsibilities of Contracting Parties under the Catch Documentation Scheme for *Dissostichus* spp. (CDS),

Recalling provisions as made under Article XXIV of the Convention,

<u>Committed</u> to take steps, consistent with international law, to identify the origins of *Dissostichus* spp. entering the markets of Contracting Parties and to determine whether *Dissostichus* spp. harvested in the Convention Area that is imported into their territories was caught in a manner consistent with CCAMLR conservation measures, hereby adopts the following conservation measure in accordance with Article IX of the Convention:

- 1. The following definitions apply to this conservation measure, including its annexes:
  - (i) Automatic location communicator (ALC<sup>1</sup>): means a satellite position transmitter that is capable of continuously, automatically and independently of any intervention of the vessel, transmitting the vessel monitoring system (VMS) data referred to in (v) hereunder.
  - (ii) Fisheries monitoring centre (FMC): means the government authority or agency of a Flag State responsible for managing VMS for its flagged fishing vessels.
  - (iii) Manual reporting: means the transmission via email or facsimile of the geographical position (latitude and longitude) of a fishing vessel when an ALC fails to transmit VMS data.
  - (iv) VMS: means a satellite-based monitoring system which, at regular intervals, provides VMS data. CCAMLR's VMS consists of:
    - (a) an ALC;
    - (b) a transmission medium; and
    - (c) hardware and software used by FMCs and the Secretariat to monitor fishing vessel locations.
  - (v) VMS data include:
    - (a) the ALC unique identifier;
    - (b) the current geographical position (latitude and longitude) of the vessel;
    - (c) the date and time (expressed in Coordinated Universal Time (UTC)) of the fixing of the position of the vessel in paragraph 1(v)(b);
    - (d) the vessel's speed (calculated based on paragraphs 1(v)(b) and (c));
    - (e) the vessel's course (derived from paragraphs 1(v)(b) and (c)).
- 2. Each Contracting Party shall ensure that its fishing vessels, licensed<sup>2</sup> in accordance with Conservation Measure 10-02, are equipped with an ALC that meets the minimum standards contained in Annex 10-04/C. For finfish fisheries, commencing 1 December 2015, the ALC must transmit VMS data every hour while the fishing vessel is operating in the Convention Area. For all other fisheries, the ALC must transmit VMS data every hour commencing 1 December 2019.

- 3. In the event that a Contracting Party obtains information that indicates an ALC does not meet the requirements of Annex 10-04/C, or there is evidence that the ALC has been tampered with, it shall immediately notify the Secretariat and the fishing vessel's Flag State.
- 4. Each Contracting Party shall ensure that its FMC can automatically receive and transmit VMS data from ALCs. Each Contracting Party is responsible for providing backup and recovery procedures in case of system failures.
- 5. Each Flag State shall provide the Secretariat with the name, address, email, telephone and facsimile numbers of the relevant authorities of its FMC. Each Flag State shall promptly notify the Secretariat of any changes to these details.
- 6. Fishing vessel masters, owners or their authorised representatives whose fishing vessel is subject to this conservation measure, shall ensure that the ALC on board their fishing vessel transmits VMS data in accordance with paragraph 2, to the Flag State while the vessel is in the Convention Area. Fishing vessel masters, owners or their authorised representatives shall ensure that:
  - (i) the ALC is not tampered with in any way;
  - (ii) VMS data are not altered in any way;
  - (iii) the antennae connected to the ALC is not obstructed in any way;
  - (iv) the power supply of the ALC is not interrupted in any way; and
  - (v) the ALC is not removed from the vessel except for the purposes of paragraph 9.
- 7. ALCs are not required to transmit VMS data when the fishing vessel is in port for a period of more than one week, subject to prior notification to the Flag State and, if the Flag State requires, to the Secretariat. An ALC must be transmitting VMS data before the fishing vessel moves from the last geographic position transmitted by the vessel's ALC in port. If a vessel's ALC stops transmitting VMS data while in port, the vessel must remain in the same geographical position until the ALC on board starts transmitting VMS data again.
- 8. If an ALC fails to transmit VMS data, the fishing vessel master, owner or their authorised representative shall provide manual reporting every four hours to the Flag State. The Flag State may transmit this manual reporting to the Secretariat and/or require that the fishing vessel transmit this manual reporting to the Secretariat.
- 9. Fishing vessels with an ALC that fails to transmit VMS data shall have the ALC repaired or replaced as soon as possible and, in any event, within two months of the VMS data transmission failure. If the fishing vessel returns to port following an ALC VMS data transmission failure, the Flag State shall not permit the vessel to undertake fishing in the Convention Area until the ALC has been replaced in accordance with Annex 10-04/C, or is repaired and is able to transmit VMS data.
- 10. If a Flag State finds that an ALC has failed to transmit VMS data for twelve hours, the Flag State will notify the fishing vessel master, owner or authorised representative of this. If this situation occurs more than two times within a period of one year, the Flag State of the fishing vessel shall investigate the matter, including having an authorised

official examine the ALC in question, in order to establish whether the ALC has been tampered with. The outcome of this investigation shall be forwarded to the Secretariat within 30 days of its completion.

- 11.<sup>3,4</sup> Each Contracting Party shall forward VMS reports and messages received, pursuant to paragraphs 2 and 4, to the CCAMLR Secretariat as soon as possible:
  - (i) but not later than one hour after receipt for those exploratory longline fisheries subject to conservation measures adopted at CCAMLR-XXIII; or
  - (ii) but not later than 10 working days following departure from the Convention Area for all other fisheries.
- 12. Without prejudice to its responsibilities as a Flag State, a Contracting Party may require its fishing vessels to transmit VMS data directly to the Secretariat, in accordance with paragraph 2, in lieu of the requirements of paragraph 11.
- 13. Flag States shall notify, by email or other means, the Secretariat within 24 hours of each entry to, exit from and movement between subareas and divisions of the Convention Area by each of its fishing vessels in the format outlined in Annex 10-04/A. When a fishing vessel intends to enter a closed area, or an area for which it is not licensed to fish, the Flag State shall provide prior notification to the Secretariat of the vessel's intentions. The Flag State may permit or direct that such notifications be provided by the fishing vessel directly to the Secretariat.
- 14. The Secretariat will provide a list of all fishing vessels operating in the Convention Area that includes, without indicating their exact position, their movements between areas, subareas and divisions of the Convention Area to Contracting Parties via the password-protected section of the CCAMLR website.
- 15. When the Secretariat has not received VMS data pursuant to paragraphs 11 or 12 for 48 consecutive hours, it shall notify the Flag State of the fishing vessel. The Flag State will provide an explanation for the VMS data transmission failure within seven working days. The Secretariat shall advise the Commission if the missing VMS data and the Flag State's explanation are not received from the Contracting Party within seven working days.
- 16. If VMS data received by the Secretariat indicates the presence of a fishing vessel in an area, subarea or division for which no licence details have been provided by the Flag State to the Secretariat as required by Conservation Measure 10-02, or in any subarea or division for which the Flag State or fishing vessel has not provided prior notification as required by paragraph 13, then the Secretariat shall notify the Flag State. The Flag State will provide an explanation within seven working days to the Secretariat. The explanation shall be provided by the Secretariat to the Commission for consideration at its next annual meeting.
- 17. The Secretariat shall provide, upon request from a Contracting Party, VMS data without the permission of the Flag State for:
  - (i) planning for active surveillance operations and/or CCAMLR inspections to be undertaken by a Contracting Party in a specified CCAMLR subarea or division;

- (ii) active surveillance operations and/or CCAMLR inspections undertaken by a Contracting Party in a specified CCAMLR subarea or division; or
- (iii) supporting search and rescue activities undertaken by a competent Maritime Rescue Coordination Centre (MRCC) subject to the terms of an Arrangement between the Secretariat and the competent MRCC.
- 18. Contracting Parties that receive any VMS data from the Secretariat shall manage this VMS data in accordance with Annex 10-04/B and the Rules for Access and Use of CCAMLR Data.
- 19. VMS data shall only be provided by the Secretariat to a requesting Contracting Party for the purposes of paragraphs 17(i) and (ii), subject to the time frames set out in paragraph 11, where the requesting Contracting Party has designated inspectors, in accordance with CCAMLR's System of Inspection, and has carried out active surveillance and/or CCAMLR inspection activity.
- 20. Contracting Parties requesting the VMS data for the purposes of paragraph 17(i) shall provide the geographic area<sup>5</sup> of the planned surveillance and/or CCAMLR inspection activity. In this case, the Secretariat shall provide the most recent available VMS data for the identified geographic area at a specified point in time no more than 48 hours prior to the commencement of each surveillance and/or CCAMLR inspection activity. In the event that the planned surveillance and/or CCAMLR inspection activity does not proceed, the Contracting Party will notify the Secretariat and destroy the data, and confirm the data destruction to the Secretariat in writing, without delay. Regardless of whether the planned surveillance and/or CCAMLR inspection activity were conducted or not, the Secretariat shall notify the Flag State(s) that the VMS data were provided to the Contracting Party no later than seven working days after the VMS data provision, and, if applicable, that they have received confirmation that the data have been destroyed.
- 21. For the purposes of paragraph 17(ii) the Secretariat shall provide VMS data from the previous 10 days, for vessels detected during surveillance, and/or CCAMLR inspection activity, by a Contracting Party, and VMS data for all vessels within 100 n miles of the surveillance and/or CCAMLR inspection activity location. The Secretariat shall provide regular updates of VMS data to the Contracting Party for the duration of the active surveillance, and/or CCAMLR inspection activity. The Flag State(s) concerned shall be provided by the Contracting Party conducting the active surveillance, and/or CCAMLR inspection activity, subject to the time frames set out in paragraph 11, and the full name(s) of the CCAMLR inspector(s) and their ID number(s). The Contracting Parties conducting active surveillance, and/or CCAMLR inspection activity, subject to the Flag State(s) without undue delay after the surveillance and/or CCAMLR inspection activities are completed.
- 22. Contracting Parties requesting the VMS data for the purposes of paragraph 17(iii) should follow the procedures set out in the Arrangement between the Secretariat and the competent MRCC, including in relation to the provision of VMS data to the requesting Party, and the protection and destruction of that data.

- 23. A Contracting Party may request the Secretariat to check VMS data from a fishing vessel against the claims on a *Dissostichus* Catch Document (DCD) in order to verify those claims. In doing so, the Secretariat will note when VMS data was submitted manually. A Contracting Party may also request the Secretariat to provide VMS data for a fishing vessel when verifying the claims on a DCD. The VMS data may only be provided by the Secretariat to the requesting Contracting Party in accordance with Annex 10-04/B and the Rules for Access and Use of CCAMLR Data.
- 24. Contracting Parties may request VMS data for their own flag vessels from the Secretariat.
- 25. The Secretariat shall report annually to the Commission on the implementation of, and compliance with, this conservation measure.
  - <sup>1</sup> ALC means any type of satellite position transmitter(s) that can meet the minimum standards for ALCs used in CCAMLR's VMS as outlined in Annex 10-04/C, including, but not limited to, INMARSAT-C, Argos, Iridium.
  - <sup>2</sup> Includes vessels licensed under French domestic law and vessels licensed under South African domestic law.
  - <sup>3</sup> This paragraph does not apply to vessels licensed under French domestic law in the EEZs surrounding Kerguelen and Crozet Islands.
  - <sup>4</sup> This paragraph does not apply to vessels licensed under South African domestic law in the EEZ surrounding Prince Edward Islands.
  - <sup>5</sup> The area of planned surveillance and/or inspection activity shall be identified by CCAMLR subarea, division, or SSRU, whichever is the smallest geographical scale applicable to this area.

ANNEX 10-04/A

# INFORMATION REQUIREMENTS FOR VESSEL ENTRY, EXIT AND MOVEMENT REPORTS

Data element	Remarks
Radio call sign	International radio call sign of the vessel.
IMO number	IMO number of the vessel.
Vessel name	
Latitude	
Longitude	
Date	Date of entry, exit or movement.
Time	Time of entry, exit or movement in UTC.
Subarea or division	CCAMLR subarea or division being entered or exited or moved to.
Activity	Fishing for toothfish, fishing for krill, fishing for icefish, transiting or transhipping.

Code	Code definition	Field contents	Example	Field contents explanation
SR	Start record	No data		No data
AD	Address	XCA	XCA	XCA = CCAMLR
SQ	Sequence number	XXX	123	Message sequence number
ТМ	Type of message	POS	POS	POS = position report, ENT = entry report, EXI = exit report
RC	Radio call sign	XXXXXX	AB1234	Maximum of 8 characters
NA	Vessel name	XXXXXXXX	Vessel Name	Maximum of 30 characters
LT	Latitude	DD.ddd	-55.000	+/- numeral in GIS format. Must specify - for South and + for North.
LG	Longitude	DDD.ddd	-020.000	+/- numeral in GIS format. Must specify - for West and + for East.
DA	Record date	YYYYMMDD	20050114	8 characters only
ΤI	Record time	HHMM	0120	4 characters only, using 24-hour time format. Do not use separators or include seconds.
ER	End record	No data		No data

# FORMAT FOR INDIRECT FLAG STATE REPORTING VIA EMAIL

Sample string:

//SR//AD/XCA//SQ/001//TM/POS//RC/ABCD//NA/Vessel Name//LT/-55.000//LG/-020.000//DA/20050114//TI/0120//ER//

Notes:

- Do not include any other fields.
- Do not include separators (e.g. : . or /) in the date and time fields.
- Do not include seconds in the time fields.

## ANNEX 10-04/B

## PROVISIONS ON SECURE AND CONFIDENTIAL TREATMENT OF VMS DATA TRANSMITTED PURSUANT TO CONSERVATION MEASURE 10-04

## 1. Field of Application

- 1.1 The provisions set out below shall apply to all VMS data received pursuant to Conservation Measure 10-04.
- 2. General Provisions
- 2.1 The Secretariat and Contracting Parties transmitting and receiving VMS data shall take all necessary measures to comply with the security and confidentiality provisions set out in sections 3 and 4.
- 2.2 The Secretariat shall inform all Contracting Parties of the measures taken in the Secretariat to comply with these security and confidentiality provisions.
- 2.3 The Secretariat shall take all the necessary steps to ensure that the requirements pertaining to the deletion of VMS data handled by the Secretariat are complied with.
- 2.4 Each Contracting Party shall guarantee the Secretariat the right to obtain, as appropriate, the rectification of VMS data or the erasure of VMS data, the processing of which does not comply with the provisions of Conservation Measure 10-04.
- 3. Provisions on Confidentiality
- 3.1 All requests for VMS data must be made to the Secretariat in writing. Requests for VMS data must be made by the main Commission Contact or an alternative contact nominated by the main Commission Contact of the Contracting Party concerned. The Secretariat shall only provide VMS data to a secure email address specified at the time of making a request for data.
- 3.2 VMS data shall only be released and used for the purposes stipulated in paragraphs 17 and 23 of this conservation measure.
- 3.3 Where the Flag State chooses not to give permission for the release of VMS data pursuant to paragraph 23, the Flag State shall, in each instance, provide a written report within 10 working days to the Commission outlining the reasons why it chooses not to permit data to be released. The Secretariat shall circulate the report so provided, or notice that no report was received to all Contracting Parties.
- 3.4 For the purpose of implementing paragraphs 17(i) and (ii) each Contracting Party shall make available such VMS data only to their inspectors designated under the CCAMLR System of Inspection.

- 3.5 VMS data shall be transmitted to their inspectors no more than 48 hours prior to entry into the CCAMLR subarea or division where surveillance or inspection is to be conducted by the Contracting Party. Contracting Parties must ensure that VMS data are kept confidential by such inspectors.
- 3.6 The Secretariat shall delete all the original VMS data referred to in section 1 from the database at the Secretariat by the end of the first calendar month following the third year in which the VMS data have originated. Thereafter, the information related to the movement of the fishing vessels shall only be retained by the Secretariat after measures have been taken to ensure that the identity of the individual vessels can no longer be established.
- 3.7 Contracting Parties may retain VMS data provided by the Secretariat for the purposes of active surveillance presence, and/or inspections, until 24 hours after the vessels to which the VMS data pertain have departed from the CCAMLR subarea or division. Departure is deemed to have been effected six hours after the transmission of the intention to exit from the CCAMLR subarea or division.
- 4. Provisions on Security
- 4.1 Overview
- 4.1.1 Contracting Parties and the Secretariat shall ensure the secure treatment of VMS data in their respective electronic data processing facilities, in particular where the processing involves transmission over a network. Contracting Parties and the Secretariat must implement appropriate technical and organisational measures to protect VMS data against accidental or unlawful destruction or accidental loss, alteration, unauthorised disclosure or access, and against all inappropriate forms of processing.
- 4.1.2 The following security issues must be addressed from the outset:
  - System access control: The system has to withstand a break-in attempt from unauthorised persons.
  - Authenticity and data access control: The system has to be able to limit the access of authorised parties to a predefined set of VMS data only.
  - Communication security: It shall be guaranteed that VMS data are securely communicated.
  - Data security:

It has to be guaranteed that all VMS data that enter the system are securely stored for the required time and that they will not be tampered with.

• Security procedures:

Security procedures shall be designed addressing access to the system (both hardware and software), system administration and maintenance, backup and general usage of the system.

- 4.1.3 Having regard to the state of the art and the cost of their implementation, such measures shall ensure a level of security appropriate to the risks represented by the processing of VMS data.
- 4.1.4 Security measures are described in more detail in the following paragraphs.
- 4.2 System Access Control
- 4.2.1 The following features are the mandatory requirements for the VMS installation located at the Secretariat:
  - A stringent password and authentication system: each user of the system is assigned a unique user identification and associated password. Each time the user logs on to the system he/she has to provide the correct password. Even when successfully logged on, the user only has access to those and only those functions and data that he/she is configured to have access to. Only a privileged user has access to all the data.
  - Physical access to the computer system is controlled.
  - Auditing: selective recording of events for analysis and detection of security breaches.
  - Time-based access control: access to the system can be specified in terms of times-of-day and days-of-week that each user is allowed to log on to the system.
  - Terminal access control: specifying for each workstation which users are allowed to access.
- 4.3 Authenticity and Data Access Security
- 4.3.1 Communication between Contracting Parties and the Secretariat for the purpose of Conservation Measure 10-04 shall use secure Internet protocols SSL, DES or verified certificates obtained from the Secretariat.
- 4.4 Data Security
- 4.4.1 Access limitation to the data shall be secured via a flexible user identification and password mechanism. Each user shall be given access only to the data necessary for their task.
- 4.5 Security Procedures
- 4.5.1 Each Contracting Party and the Secretariat shall nominate a security system administrator. The security system administrator shall review the log files generated by the software for which they are responsible, properly maintain the system security for which they are responsible, restrict access to the system for which they are responsible as deemed needed and, in the case of Contracting Parties, also act as a liaison with the Secretariat in order to solve security matters.

# MINIMUM STANDARDS FOR AUTOMATIC LOCATION COMMUNICATORS (ALCs) USED IN CCAMLR'S VESSEL MONITORING SYSTEM (VMS)

- 1. The Automatic Location Communicator (ALC) shall automatically and independently of any intervention by the fishing vessel, communicate VMS data referred to in paragraph 1(v) of this conservation measure.
- 2. The data referred to in paragraph 1(v) shall be obtained from a satellite-based positioning system.
- 3. ALCs fitted to fishing vessels must be capable of transmitting data referred to in paragraph 1(v) at least every fifteen minutes, no later than 1 December 2019.
- 4. ALCs fitted to fishing vessels must be tamper-proof so as to preserve the security and integrity of data referred to in paragraph 1(v).
- 5. Storage of information within the ALC must be safe, secure and integrated within a single unit under normal operating conditions.
- 6. It must not be reasonably possible for anyone, other than the Fisheries Monitoring Centre (FMC), to alter any of the VMS data stored in the ALC, including the frequency of position reporting to the FMC.
- 7. Any features built into the ALC or terminal software to assist with servicing shall not allow unauthorised access to any areas of the ALC that could potentially compromise the operation of the VMS.
- 8. ALCs shall be installed on fishing vessels in accordance with the manufacturer's specifications and applicable standards.
- 9. Under normal satellite navigation operating conditions, positions derived from the data forwarded must be accurate to within 100 metres (2 × Distance Root Mean Squared; 2DRMS), i.e. 98 per cent of the positions must be within this range no later than 1 December 2019.
- 10. The ALC and/or forwarding service provider must be able to support the ability for data to be sent to multiple independent destinations.
- 11. The satellite navigation decoder and transmitter shall be fully integrated and housed in the same tamper-proof physical enclosure.
- 12. In the case that the antenna is mounted separately from the physical enclosure, a single common antenna shall be used for both satellite navigation decoder and transmitter, and the physical enclosure shall be connected using a single length of unbroken cable to the antenna.

- 13. The ALC must have:
  - (i) all components sealed by the manufacturer; or
  - (ii) official seals<sup>1</sup>, individually identified with unique serial numbers, applied to any bridge or antennae component that alone, or in conjunction with another component, transmits data.

The details of the ALC's compliance with this paragraph should be provided to the Secretariat in accordance with paragraph 3(xii) of Conservation Measure 10-02.

- 14. The protocol for ALC installation on fishing vessels should be forwarded by Contracting Parties to the Secretariat or made available upon request to support monitoring, control and surveillance (MCS) purposes. Where possible, the protocol should be accompanied by photos of a standard installation.
- 15. The ALC must have an alternate power unit, to act as a backup in case of failure of the main power, to enable the ALC to continue to meet the transmission requirements of paragraph 2 of this conservation measure.
  - <sup>1</sup> Official seals or other mechanisms must be of such a type to indicate whether the ALC has been accessed or tampered with. Port State Contracting Parties may issue such seals as requested by the Flag State. Contracting Parties are encouraged to cooperate for this purpose. All obligations under this conservation measure remain with the Flag State.

## CONSERVATION MEASURE 10-05 (2015) Catch Documentation Scheme for *Dissostichus* spp.

Species	toothfish
Area	all
Season	all
Gear	all

The Commission,

- <u>Concerned</u> that illegal, unreported and unregulated (IUU) fishing for *Dissostichus* spp. in the Convention Area threatens serious depletion of populations of *Dissostichus* spp.,
- <u>Aware</u> that IUU fishing involves significant by-catch of some Antarctic species, including endangered albatross,
- Noting that IUU fishing is inconsistent with the objective of the Convention and undermines the effectiveness of CCAMLR conservation measures,
- <u>Underlining</u> the responsibilities of Flag States to ensure that their vessels conduct their fishing activities in a responsible manner,
- <u>Mindful</u> of the rights and obligations of Port States to promote the effectiveness of regional fishery conservation measures,
- <u>Aware</u> that IUU fishing reflects the high value of, and resulting expansion in markets for and international trade in, *Dissostichus* spp.,

- <u>Recalling</u> that Contracting Parties have agreed to introduce classification codes for *Dissostichus* spp. at a national level,
- <u>Recognising</u> that the Catch Documentation Scheme for *Dissostichus* spp. (CDS) provides the Commission with important information to assist with achieving the precautionary management objectives of the Convention,
- <u>Committed</u> to take steps, consistent with international law, to identify the origins of *Dissostichus* spp. entering the markets of Contracting Parties and to determine whether *Dissostichus* spp. harvested in the Convention Area that is imported into their territories were caught in a manner consistent with CCAMLR conservation measures,
- Wishing to reinforce the conservation measures already adopted by the Commission with respect to *Dissostichus* spp.,
- <u>Further recognising</u> the importance of enhancing cooperation with non-Contracting Parties to help prevent, deter and eliminate IUU fishing in the Convention Area,
- <u>Acknowledging</u> that the Commission has adopted a policy to enhance cooperation between CCAMLR and non-Contracting Parties,
- <u>Inviting</u> non-Contracting Parties whose vessels fish for *Dissostichus* spp. to participate in the CDS,

hereby adopts the following conservation measure in accordance with Article IX of the Convention:

- 1. The following definitions are intended only for the purpose of the completion of CDS documents and shall be applied as stated regardless of whether such actions as landings, transhipments, imports, exports or re-exports constitute the same under any CDS participant's relevant domestic law:
  - (i) *Dissostichus* catch document (DCD) is a document, generated by the electronic CDS (e-CDS), containing information relating to the harvest, transhipment and landing of *Dissostichus* spp. as contained in Annex 10-05/A, Attachment 1.

*Dissostichus* Export Document (DED) is a document, generated by the e-CDS, containing information relating to the export of *Dissostichus* spp. as contained in Annex 10-05/A, Attachment 1.

*Dissostichus* Re-Export Document (DRED) is a document, generated by the e-CDS, containing information relating to the re-export of *Dissostichus* spp. as contained in Annex 10-05/A, Attachment 1.

- (ii) CDS Contact Officer is a person appointed by a Contracting Party or non-Contracting Party cooperating with CCAMLR by participating in the CDS, whose details are provided to the CCAMLR Secretariat and who is responsible for:
  - issuing and validating DCDs, DEDs and DREDs;
  - requesting amendments to e-CDS data;
  - providing e-CDS user access to other persons as required.

- (iii) e-CDS is the web-based application implemented by CCAMLR to support the CDS for the creation, validation and storage of DCDs, DEDs and DREDs.
- (iv) e-CDS User Manual: The CCAMLR-developed document that describes, *inter alia*, the roles, responsibilities, processes and steps associated with the operation of the e-CDS for the creation, validation and storage of DCDs, DEDs and DREDs.
- (v) Export: Any movement of *Dissostichus* spp. in any form from territory under the control of the State or free-trade zone of landing, or, where that State or free-trade zone forms part of a customs union, any other member State of that customs union.
- (vi) Import: The physical entering or bringing of *Dissostichus* spp. in any form into any part of the geographical territory under the control of a State, except where the *Dissostichus* spp. are landed or transhipped within the definitions of 'landing' or 'transhipment' in this conservation measure. *Dissostichus* spp. that has been previously landed and that enters the territory of a State for the sole purpose of in-bond transit to another State, without undergoing any change in quantity or form, does not constitute an import for the purposes of this conservation measure.
- (vii) Landing: The initial unloading or transfer of *Dissostichus* spp. in any form from a vessel to dockside, even if subsequently transferred to another vessel, in a port or free-trade zone where the *Dissostichus* spp. are certified by an authority of the Port State as landed.
- (viii) Port State: The State that has control over a particular port area or free-trade zone for the purposes of landing, transhipment, importing, exporting and re-exporting and whose authority serves as the authority for landing or transhipment certification.
- (ix) Re-export: Any movement of *Dissostichus* spp. in any form from territory under the control of a State, free-trade zone, or member State of a customs union of import unless that State, free-trade zone, or any member State of that customs union of import is the first place of import, in which case the movement is an export within the definition of 'export' in this conservation measure.
- (x) Specially Validated *Dissostichus* Catch Document (SVDCD): A DCD that has been specially issued by a State to accompany seized or confiscated *Dissostichus* spp. offered for sale or otherwise disposed of by the State.
- (xi) Transhipment: The transfer of *Dissostichus* spp. that have not previously been landed, from one vessel directly to another, either at sea or in port. The offload or transfer in port of *Dissostichus* spp. from a vessel to a container is a landing within the definition of 'landing' in this conservation measure.
- 2. Each Contracting Party and non-Contracting Party cooperating with CCAMLR by participating in the CDS shall take steps to identify the origin of *Dissostichus* spp. landed in, imported into, or exported or re-exported from its territories and determine whether *Dissostichus* spp. harvested in the Convention Area that is landed in, imported into, or exported from its territories was caught in a manner consistent with CCAMLR conservation measures.

- 3. Each Contracting Party and non-Contracting Party cooperating with CCAMLR by participating in the CDS shall require that each landing of *Dissostichus* spp. at its ports and each transhipment of *Dissostichus* spp. from, or to, its vessels be accompanied by a completed DCD. The landing or transhipment of *Dissostichus* spp. without a DCD is prohibited. The use of the e-CDS to generate, validate and complete a DCD is mandatory.
- 4. DCDs must be completed as described in Annex 10-05/A.
- 5. A Flag State must be satisfied, through the use of VMS data (as described in paragraph 2 of Conservation Measure 10-04) that the FAO area(s) or CCAMLR subarea(s) or division(s) where the *Dissostichus* spp. were taken was accurately reported by the vessel on the DCD, and check the vessel's authorisation to fish before issuing a unique Flag State Confirmation Number on a DCD. The Flag State's CDS Contact Officer shall not issue a Flag State Confirmation Number on a DCD if there is reason to believe that the information submitted by the vessel is inaccurate or that the *Dissostichus* spp. were taken in a manner inconsistent with CCAMLR conservation measures if fishing occurred in the CAMLR Convention Area.
- 6. Each Contracting Party and non-Contracting Party cooperating with CCAMLR by participating in the CDS shall require that each shipment of *Dissostichus* spp. imported into, or exported or re-exported from its territory be accompanied by a DED or DRED. The import, export or re-export of *Dissostichus* spp. without a DED or DRED is prohibited.
- 7. DEDs and DREDs must be completed as described in Annex 10-05/A. The use of the e-CDS to generate, validate and complete a DED and/or a DRED is mandatory.
- 8. When DCDs, DEDs or DREDs need to be provided in hard-copy form, a printout of the document generated by the e-CDS shall be accepted.
- 9. Each Contracting Party and non-Contracting Party cooperating with CCAMLR by participating in the CDS shall ensure that its customs authorities or other appropriate government officials request and examine the documentation of each shipment of *Dissostichus* spp. imported into, or exported or re-exported from its territory. The examination will confirm that documentation for each shipment includes DED(s) and, where appropriate, DRED(s) that account for all the *Dissostichus* spp. contained in the shipment and verify that the information contained in the DEDs and/or DREDs is consistent with the information contained in the e-CDS. Where necessary, such officials shall also examine the content of any shipment to verify the information contained in the DED(s) and/or DRED(s).
- 10. If, as a result of an examination referred to in paragraph 9 above or any other inspection or investigation conducted in accordance with relevant domestic law, a question arises regarding the information contained in a DCD, DED or DRED, the exporting State whose government authority validated the document(s) and, as appropriate, the Flag State whose vessel completed the document are called on to cooperate with the importing State with a view to resolving such question.

- 11. Once created using the e-CDS, all DCDs, DEDs and DREDs will be available to the CCAMLR Secretariat and any Member who has had a role in the completion of the documents, as well as the importing State.
- 12. Any Contracting Party or non-Contracting Party cooperating with CCAMLR by participating in the CDS may require additional verification, from the relevant CDS Contact Officer, of information contained in DCDs, DEDs or DREDs by using, *inter alia*, VMS, in respect of *Dissostichus* spp.<sup>1</sup> taken outside the Convention Area, when landed at, imported into, or exported or re-exported from its territory.
- 13. If, following an examination under paragraph 9 or any other inspection or investigation conducted in accordance with relevant domestic law, questions under paragraph 10 or requests for additional verification of documents under paragraph 12 arise, and it is determined, after consultation with the States concerned, that any information contained within a DCD, DED or DRED is invalid or the *Dissostichus* spp. were not harvested in a manner consistent with CCAMLR conservation measures, the import, export or re-export of *Dissostichus* spp. that are the subject of the document(s) is prohibited.
- 14. If a Contracting Party or non-Contracting Party cooperating with CCAMLR by participating in the CDS has cause to sell or dispose of seized or confiscated *Dissostichus* spp., it may issue an SVDCD specifying the reasons for that validation. The SVDCD shall include a statement describing the circumstances under which confiscated fish are moving in trade. To the extent practicable, Parties shall ensure that no financial benefit arising from the sale of seized or confiscated *Dissostichus* spp. accrue to the perpetrators of IUU fishing. If a Contracting Party or non-Contracting Party cooperating with CCAMLR by participating in the CDS issues an SVDCD, it shall immediately report all such validations to the Secretariat for conveying to all Parties and, as appropriate, recording in trade statistics.
- 15. A Contracting Party or non-Contracting Party cooperating with CCAMLR by participating in the CDS may transfer all, or part of, the proceeds from the sale of seized or confiscated *Dissostichus* spp. into the CDS Fund created by the Commission or into a national fund which promotes achievement of the objectives of the Convention. In addition, Contracting Parties and non-Contracting Parties cooperating with CCAMLR by participating in the CDS may offer voluntary contributions to support the CDS Fund and its related activities. A Contracting Party or non-Contracting Party cooperating with CCAMLR by participating in the CDS may, consistent with its domestic law, decline to provide a market for toothfish offered for sale with an SVDCD by another State. Provisions concerning the uses of the CDS Fund are found in Annex 10-05/B.
- 16. Non-Contracting Parties which are involved in the trade of *Dissostichus* spp. are encouraged to cooperate with CCAMLR by participating in the CDS and to approach CCAMLR with requests for assistance in this regard. The procedure regarding cooperation with CCAMLR in the voluntary implementation of the CDS by non-Contracting Parties involved in the trade of *Dissostichus* spp. is set out in Annex 10-05/C.

<sup>&</sup>lt;sup>1</sup> Excluding by-catches of *Dissostichus* spp. by trawlers fishing on the high seas outside the Convention Area. A by-catch shall be defined as no more than 5% of total catch of all species and no more than 50 tonnes for an entire fishing trip by a vessel.

10-05

- A1. Each Contracting Party and non-Contracting Party cooperating with CCAMLR by participating in the CDS shall require that each landing of *Dissostichus* spp. at its ports and each transhipment of *Dissostichus* spp. from or to its vessels be accompanied by a completed DCD created using the e-CDS.
- A2. Each Contracting Party and non-Contracting Party cooperating with CCAMLR by participating in the CDS shall require that each shipment of *Dissostichus* spp. imported into, or exported or re-exported from its territory be accompanied by a DED or DRED created using the e-CDS.
- A3. The use of the e-CDS is described in the e-CDS User Manual that includes, *inter alia*, the roles, responsibilities, processes and steps associated with the operation of the e-CDS for the creation, validation and storage of DCDs, DEDs and DREDs.
- A4. Each DCD, created by the relevant Flag State using the e-CDS, includes a specific identification number (Document Number) consisting of:
  - (i) a four-digit number, consisting of the two-digit International Organization for Standardization (ISO) country code plus the last two digits of the year for which the DCD is issued;
  - (ii) a four-digit sequence number (beginning with 0001) to denote the order in which DCDs are issued.
- A5. A DCD must include the following information:
  - (i) the name, address, telephone and fax numbers of the issuing authority;
  - (ii) the name, home port, national registry number and call sign of the vessel and, if issued, its IMO/Lloyd's registration number;
  - (iii) the reference number of the licence or permit, whichever is applicable, if issued;
  - (iv) the net weight of *Dissostichus* spp. landed or transhipped, by species product type, and
    - (a) by CCAMLR statistical subarea or division if caught in the Convention Area; and/or
    - (b) by FAO statistical area, subarea or division if caught outside the Convention Area<sup>1</sup>;
  - (v) the start date and end date of fishing, as well as the date of port departure and the date of port entry;
  - (vi) in the case of a landing or transhipment, the name and signature of the master of the fishing vessel, the landing/transhipment port and country/area (or, in the case of an at-sea transhipment, the at-sea coordinates), and the date of landing/transhipment. In the case of a landing, in addition to the above, the certification of landing;

- (vii) in the case of a transhipment, the name and signature of the master of the receiving vessel, and name, call sign and IMO/Lloyd's number of the receiving vessel (i.e. the vessel to which the catch has been transhipped). In the case of a transhipment within a port, in addition to the above, the name and signature of the port authority;
- (viii) in the case of *Dissostichus* spp. sold upon landing, the name, signature, address, telephone and fax numbers of the recipient(s) of the *Dissostichus* spp. to whom the fish was sold and the amount of each species and product type received.
- A6. Each DED and DRED issued by the Export State using the e-CDS shall include the specific identification number (Document Number) of the DCD to which the export relates.
- A7. Each DED and DRED shall include the following information:
  - (i) the export code;
  - (ii) the name of the fishing vessel for a DED;
  - (iii) the original export code for a DRED;
  - (iv) the start date and end date of fishing;
  - (v) the net weight of *Dissostichus* spp. exported, by species and product type;
  - (vi) the name and address of the importer of the shipment and the point of import;
  - (vii) the exporter's name, address and signature;
  - (viii) name/title, signature, government of the Export State and date of signature;
  - (ix) the transport details of the shipment:
    - (1) if by sea
      - (a) container number, AND
      - (b) vessel name, AND
      - (c) bill of lading number, if available<sup>2</sup>

### AND

- (d) date of issue and port of departure;
- (2) if by air
  - (a) flight number, and airway bill number, AND
  - (b) date of issue and place of departure;

- (3) if by other means (ground transportation)
  - (a) truck registration number and nationality of trucking company, OR railway transport number, AND
  - (b) bill of lading number or other shipment document to identify shipment;

AND

- (c) date of issue and place of departure.
- <sup>1</sup> Report the FAO statistical area/subarea/division where the *Dissostichus* spp. was taken and indicate whether the *Dissostichus* spp. was taken on the high seas or within an EEZ.
- <sup>2</sup> If the bill of lading number is not indicated on the export/re-export document at the time of issuance, it shall be provided to the Secretariat within five working days of receipt by the exporting/re-exporting State.

ANNEX 10-05/A, ATTACHMENT 1

# STANDARD CATCH AND EXPORT/RE-EXPORT DOCUMENTS TO BE USED FROM 1 MARCH 2016

DISSOSTICHUS CATCH DOCUMENT V 1.8								
Document N	Document Number: Flag State Confirmation Number:							
1. Issuing Authority of Document								
		Addr	ess:			Telephone:		Fax:
2. Fishing V	essel						(	
Name:		Hom	e Port:			Registration Number:	Call Sign:	IMO/Lloyd's Number (if issued):
						rumber.		(ii issucu).
3. Licence N	umber (if issued)	Fishi	ing dates for c	atch under this docum	ient			
		4. Fr	om:			5. To:		
		6 Da	te of port dep	arture.		7. Date of port e	ntrv	
		0. Da	tte of port uep	arture.		7. Date of port e	nu y.	
8. Descriptio	on of fish (Landed/Tranship	ped)						9. Description of Fish
					1			Sold
Species	Туре	E E	Are	a Caught*		Estimated Veight to be	Verified Weight Landed (kg)	Net Weight Sold (kg)
		Ž				Landed (kg)	Eanucu (kg)	
		_						
Species: TO	P (Dissostichus eleginoides),	TOA (Diss	ostichus mawso	oni)				
-	Whole, HAG Headed and g				Heade	d, gutted, tailed, C	<b>OTH</b> Other (specify)	
10. Descript	ion of Fish Sold							
Name of Re	cipient:					Sign	ature:	
Address:			Telephone:			Fax:	:	
	/Transhipment information tify that it was taken in a mar						at for any <i>Dissostichu</i>	s spp. taken in the Convention
Master of F	ishing Vessel or Authorised					nding/Transhipm	ent Port and	Landing/Transhipment
Representat	ive: (print in block letters)				Co	untry /Area or At	-sea Coordinates:	Date:
12A1. Certi	ficate of Transhipment: I cer	rtify that the	e above informa	ation is complete, true a	and co	rrect to the best of	my knowledge.	
Master of R	eceiving Vessel:	Signatur	e:	Vessel Name:			Call Sign:	IMO/Lloyd's Number:
12R1 Tuom	hinment within a Dout Area	(countarsis	matura by Dort	Authority if appropriat	e)			
•		r` T	countersignature by Port Authority if appropriate) Authority:		)	Signature:		Date:
- cumer						Signature		Dutti
12A2. Certit	ficate of Transhipment: I ce	ertify that th	e above inform	ation is complete, true	and co	prrect to the best of	f my knowledge.	
		Signatur	e:	Vessel Name:			Call Sign:	IMO/Lloyd's Number:
17D7 Trou-1	hinmont within a Dart Ar (-	ountorsion	tura hy Dawt A-	thority if oppropriately				
Name:	hipment within a Port Area (c	Authorit		amority if appropriate)		Signature:		Date:
i mille.		. suchor it	J•			Signatul C.		2.000
	te of Landing: I certify that			omplete, true and corre	ct to t	-	wledge.	
Name:		Signature	:			Authority:		

\* Report the statistical area/subarea/division where the catch was taken and indicate whether the catch was taken on the high seas or within an EEZ.

10-05

			V1.7
Catch Document Number:		Export code:	
From:	To:	Fishing Vessel Name:	

14. Description of Fish Exported				
Species	Туре	Net Weight Exported (kg)		
Species: TOP (Dissostichus et	leginoides), TOA (Dissostichus mawsoni)			
Type: WHO Whole; HAG H	eaded and gutted; HAT Headed and tailed	; FLT Fillet; HGT Headed, gutted, tailed; OTH Other (specify)		

14A. Transport Details – complete one of the four sections below			
Complete this section if transport method is by SEA:	Complete this section if transport method is by <b>ROAD</b> :		
Container number:	Truck registration number:		
Vessel name:	Nationality of truck:		
Bill of Lading number:			
Complete this section if transport method is by AIR:	Complete this section if transport method is by RAIL:		
Flight number:	Railway transport number:		
Airway Bill number:	<b>Bill of Lading number:</b> (or other shipment document number to identify shipment)		
Complete the following section regardless of the transport method			
Date of Issue:	Port or Place of Departure:		

15. Exporter Certification: I certify that the above information is complete, true and correct to the best of my knowledge.			
Name: Address:			
Signature:	Date:	Export Licence:	

<b>16. Export Government Authority Validation:</b> I certify that the above information is complete, true and correct to the best of my knowledge.				
Name/Title:	Government:	Signature:	Date:	

17. Import Section				
Name of Importer:			Importer address:	
Intended points of transit, where available:				
Point of Unlading, City: Point of Unlading, State		e/Province:	Point of Unlading, Country:	

10-05

DISSOSTICHUS RE-EXPORT DOCUMENT			
Catch Document Number:		Export code:	
From: To:		Original export code:	

14. Description of Fish Exported				
Species	Туре	Net Weight Exported (kg)		
Species: TOP (Dissostichus e	eleginoides), TOA (Dissostichus mawsoni)			
Type: WHO Whole; HAG H	Headed and gutted; HAT Headed and tailed	; FLT Fillet; HGT Headed, gutted, tailed; OTH Other (specify)		

14A. Transport Details – complete one of the four sections below			
Complete this section if transport method is by SEA:	Complete this section if transport method is by <b>ROAD</b> :		
Container number:	Truck registration number:		
Vessel name:	Nationality of truck:		
Bill of Lading number:			
Complete this section if transport method is by AIR:	Complete this section if transport method is by RAIL:		
Flight number:	Railway transport number:		
Airway Bill number:	<b>Bill of Lading number:</b> (or other shipment document number to identify shipment)		
	(of other simplifient document number to identify simplifient)		
Complete the following section regardless of the transport method			
Date of Issue:	Port or Place of Departure:		

15. Exporter Certification: I certify that the above information is complete, true and correct to the best of my knowledge.			
Name: Address:			
Signature:	Date:	Export Licence:	

16. Export Government Authority Validation: I certify that the above information is complete, true and correct to the best of my knowledge.				
Name/Title:	Government:	Signature:	Date:	

17. Import Section			
Name of Importer:		Importer a	ddress:
Intended points of transit, where available:			
Point of Unlading, City:	Point of Unlading, State	e/Province:	Point of Unlading, Country:

# THE USE OF THE CDS FUND

- B1. The overall objective of the Catch Documentation Scheme for *Dissostichus* spp. (CDS) Fund ('the Fund') is to provide a mechanism which enables the Commission to enhance its capacity to prevent, deter and eliminate IUU fishing in the Convention Area by, *inter alia*, improving the effectiveness of the CDS.
- B2. The Fund will be operated according to the following provisions:
  - (i) The Fund shall be used for special projects, or special needs of the Secretariat if the Commission so decides, aimed at enhancing the Commission's capacity to contribute to the prevention, deterrence and elimination of IUU fishing in the Convention Area. The Fund may also be used for assisting the development and improving the effectiveness of the CDS and for other such purposes as the Commission may decide.
  - (ii) The Fund shall be used primarily for projects conducted by the Secretariat, although the participation of Members in these projects is not precluded. While individual Member projects shall be considered, this shall not replace the normal responsibilities of Members of the Commission. The Fund shall not be used for routine Secretariat activities.
  - (iii) Proposals for special projects may be made by Members, by the Commission or the Scientific Committee and their subsidiary bodies, or by the Secretariat. Proposals shall be submitted to the annual meeting of the Commission as working papers and be accompanied by an explanation of the proposal and an itemised statement of estimated expenditure.
  - (iv) The Commission will, at each annual meeting, designate six Members to serve on a Review Panel to review proposals and to make recommendations to the Commission on whether to fund special projects or special needs. The Review Panel will meet during the first week of the Commission's annual meeting.
  - (v) The Commission shall review all proposals and decide on appropriate projects and funding as a standing agenda item at its annual meeting.
  - (vi) The Fund may be used to assist Acceding States and non-Contracting Parties that wish to cooperate with CCAMLR by contributing to the prevention, deterrence and elimination of IUU fishing in the Convention Area, so long as this use is consistent with provisions (i) and (ii) above. Such assistance shall be provided within the scope of the CCAMLR Cooperation Enhancement Program contained in the Policy to Enhance Cooperation between CCAMLR and non-Contracting Parties. Acceding States and non-Contracting Parties may submit proposals for consideration by the Commission at its annual meeting, if the proposals are sponsored by, or in cooperation with, a Member or the Secretariat.
  - (vii) The Financial Regulations of the Commission shall apply to the Fund, except in so far as these provisions provide or the Commission decides otherwise.

- (viii) The Secretariat shall report to the annual meeting of the Commission on the activities of the Fund, including its income and expenditure. Annexed to the report shall be reports on the progress of each project being funded by the Fund, including details of the expenditure on each project. The report will be circulated to Members in advance of the annual meeting.
- (ix) Where an individual Member project is being funded according to provision (ii), that Member shall provide an annual report on the progress of the project, including details of the expenditure on the project. The report shall be submitted to the Secretariat as a working paper to be circulated to Members in advance of the annual meeting. When the project is completed, that Member shall provide a final statement of account certified by an auditor acceptable to the Commission.
- (x) The Commission shall review all ongoing projects at its annual meeting as a standing agenda item and reserves the right, after notice, to cancel a project at any time should it decide that it is necessary. Such a decision shall be exceptional, and shall take into account progress made to date and likely progress in the future, and shall in any case be preceded by an invitation from the Commission to the project coordinator to present a case for continuation of funding.
- (xi) The Commission may modify these provisions at any time.

ANNEX 10-05/C

## PROCEDURE REGARDING COOPERATION WITH CCAMLR IN THE IMPLEMENTATION OF THE CDS BY NON-CONTRACTING PARTIES INVOLVED IN THE TRADE OF *DISSOSTICHUS* SPP.

- C1. Prior to the annual meeting of the Commission, the Executive Secretary shall contact all non-Contracting Parties which are known to be involved in the trade with *Dissostichus* spp. to urge them to become a Contracting Party to CCAMLR or to attain the status of a non-Contracting Party cooperating with CCAMLR by participating in the Catch Documentation Scheme for *Dissostichus* spp. (CDS) in accordance with the provisions of Conservation Measure 10-05 and produce a summary paper for consideration by the Commission. The Executive Secretary shall provide copies of this conservation measure and any related resolutions adopted by the Commission.
- C2. The Executive Secretary shall also establish contact with any non-Contracting Party during the intersessional period, as soon as possible after it was known the non-Contracting Party was engaged in the trade with *Dissostichus* spp. The Executive Secretary shall immediately circulate any written responses to the Members of the Commission.
- C3. The Executive Secretary shall encourage non-Contracting Parties seeking to cooperate with CCAMLR by participating in the CDS to approach the CCAMLR Secretariat with requests for assistance in that regard. Proposals must demonstrate how any specific assistance requested will help to combat IUU fishing in the Convention Area. Such requests will be considered by the Commission at its annual meeting.

- C4. Any non-Contracting Party interested in attaining the status of non-Contracting Party cooperating with CCAMLR by participating in the CDS may apply to the Executive Secretary requesting limited access to the CDS for the purpose of verifying export/re-export documents accompanying imports of *Dissostichus* spp. and issuing re-export documents. The Commission shall decide whether or not to grant such access.
- C5. The Standing Committee for Implementation and Compliance (SCIC) shall be responsible for reviewing the access to CDS granted to each non-Contracting Party interested in attaining the status of a non-Contracting Party cooperating with CCAMLR by participating in the CDS and for recommending to the Commission whether that non-Contracting Party shall retain access. The Commission shall review the access to CDS granted to each non-Contracting Party annually and may revoke this access if the non-Contracting Party has acted in a manner that undermines the effectiveness of the CDS.
- C6. Any non-Contracting Party that seeks to be accorded the status of non-Contracting Party cooperating with CCAMLR by participating in the CDS shall apply to the Executive Secretary requesting such status. Such requests must be received by the Executive Secretary no later than ninety (90) days in advance of an annual meeting of the CAMLR Commission in order to be considered at that meeting.
- C7. An applicant for the status of a non-Contracting Party cooperating with CCAMLR by participating in the CDS shall confirm in writing:
  - (i) its commitment to implement Conservation Measure 10-05; and
  - (ii) the measures it has in place to ensure compliance with Conservation Measure 10-05.
- C8. Any non-Contracting Party cooperating with CCAMLR by participating in the CDS shall fulfil the following requirements:
  - (i) Information requirements:
    - (a) communicate the data required under the CDS.
  - (ii) Compliance requirements:
    - (a) implement all the provisions of Conservation Measure 10-05;
    - (b) inform CCAMLR of all the measures taken to ensure compliance by its vessels used for the transhipments of *Dissostichus* spp. and its operators, including, *inter alia*, and as appropriate, inspection at sea and in port, CDS implementation;
    - (c) respond to alleged violations of CCAMLR measures by its vessels transhipping *Dissostichus* spp. and its operators, as determined by the appropriate bodies, and communicate to CCAMLR the actions taken against operators.

- C9. SCIC shall be responsible for reviewing requests for the status of non-Contracting Party cooperating with CCAMLR by participating in the CDS and for recommending to the Commission whether the applicants should be granted such status.
- C10. Annually the Commission shall review the status granted to each non-Contracting Party and may revoke this status if the non-Contracting Party concerned has not complied with the criteria for retaining such status established by this measure.
- C11. Contracting Parties engaged in the trade of toothfish with non-Contracting Parties are encouraged to assist in capacity building and promote the voluntary implementation of the CDS.
- C12. Contracting Parties shall report to the Secretariat 45 days before the annual meeting on efforts undertaken pursuant to paragraph C11. The Secretariat shall include a summary of these efforts in an annual report to SCIC concerning the effectiveness of the non-Contracting Party Engagement Strategy.

CONSERVATION MEASURE 10-06 (2008)	
Scheme to promote compliance by Contracting Party vessels	
with CCAMLR conservation measures	-

Species	all
Area	all
Season	all
Gear	all

The Commission,

- <u>Convinced</u> that illegal, unreported and unregulated (IUU) fishing compromises the objective of the Convention,
- <u>Aware</u> that a number of vessels registered to Parties and non-Parties are engaged in activities which diminish the effectiveness of CCAMLR conservation measures,
- <u>Recalling</u> that Contracting Parties are required to cooperate in taking appropriate action to deter any activities which are not consistent with the objective of the Convention,
- <u>Resolved</u> to reinforce its integrated administrative and political measures aimed at eliminating IUU fishing in the Convention Area,

hereby adopts the following conservation measure in accordance with Article IX.2(i) of the Convention:

- 1. At each annual meeting, the Commission will identify those Contracting Parties whose vessels have engaged in fishing activities in the Convention Area in a manner which has diminished the effectiveness of CCAMLR conservation measures in force, and shall establish a list of such vessels (CP-IUU Vessel List), in accordance with the procedures and criteria set out hereafter.
- 2. This identification shall be documented, *inter alia*, on reports relating to the application of Conservation Measure 10-03, trade information obtained on the basis of the implementation of Conservation Measure 10-05 and relevant trade statistics such as

Food and Agriculture Organization of the United Nations (FAO) and other national or international verifiable statistics, as well as any other information obtained from Port States and/or gathered from the fishing grounds which is suitably documented.

- 3. Where a Contracting Party obtains information that vessels flying the flag of another Contracting Party have engaged in activities set out in paragraph 5, it shall submit a report containing this information, within 30 days of having become aware of it, to the Executive Secretary and the Contracting Party concerned. Contracting Parties shall indicate that the information is provided for the purposes of considering whether to include the vessel concerned in the CP-IUU Vessel List under Conservation Measure 10-06. The Executive Secretary shall within one business day circulate the report to the other Contracting Parties and to non-Contracting Parties cooperating with the Commission by participating in the Catch Documentation Scheme for *Dissostichus* spp. (CDS), and invite them to communicate any information available to them in respect of the vessels referred to above, including their ownership, operators and their trade activities.
- 4. For the purposes of this conservation measure, the Contracting Parties are considered as having carried out fishing activities that have diminished the effectiveness of the conservation measures adopted by the Commission if:
  - (i) the Parties do not ensure compliance by their vessels with the conservation measures adopted by the Commission and in force, in respect of the fisheries in which they participate that are placed under the competence of CCAMLR;
  - (ii) their vessels are repeatedly included in the CP-IUU Vessel List.
- 5. In order for a Contracting Party's vessel to be included in the CP-IUU Vessel List there must be evidence, gathered in accordance with paragraphs 2 and 3, that the vessel has:
  - (i) engaged in fishing activities in the CAMLR Convention Area without a licence issued in accordance with Conservation Measure 10-02, or in violation of the conditions under which such licence would have been issued in relation to authorised areas, species and time periods; or
  - (ii) not recorded or not declared its catches made in the CAMLR Convention Area in accordance with the reporting system applicable to the fisheries it engaged in, or made false declarations; or
  - (iii) fished during closed fishing periods or in closed areas in contravention of CCAMLR conservation measures; or
  - (iv) used prohibited gear in contravention of applicable CCAMLR conservation measures; or
  - (v) transhipped or participated in joint fishing operations with, supported or re-supplied other vessels identified by CCAMLR as carrying out IUU fishing activities (i.e. vessels on the CP-IUU Vessel List or the NCP-IUU Vessel List established under Conservation Measure 10-07); or

- (vii) engaged in fishing activities in a manner that undermines the attainment of the objectives of the Convention in waters adjacent to islands within the area to which the Convention applies over which the existence of State sovereignty is recognised by all Contracting Parties, in the terms of the statement made by the Chairman on 19 May 1980; or
- (viii) engaged in fishing activities contrary to any other CCAMLR conservation measures in a manner that undermines the attainment of the objectives of the Convention according to Article XXII of the Convention.

Draft CP-IUU Vessel List

- 6. The Executive Secretary shall, before 1 July of each year, draw up a draft list of Contracting Party vessels (the Draft CP-IUU Vessel List), listing all Contracting Party vessels that, on the basis of the information gathered in accordance with paragraphs 2 and 3, and any other information that the Executive Secretary might have obtained in relation thereto, and the criteria defined in paragraph 4, might be presumed to have engaged in any of the activities referred to in paragraph 5 during the period beginning 30 days before the start of the previous CCAMLR annual meeting. The Draft CP-IUU Vessel List shall be distributed immediately to the Contracting Parties concerned.
- 7. Contracting Parties whose vessels are included in the Draft CP-IUU Vessel List shall transmit their comments to the Executive Secretary before 1 September, including verifiable VMS data and other supporting information showing that the vessels listed have not engaged in the activities which led to their inclusion in the Draft CP-IUU Vessel List.

Provisional CP-IUU Vessel List

- 8. The Executive Secretary shall create a new list ('the Provisional CP-IUU Vessel List') which shall comprise the Draft CP-IUU Vessel List and all information received pursuant to paragraph 7. Before 1 October, the Executive Secretary shall transmit the Provisional CP-IUU Vessel List, the CP-IUU Vessel List agreed at the previous CCAMLR annual meeting, and any evidence or documented information received since that meeting regarding vessels on the Provisional CP-IUU Vessel List and CP-IUU Vessel List and CP-IUU Vessel List to all Contracting Parties and non-Contracting Parties cooperating with the Commission by participating in the CDS. The Executive Secretary shall at the same time:
  - (i) request non-Contracting Parties cooperating with the Commission by participating in the CDS that, to the extent possible in accordance with their applicable laws and regulations, they do not register or de-register vessels that have been placed on the Provisional CP-IUU Vessel List until such time as the Commission has had the opportunity to consider the List and has made its determination;

- (ii) invite non-Contracting Parties cooperating with the Commission by participating in the CDS to submit any evidence or documented information regarding vessels on the Provisional CP-IUU Vessel List and CP-IUU Vessel List, at the latest 30 days before the start of the next CCAMLR annual meeting. Where the incident occurs within the month preceding the next CCAMLR annual meeting, evidence or documented information should be provided as soon as possible.
- 9. Contracting Parties shall take all necessary measures, to the extent possible in accordance with their applicable laws and regulations, in order that:
  - (i) they do not register or de-register vessels that have been placed on the Provisional CP-IUU List until such time as the Commission has had the opportunity to examine the List and has made its determination;
  - (ii) if they do de-register a vessel on the Provisional CP-IUU Vessel List they inform, where possible, the Executive Secretary of the proposed new Flag State of the vessel, whereupon the Executive Secretary shall inform that State that the vessel is on the Provisional CP-IUU Vessel List and urge that State not to register the vessel.

Proposed and Final CP-IUU Vessel List

- 10. Contracting Parties shall submit to the Executive Secretary any additional information which might be relevant for the establishment of the CP-IUU Vessel List within 30 days of having become aware of such information and at the latest 30 days before the start of the CCAMLR annual meeting. A report containing this information shall be submitted in the format set out in paragraph 16, and Contracting Parties shall indicate that the information is provided for the purposes of considering whether to include the vessel concerned in the CP-IUU Vessel List under Conservation Measure 10-06. The Secretariat shall collate all information received and, where this has not been provided in relation to a vessel, attempt to obtain the information in paragraphs 16(i) to (vii).
- 11. The Executive Secretary shall circulate to Contracting Parties, at the latest 30 days before the start of the CCAMLR annual meeting, all evidence or documented information received under paragraphs 8 and 9, together with any other evidence or documented information received in terms of paragraphs 2 and 3.
- 12. At each CCAMLR annual meeting, the Standing Committee on Implementation and Compliance (SCIC) shall, by consensus:
  - adopt a Proposed CP-IUU Vessel List, following consideration of the Provisional CP-IUU Vessel List and information and evidence circulated under paragraph 10. The Proposed CP-IUU Vessel List shall be submitted to the Commission for approval;
  - (ii) recommend to the Commission which, if any, vessels should be removed from the CP-IUU Vessel List adopted at the previous CCAMLR annual meeting, following consideration of that List and information and evidence circulated under paragraph 10.

- 13. SCIC shall include a vessel on the Proposed CP-IUU Vessel List only if one or more of the criteria in paragraph 5 have been satisfied.
- 14. SCIC shall recommend that the Commission should remove a vessel from the CP-IUU Vessel List if the Contracting Party proves that:
  - (i) the vessel did not take part in the activities described in paragraph 1 which led to the inclusion of the vessel in the CP-IUU Vessel List; or
  - (ii) it has taken effective action in response to the activities in question, including prosecution and imposition of sanctions of adequate severity; or
  - (iii) the vessel has changed ownership, including beneficial ownership if known to be distinct from the registered ownership, and that the new owner can establish the previous owner no longer has any legal, financial, or real interests in the vessel, or exercises control over it and that the new owner has not participated in IUU fishing; or
  - (iv) it has taken measures considered sufficient to ensure the granting of the right to the vessel to fly its flag will not result in IUU fishing.
- 15. In order to facilitate the work of SCIC and the Commission, the Executive Secretary shall prepare a paper for each CCAMLR annual meeting, summarising and annexing all the information, evidence and comments submitted in respect of each vessel to be considered.
- 16. The Draft CP-IUU Vessel List, Provisional CP-IUU Vessel List, Proposed CP-IUU Vessel List and the CP-IUU Vessel List shall contain the following details:
  - (i) name of vessel and previous names, if any;
  - (ii) flag of vessel and previous flags, if any;
  - (iii) owner of vessel and previous owners, including beneficial owners, if any;
  - (iv) operator of vessel and previous operators, if any;
  - (v) call sign of vessel and previous call signs, if any;
  - (vi) Lloyds/IMO number;
  - (vii) photographs of the vessel, where available;
  - (viii) date vessel was first included on the CP-IUU Vessel List;
  - (ix) summary of activities which justify inclusion of the vessel on the List, together with references to all relevant documents informing of and evidencing those activities;

- (x) date and location of subsequent sightings of the vessel in the Convention Area, if any, and of any other related activities performed by the vessel contrary to CCAMLR conservation measures.
- 17. On approval of the CP-IUU Vessel List, the Commission shall request Contracting Parties whose vessels appear thereon to take all necessary measures to address these activities, including if necessary, the withdrawal of the registration or of the fishing licences of these vessels, the nullification of the relevant catch documents and denial of further access to the CDS, and to inform the Commission of the measures taken in this respect.
- 18. Contracting Parties shall take all necessary measures, subject to and in accordance with their applicable laws and regulations and international law, in order that:
  - (i) the issuance of a licence to vessels on the CP-IUU Vessel List to fish in the Convention Area is prohibited;
  - (ii) the issuance of a licence to vessels on the CP-IUU Vessel List to fish in waters under their fisheries jurisdiction is prohibited;
  - (iii) fishing vessels, support vessels, refuel vessels, mother-ships and cargo vessels flying their flag do not in any way, in the Convention Area, assist vessels on the CP-IUU Vessel List by participating in any transhipment or joint fishing operations, supporting or resupplying such vessels;
  - (iv) vessels on the CP-IUU Vessel List should be denied access to ports unless for the purpose of enforcement action or for reasons of *force majeure* or for rendering assistance to vessels, or persons on those vessels, in danger or distress. Vessels allowed entry to port are to be inspected in accordance with relevant conservation measures;
  - (v) where port access is granted to such vessels:
    - (a) documentation and other information, including DCDs where relevant are examined, with a view to verifying the area in which the catch was taken; and where the origin cannot be adequately verified, the catch is detained or any landing or transhipment of the catch is refused; and
    - (b) where possible
      - i. in the event catch is found to be taken in contravention of CCAMLR conservation measures, catch is confiscated;
      - ii. all support to such vessels, including non-emergency refuelling, resupplying and repairs is prohibited;
  - (vi) the chartering of vessels on the CP-IUU Vessel List is prohibited;
  - (vii) granting of their flag to vessels on the CP-IUU Vessel List is refused;

- (viii) imports, exports and re-exports of *Dissostichus* spp. from vessels on the CP-IUU Vessel List are prohibited;
- (ix) 'Export or Re-export Government Authority Validation' is not certified when the shipment (of *Dissostichus* spp.) is declared to have been caught by any vessel on the CP-IUU Vessel List;
- (x) importers, transporters and other sectors concerned are encouraged to refrain from dealing with and from transhipping of fish caught by vessels on the CP-IUU Vessel List;
- (xi) any appropriate information which is suitably documented is collected and submitted to the Executive Secretary, to be forwarded to Contracting Parties, and non-Contracting Parties, entities or fishing entities cooperating with the Commission by participating in the CDS, with the aim of detecting, controlling and preventing the importation or exportation of, and other trade-related activities relating to, catches from vessels on the CP-IUU Vessel List intended to circumvent this conservation measure.
- 19. The Executive Secretary shall place the CP-IUU Vessel List approved by the Commission on the public section of the CCAMLR website. Furthermore, the Executive Secretary shall communicate the CP-IUU Vessel List to the FAO and appropriate regional fisheries organisations to enhance cooperation between CCAMLR and these organisations for the purposes of preventing, deterring and eliminating IUU fishing.
- 20. The Executive Secretary shall circulate to non-Contracting Parties cooperating with the Commission by participating in the CDS the CP-IUU Vessel List, together with the request that, to the extent possible in accordance with their applicable laws and regulations, they do not register vessels that have been placed on the List unless they are removed from the List by the Commission.
- 21. If Contracting Parties obtain new or changed information for vessels on the CP-IUU Vessel List in relation to the details in paragraphs 16(i) to (vii), they shall notify the Executive Secretary who shall place a notification on the secure section of the CCAMLR website and advise all Contracting Parties of the notification. If there are no comments on the information within seven (7) days, the Executive Secretary will revise the CP-IUU Vessel List.
- 22. Without prejudice to their rights to take proper action consistent with international law, Contracting Parties should not take any trade measures or other sanctions which are inconsistent with their international obligations against vessels using as the basis for the action the fact that the vessel or vessels have been included in the Draft CP-IUU Vessel List drawn up by the Executive Secretary, pursuant to paragraph 6.
- 23. The Chair of the Commission shall request the Contracting Parties identified pursuant to paragraph 1 to take all necessary measures to avoid diminishing the effectiveness of CCAMLR conservation measures resulting from their vessels' activities, and to advise the Commission of actions taken in that regard.

- 24. The Commission shall review, at subsequent CCAMLR annual meetings, as appropriate, action taken by those Contracting Parties to which requests have been made pursuant to paragraph 23, and identify those which have not rectified their activities.
- 25. The Commission shall decide appropriate measures to be taken in respect to *Dissostichus* spp. so as to address these issues with those identified Contracting Parties. In this respect, Contracting Parties may cooperate to adopt appropriate multilaterally agreed trade-related measures, consistent with their obligations as members of the World Trade Organization, that may be necessary to prevent, deter and eliminate the IUU activities identified by the Commission. Multilateral trade-related measures may be used to support cooperative efforts to ensure that trade in *Dissostichus* spp. and its products does not in any way encourage IUU fishing or otherwise diminish the effectiveness of CCAMLR's conservation measures which are consistent with the United Nations Convention on the Law of the Sea 1982.

CONSERVATION MEASURE 10-07 (2009)	Species	all
Scheme to promote compliance by non-Contracting Party	Area	all
vessels with CCAMLR conservation measures	Season	all
vessels with CCAPILIK conselvation measures	Gear	all

The Commission,

- <u>Convinced</u> that illegal, unreported and unregulated (IUU) fishing compromises the objective of the Convention,
- <u>Aware</u> that a significant number of vessels registered to non-Contracting Parties are engaged in activities which diminish the effectiveness of CCAMLR conservation measures,
- <u>Recalling</u> that Contracting Parties are required to cooperate in taking appropriate action to deter any activities which are not consistent with the objective of the Convention,
- <u>Resolved</u> to reinforce its integrated administrative and political measures aimed at eliminating IUU fishing in the Convention Area,

hereby adopts the following conservation measure in accordance with Article IX.2(i) of the Convention:

- 1. The Contracting Parties request non-Contracting Parties to cooperate fully with the Commission with a view to ensuring that the effectiveness of CCAMLR conservation measures is not undermined.
- 2. At each annual meeting the Commission shall identify those non-Contracting Parties whose vessels are engaged in IUU fishing activities in the Convention Area that threaten to undermine the effectiveness of CCAMLR conservation measures, and shall establish a list of such vessels (NCP-IUU Vessel List), in accordance with the procedures and criteria set out hereafter.

- 10-07
- 3. This identification shall be documented, *inter alia*, on reports relating to the application of Conservation Measure 10-03, trade information obtained on the basis of the implementation of Conservation Measure 10-05 and relevant trade statistics such as Food and Agriculture Organization of the United Nations (FAO) and other national or international verifiable statistics, as well as any other information obtained from Port States and/or gathered from the fishing grounds which is suitably documented.
- 4. A non-Contracting Party vessel which has been sighted engaging in fishing activities in the Convention Area or which has been denied port access, landing or transhipment in accordance with Conservation Measure 10-03 is presumed to be undermining the effectiveness of CCAMLR conservation measures. In the case of any transhipment activities involving a sighted non-Contracting Party vessel inside or outside the Convention Area, the presumption of undermining the effectiveness of CCAMLR conservation measures applies to any other non-Contracting Party vessel which has engaged in such activities with that vessel.
- 5. When a non-Contracting Party vessel referred to in paragraph 4 enters a port of any Contracting Party, it shall be inspected by authorised Contracting Party officials in accordance with Conservation Measure 10-03 and shall not be allowed to land or tranship any fish species subject to CCAMLR conservation measures it might be holding on board unless the vessel establishes that the fish were caught in compliance with all relevant CCAMLR conservation measures and requirements under this Convention.
- 6. A Contracting Party which sights a non-Contracting Party vessel engaging in fishing activities in the Convention Area or denies a non-Contracting Party port access, landing or transhipment under paragraph 5 shall attempt to inform the vessel that it is presumed to be undermining the effectiveness of CCAMLR conservation measures, and that this information will be distributed to the Executive Secretary, all Contracting Parties and the Flag State of the vessel.
- Information regarding such sightings or denial of port access, landings or 7. transhipments, and the result of all inspections conducted in the ports of Contracting Parties, and any subsequent action shall be transmitted within one business day to the Commission in accordance with Article XXII of the Convention. The Executive Secretary shall transmit this information to all Contracting Parties, within one business day of receiving it, and to the Flag State of the vessel concerned as soon as possible and to appropriate regional fisheries organisations. At this time, the Executive Secretary shall, in consultation with the Chair of the Commission, request the Flag State concerned that, where appropriate, measures be taken in accordance with its applicable laws and regulations to ensure that the vessel desists from any activities that undermine the effectiveness of CCAMLR conservation measures, and that the Flag State report back to CCAMLR on the results of such enquiries and/or on the measures it has taken in respect of the vessel. The other Contracting Parties and non-Contracting Parties cooperating with the Commission by participating in the Catch Documentation Scheme for *Dissostichus* spp. (CDS) shall be invited to communicate any information available to them in respect of the vessels referred to above, including their ownership, operators and their trade activities.

- 8. Where a Contracting Party obtains information that a non-Contracting Party vessel has engaged in activities set out in paragraph 9, it shall submit a report containing this information, within 30 days of having become aware of it, to the Executive Secretary (including where such information has already been transmitted under paragraph 7). Contracting Parties shall indicate that the information is provided for the purposes of considering whether to include the vessel concerned in the NCP-IUU Vessel List under Conservation Measure 10-07. In addition, the Contracting Party may also submit the report directly to the non-Contracting Party concerned. The Executive Secretary shall promptly forward the information to the non-Contracting Party concerned, indicating that it has been provided for the purposes of considering whether to include the vessel concerned in the NCP-IUU Vessel List under Conservation Measure 10-07. The Executive Secretary shall request that the Flag State take action to prevent the vessel undertaking any activities that undermine the effectiveness of CCAMLR conservation measures and that the Flag State report back to CCAMLR on the measures it has taken in respect of the vessel concerned. The Executive Secretary shall circulate the information and any report from the Flag State to all other Contracting Parties as soon as possible.
- 9. In order for a non-Contracting Party's vessel to be included in the NCP-IUU Vessel List, there must be evidence, gathered in accordance with paragraphs 3 and 8, that the vessel has:
  - (i) been sighted engaging in fishing activities in the CAMLR Convention Area; or
  - (ii) been denied port access, landing or transhipment in accordance with Conservation Measure 10-03; or
  - (iii) transhipped or participated in joint fishing operations with, supported or resupplied other vessels identified by CCAMLR as carrying out IUU fishing activities (i.e. vessels on the NCP-IUU Vessel List or the CP-IUU Vessel List established under Conservation Measure 10-06); or
  - (iv) failed to provide, when required under Conservation Measure 10-05, a valid catch document for *Dissostichus* spp.; or
  - (v) engaged in fishing activities in a manner that undermines the attainment of the objectives of the Convention in waters adjacent to islands within the area to which the Convention applies over which the existence of State sovereignty is recognised by all Contracting Parties, in the terms of the statement made by the Chairman on 19 May 1980; or
  - (vi) engaged in fishing activities contrary to any other CCAMLR conservation measures in a manner that undermines the attainment of the objectives of the Convention according to Article XXII of the Convention.

Draft NCP-IUU Vessel List

10. The Executive Secretary shall, before 1 July of each year, draw up a draft list ('the Draft NCP-IUU Vessel List'), listing all non-Contracting Party vessels that, on the basis of the information gathered in accordance with paragraphs 3 and 8 and any other

information that the Executive Secretary might have obtained in relation thereto, might be presumed to have engaged in any of the activities referred to in paragraph 9 during the period beginning 30 days before the start of the previous CCAMLR annual meeting. The Draft NCP-IUU Vessel List shall be distributed immediately to the non-Contracting Parties concerned and to all Contracting Parties.

11. The Executive Secretary shall invite non-Contracting Parties whose vessels are included in the Draft NCP-IUU Vessel List to transmit their comments to the Executive Secretary before 1 September, including verifiable VMS data and other supporting information showing that the vessels listed have not engaged in the activities which led to their inclusion in the Draft NCP-IUU Vessel List.

Provisional NCP-IUU Vessel List

- 12. The Executive Secretary shall create a new list ('the Provisional NCP-IUU Vessel List') which shall comprise the Draft NCP-IUU Vessel List and all information received pursuant to paragraph 11. Before 1 October, the Executive Secretary shall transmit the Provisional NCP-IUU Vessel List, the NCP-IUU Vessel List agreed at the previous CCAMLR annual meeting, and any evidence or documented information received since that meeting regarding vessels on the Provisional NCP-IUU Vessel List or the NCP-IUU Vessel List to all Contracting Parties and non-Contracting Parties cooperating with the Commission by participating in the CDS. The Executive Secretary shall at the same time:
  - (i) request non-Contracting Parties cooperating with the Commission by participating in the CDS that, to the extent possible in accordance with their applicable laws and regulations, they do not register or de-register vessels that have been placed on the List until such time as the Commission has had the opportunity to consider the List and has made its determination;
  - (ii) invite non-Contracting Parties cooperating with the Commission by participating in the CDS to submit any evidence or documented information regarding vessels on the Provisional NCP-IUU Vessel List and NCP-IUU Vessel List, at the latest 30 days before the start of the next CCAMLR annual meeting. Where the incident occurs within the month preceding the next CCAMLR annual meeting, evidence or documented information should be provided as soon as possible;
  - (iii) transmit the Provisional NCP-IUU Vessel List and any evidence or documented information received regarding vessels on that List to all non-Contracting Parties whose vessels are included in the List and who are not non-Contracting Parties cooperating with the Commission by participating in the CDS.
- 13. Contracting Parties shall take all necessary measures, to the extent possible in accordance with their applicable laws and regulations, in order that:
  - they do not register vessels that have been placed on the Provisional NCP-IUU Vessel List until such time as the Commission has had the opportunity to examine the List and has made its determination;

(ii) if they do de-register a vessel on the Provisional NCP-IUU Vessel List they inform, where possible, the Executive Secretary of the proposed new Flag State of the vessel, whereupon the Executive Secretary shall inform that State that the vessel is on the Provisional NCP-IUU Vessel List and urge that State not to register the vessel.

Proposed and Final NCP-IUU Vessel List

- 14. Contracting Parties shall submit to the Executive Secretary any additional information which might be relevant for the establishment of the NCP-IUU Vessel List within 30 days of having become aware of such information and at the latest 30 days before the start of the CCAMLR annual meeting. A report containing this information shall be submitted in the format set out in paragraph 20, and Contracting Parties shall indicate that the information is provided for the purposes of considering whether to include the vessel concerned in the NCP-IUU Vessel List under Conservation Measure 10-07. The Executive Secretary shall collate all information received and, where this has not been provided in relation to a vessel, attempt to obtain the information in paragraphs 20(i) to (vii).
- 15. The Executive Secretary shall circulate to Contracting Parties, at the latest 30 days before the start of the CCAMLR annual meeting, all evidence or documented information received under paragraphs 12 and 13, together with any other evidence or documented information received in terms of paragraphs 3 and 8.
- 16. At each CCAMLR annual meeting, the Standing Committee on Implementation and Compliance (SCIC) shall, by consensus:
  - (i) adopt a Proposed NCP-IUU Vessel List, following consideration of the Provisional NCP-IUU Vessel List and information and evidence circulated under paragraph 14. The Proposed NCP-IUU Vessel List shall be submitted to the Commission for approval;
  - (ii) recommend to the Commission which, if any, vessels should be removed from the NCP-IUU Vessel List adopted at the previous CCAMLR annual meeting, following consideration of that List and information and evidence circulated under paragraph 14.
- 17. SCIC shall include a vessel on the Proposed NCP-IUU Vessel List only if one or more of the criteria in paragraph 9 have been satisfied.
- 18. SCIC shall recommend that the Commission should remove a vessel from the NCP-IUU Vessel List if the non-Contracting Party proves that:
  - (i) the vessel did not take part in the activities described in paragraph 9 which led to the inclusion of the vessel in the NCP-IUU Vessel List; or
  - (ii) it has taken effective action in response to the activities in question, including prosecution and imposition of sanctions of adequate severity; or
  - (iii) the vessel has changed ownership including beneficial ownership if known to be distinct from the registered ownership and that the new owner can establish the

previous owner no longer has any legal, financial, or real interests in the vessel, or exercises control over it and that the new owner has not participated in IUU fishing; or

- (iv) it has taken measures considered sufficient to ensure the granting of the right to the vessel to fly its flag will not result in IUU fishing.
- 19. In order to facilitate the work of SCIC and the Commission, the Executive Secretary shall prepare a paper for each CCAMLR annual meeting, summarising and annexing all the information, evidence and comments submitted in respect of each vessel to be considered.
- 20. The Draft NCP-IUU Vessel List, Provisional NCP-IUU Vessel List, Proposed NCP-IUU Vessel List and the NCP-IUU Vessel List shall contain the following details:
  - (i) name of vessel and previous names, if any;
  - (ii) flag of vessel and previous flags, if any;
  - (iii) owner of vessel and previous owners including beneficial owners, if any;
  - (iv) operator of vessel and previous operators, if any;
  - (v) call sign of vessel and previous call signs, if any;
  - (vi) Lloyds/IMO number;
  - (vii) photographs of the vessel, where available;
  - (viii) date vessel was first included on the NCP-IUU Vessel List;
  - (ix) summary of activities which justify inclusion of the vessel in the List, together with references to all relevant documents informing of and evidencing those activities;
  - (x) date and location of subsequent sightings of the vessel in the Convention Area, if any, and of any other related activities performed by the vessel contrary to CCAMLR conservation measures;
  - (xi) an indication of whether the Flag State of the vessel has given permission to one or several Contracting parties to inspect the vessel.
- 21. On approval of the NCP-IUU Vessel List, the Commission shall request non-Contracting Parties whose vessels appear thereon to take all necessary measures to address these activities, including if necessary, the withdrawal of the registration or of the fishing licences of these vessels, the nullification of the relevant catch documents and denial of further access to the CDS, and to inform the Commission of the measures taken in this respect.

- 22. Contracting Parties shall take all necessary measures, subject to and in accordance with their applicable laws and regulations and international law, in order that:
  - (i) the issuance of a licence to vessels on the NCP-IUU Vessel List to fish in waters under their fisheries jurisdiction is prohibited;
  - (ii) fishing vessels, support vessels, refuel vessels, mother-ships and cargo vessels flying their flag do not in any way assist vessels on the NCP-IUU Vessel List by participating in any transhipment or joint fishing operations, supporting or resupplying such vessels;
  - (iii) vessels on the NCP-IUU Vessel List should be denied access to ports unless for the purpose of enforcement action or for reasons of *force majeure* or for rendering assistance to vessels, or persons on those vessels, in danger or distress. Vessels allowed entry to port are to be inspected in accordance with relevant conservation measures;
  - (iv) where port access is granted to such vessels:
    - (a) documentation and other information, including DCDs where relevant are examined, with a view to verifying the area in which the catch was taken; and where the origin cannot be adequately verified, the catch is detained or any landing or transhipment of the catch is refused; and
    - (b) where possible
      - i. in the event catch is found to be taken in contravention of CCAMLR conservation measures, catch is confiscated;
      - ii. all support to such vessels, including non-emergency refuelling, resupplying and repairs is prohibited;
  - (v) the chartering of vessels on the NCP-IUU Vessel List is prohibited;
  - (vi) granting of their flag to vessels on the NCP-IUU Vessel List is refused;
  - (vii) imports, exports and re-exports of *Dissostichus* spp. from vessels on the NCP-IUU Vessel List are prohibited;
  - (viii) 'Export or Re-export Government Authority Validation' is not certified when the shipment (of *Dissostichus* spp.) is declared to have been caught by any vessel on the NCP-IUU Vessel List;
  - (ix) importers, transporters and other sectors concerned are encouraged to refrain from dealing with and from transhipping of fish caught by vessels on the NCP-IUU Vessel List;
  - (x) any appropriate information which is suitably documented is collected and submitted to the Executive Secretary, to be forwarded to Contracting Parties and non-Contracting Parties, entities or fishing entities cooperating with the Commission by participating in the CDS, with the aim of detecting, controlling

10-07

and preventing the importation or exportation of, and other trade-related activities relating to, catches from vessels on the NCP-IUU Vessel List intended to circumvent this conservation measure.

- 23. The Executive Secretary shall place the NCP-IUU Vessel List approved by the Commission on the public section of the CCAMLR website. Furthermore, the Executive Secretary shall communicate the NCP-IUU Vessel List to the FAO and appropriate regional fisheries organisations to enhance cooperation between CCAMLR and these organisations for the purposes of preventing, deterring and eliminating IUU fishing.
- 24. The Executive Secretary shall circulate to non-Contracting Parties cooperating with the Commission by participating in the CDS the NCP-IUU Vessel List, together with the request that, to the extent possible in accordance with their applicable laws and regulations, they do not register vessels that have been placed on the List unless they are removed from the List by the Commission.
- 25. If Contracting Parties obtain new or changed information for vessels on the NCP-IUU Vessel List in relation to the details in paragraphs 20(i) to (vii), they shall notify the Executive Secretary who shall place a notification on the secure section of the CCAMLR website and advise all Contracting Parties and the non-Contracting Party concerned of the notification. If there are no comments on the information within seven (7) days, the Executive Secretary will revise the NCP-IUU Vessel List.
- 26. Without prejudice to their rights to take proper action consistent with international law, Contracting Parties should not take any trade measures or other sanctions which are inconsistent with their international obligations against vessels using as the basis for the action the fact that the vessel or vessels have been included in the Draft NCP-IUU Vessel List drawn up by the Executive Secretary, pursuant to paragraph 10.
- 27. The Chair of the Commission shall request the non-Contracting Parties identified pursuant to paragraph 1 to take all necessary measures to avoid diminishing the effectiveness of CCAMLR conservation measures resulting from their vessels' activities, including, if necessary, withdrawal of a vessel's registration or fishing licence, nullification of the relevant CDS documents and denial of further access to the CDS, and to advise the Commission of actions taken in that regard.
- 28. Contracting Parties shall jointly and/or individually request non-Contracting Parties identified pursuant to paragraph 2 to cooperate fully with the Commission in order to avoid diminishing the effectiveness of conservation measures adopted by the Commission. Contracting Parties shall notify the CCAMLR Secretariat of any response received from non-Contracting Parties, particularly information on measures taken by non-Contracting Parties to improve the effectiveness of CCAMLR conservation measures. Such information shall be placed online in the password-protected section of the <u>CCAMLR website</u>, under the heading 'SCIC Information/Diplomatic actions undertaken with regard to IUU fishing'. A list of the non-Contracting Parties having authorised one or several Contracting Parties to inspect their vessel(s) in accordance with the CCAMLR System of Inspection, or having reported any other measure taken with regard to vessels flying their flag likely to facilitate their inspection within the CCAMLR Area, shall also be included.

- 29. The Commission shall review, at subsequent CCAMLR annual meetings, as appropriate, action taken by those non-Contracting Parties to which requests have been made pursuant to paragraph 26, and identify those which have not rectified their activities.
- 30. The Commission shall decide appropriate measures to be taken in respect to *Dissostichus* spp. so as to address these issues with those identified non-Contracting Parties. In this respect, Contracting Parties may cooperate to adopt appropriate multilaterally agreed trade-related measures, consistent with their obligations as members of the World Trade Organization, that may be necessary to prevent, deter and eliminate the IUU activities identified by the Commission. Multilateral trade-related measures may be used to support cooperative efforts to ensure that trade in *Dissostichus* spp. and its products does not in any way encourage IUU fishing or otherwise diminish the effectiveness of CCAMLR's conservation measures which are consistent with the United Nations Convention on the Law of the Sea 1982.

CONSERVATION MEASURE 10-08 (2009)	Species	all
Scheme to promote compliance by Contracting Party nationals	Area	all
with CCAMLR conservation measures	Season	all
with CCAWILK conservation measures	Gear	all

The Commission,

- <u>Convinced</u> that illegal, unreported and unregulated (IUU) fishing undermines the objectives of the Convention,
- <u>Concerned</u> that some Flag States do not comply with their obligations regarding jurisdiction and control according to international law in respect of fishing vessels entitled to fly their flag that carry out their activities in the Convention Area, and that as a result these vessels are not under the effective control of such Flag States,
- <u>Aware</u> that the lack of effective control facilitates fishing by these vessels in the Convention Area in a manner that undermines the effectiveness of CCAMLR conservation measures, and can lead to IUU catches of fish and unacceptable levels of incidental mortality of seabirds,
- <u>Concerned</u> that vessels that carry out activities in the Convention Area which do not comply with the CCAMLR conservation measures are benefiting from the support provided by persons subject to the jurisdiction of Contracting Parties, including through participation in transhipment, transport and trade of illegally harvested catches or engagement on board or in the management of these vessels,
- <u>Conscious</u> that, without prejudice to the primacy of the responsibility of the Flag State, taking action in accordance with existing domestic law against individuals who engage in, or support, IUU fishing can be an effective way to confront IUU fishing,
- <u>Mindful</u> of the fact that international corporate structures and financial arrangements are often employed by IUU operators to limit their liability and avoid legitimate acceptable codes of behaviour, Members undertake to encourage and support investigation of such practices,

Noting that the FAO International Plan of Action to Prevent, Deter and Eliminate Illegal, Unreported and Unregulated Fishing calls on States to take measures to discourage nationals subject to their jurisdiction from supporting and engaging in any activity that undermines the effectiveness of international conservation and management measures,

- <u>Recalling</u> that Contracting Parties should cooperate in taking appropriate action to deter any activities which are not consistent with the objective of the Convention,
- <u>Resolved</u> to reinforce its integrated administrative and political measures aimed at eliminating IUU fishing in the Convention Area,

hereby adopts the following conservation measure in accordance with Article IX.2(i) of the Convention:

- 1. Without prejudice to the primacy of the responsibility of the Flag State, the Contracting Parties shall take appropriate measures, subject to, and in accordance with, their applicable laws and regulations:
  - (i) to verify if any of their nationals or any natural or legal persons subject to their jurisdiction are engaged in the activities described in paragraphs 5(i) to (viii) of Conservation Measure 10-06 and 9(i) to (vi) of Conservation Measure 10-07;
  - (ii) to verify if any of their nationals or any natural or legal persons subject to their jurisdiction are responsible for or benefiting from the activities described above (e.g. as operators, effective beneficiaries, owners, logistics and service providers;
  - (iii) take appropriate action in response to any verified activities referred to in paragraphs 1(i) and 1(ii). Such action may include measures to effectively deprive any of the participants in such activities of the benefits obtained and effectively dissuade the actors of further illegal activities.
- 2. Contracting Parties shall cooperate, including by seeking reciprocal and cooperative arrangements for exchange of information, for the purpose of implementing this conservation measure. To this end, relevant agencies of Contracting Parties should designate a contact point through which information on reported activities described in paragraphs 1(i) and 1(ii), including information regarding vessel identification, ownership including beneficial ownership, crew and catch, as well as information regarding relevant domestic legislation and the results of actions taken with regard to the implementation of this conservation measure can be exchanged.
- 3. To assist with the implementation of this conservation measure, Contracting Parties shall submit reports to the CCAMLR Secretariat and the Contracting Parties and non-Contracting Parties cooperating with CCAMLR for the purpose of implementing the Catch Documentation Scheme for *Dissostichus* spp. on the actions and measures taken in accordance with paragraph 1, in a timely fashion. These reports shall be circulated to Parties by the Secretariat in an appropriate way.
- 4. These provisions shall be applicable from 1 July 2008. Contracting Parties may voluntarily decide to implement these provisions prior to this date.

10-08

### **CONSERVATION MEASURE 10-09 (2011)** Notification system for transhipments within the Convention Area

Species	various
Area	various
Season	all
Fishery	various

The Commission,

- <u>Desiring</u> to improve knowledge within CCAMLR of all vessels operating within the Convention Area, and in particular those which offer support to harvesting vessels,
- <u>Noting</u> that an increasing number of vessels are operating within the Convention Area, either engaged directly in harvesting activities or in providing support to those vessels,
- <u>Recognising</u> the need to increase the control over transhipment operations which support the harvesting of species within the Convention Area,
- <u>Concerned</u> that vessels involved in the support of illegal, unreported and unregulated (IUU) fishing may be operating inside the Convention Area,

<u>Taking account</u> of the need to combat IUU fishing activities because they undermine the effectiveness of the conservation measures already adopted by CCAMLR,

hereby adopts the following conservation measure in accordance with Article IX of the Convention:

- 1. This conservation measure applies to all CCAMLR new and exploratory fisheries as well as to those listed in Annex 10-09/A.
- 2. Each Contracting Party as a Flag State shall notify the Secretariat at least 72 hours in advance if any of its vessels intend to tranship<sup>1</sup> within the Convention Area. The Flag State may permit or direct that such notifications be provided by the vessel directly to the Secretariat.
- 3. Paragraph 2 does not apply to vessels licensed by CCAMLR Contracting Parties under Conservation Measure 10-02 within the Convention Area which propose to tranship items other than harvested marine living resources, bait or fuel. In this case, each Contracting Party shall notify the Secretariat at least 2 hours in advance of such transhipment. The Flag State may permit or direct that such notifications be provided by the vessel directly to the Secretariat.
- 4. Notifications of intended transhipment operations under paragraphs 2 or 3 above shall include the following information, for all vessels involved:
  - name and registration number
  - international radio call sign
  - Flag State
  - type of vessels, length, gross registered tonnage (GRT) and carrying capacity
  - proposed time and position, in latitude and longitude, of transhipment.

The notification shall also include details of the type and amount of catches and/or other goods, such as food stores and fuel, involved in the transhipment.

10-09

- 5. The CCAMLR Secretariat shall maintain a list of all such notifications on the passwordprotected part of its website, in a manner consistent with confidentiality requirements notified by CCAMLR Contracting Parties for their vessels.
- 6. For fisheries not covered by the provisions of paragraph 1, CCAMLR Contracting Parties shall provide, as a background paper to the annual meeting of the Commission, a report including details set out in paragraph 4 of all transhipments activities in the Convention Area of the vessels flying their flag, during the previous year.
- 7. No vessel covered by paragraph 1 may tranship with any vessel, within the Convention Area for which prior notification, pursuant to paragraphs 2, 3 and 4 above, has not been given.
  - <sup>1</sup> Transhipment means the transfer of harvested marine living resources and any other goods or materials to or from fishing vessels.

ANNEX 10-09/A

Target species	Statistical subarea/division	Fishing gear
Dissostichus eleginoides	Subarea 48.3 Division 58.5.2	Longline Longline, pot, trawl
Dissostichus spp.	Subarea 48.4	Longline
Champsocephalus gunnari	Subarea 48.3 Division 58.5.2	Trawl Trawl
Crab	Subarea 48.3	Pot
Krill (Euphausia superba)	Subareas 48.1, 48.2, 48.3, 48.4 Divisions 58.4.1, 58.4.2	Trawl, continuous fishing system, pumping to clear codend

### ADDITIONAL FISHERIES TO WHICH THIS CONSERVATION MEASURE APPLIES

### **CONSERVATION MEASURE 10-10 (2015) CCAMLR Compliance Evaluation Procedure**

Species	all
Area	all
Season	all
Gear	all

The Commission,

<u>Recalling</u> that the Commission has adopted a wide range of conservation measures to give effect to the objective of the Convention,

- <u>Noting</u> Article XXI of the Convention which requires Contracting Parties to take appropriate measures within their competence to ensure compliance with the provisions of the Convention and with conservation measures adopted by the Commission,
- <u>Noting</u> that, in accordance with Article X of the Convention, the Commission has undertaken to draw the attention of all Contracting Parties to any activity which, in the opinion of the Commission, affects the implementation by a Contracting Party of the objective of the Convention or the compliance by that Contracting Party with its obligations under the Convention,
- <u>Noting also</u> that, in accordance with international law, as well as Conservation Measures 10-06 and 10-08, Contracting Parties have responsibilities to exercise effective control over their flagged vessels and with respect to their nationals,
- <u>Noting further</u> that, in a responsible, open, transparent and non-discriminatory manner, the Commission should be made aware of all available information that may be relevant to the work of the Commission in identifying and addressing instances of non-compliance with conservation measures,
- <u>Recalling</u> the obligation of Contracting Parties to notify and inform the Secretariat of possible instances of non-compliance and to respond to such instances in accordance with the requirements of existing conservation measures,

hereby adopts the following conservation measure in accordance with Article IX of the Convention:

- 1. Draft CCAMLR Compliance Reports
  - (i) The Secretariat shall compile a Draft CCAMLR Compliance Report using the template in Annex 10-10/A for each Contracting Party where there is a relevant compliance issue. The Draft CCAMLR Compliance Report will cover the period from 1 August to 31 July of the following year. In compiling Draft CCAMLR Compliance Reports, the Secretariat shall take into account appropriate compliance data holdings, as well as data from other relevant sources.
  - (ii) The Secretariat shall circulate to each Contracting Party its respective Draft CCAMLR Compliance Report no later than 75 days before the annual Commission meeting.
  - (iii) In considering its Draft CCAMLR Compliance Report, each Contracting Party shall provide in the 'Additional Information' column in Annex 10-10/A, detailed information relevant to the compliance issues raised in its report. This may include, but is not limited to, any relevant documentary or photographic evidence demonstrating implementation of relevant conservation measures and/or specific actions taken to address any non-compliance. In the 'Additional Information' column, the concerned Contracting Party should also suggest a preliminary compliance status for each compliance issue from Annex 10-10/B, and indicate whether any further action is planned.
  - (iv) Each Contracting Party shall return its Draft CCAMLR Compliance Report incorporating any additional information and suggested compliance status for each

compliance issue to the Secretariat no later than 45 days before the annual Commission meeting. Where no response is received from a Contracting Party under paragraph 1(iii), the Secretariat shall note nil response in the relevant Draft CCAMLR Compliance Report.

- 2. Summary CCAMLR Compliance Report
  - (i) The Secretariat shall prepare a Summary CCAMLR Compliance Report based on the Draft CCAMLR Compliance Reports. This report shall include, *inter alia*, a summary of Contracting Parties' implementation of conservation measures, Contracting Parties' suggested preliminary compliance status and details of whether any further action is planned. The Draft CCAMLR Compliance Reports shall be annexed to the Summary CCAMLR Compliance Report.
  - (ii) The Summary CCAMLR Compliance Report shall be made available on the secure CCAMLR website for consideration no later than 42 days before the annual Commission meeting. As soon as practicable after posting the Summary CCAMLR Compliance Report, the Secretariat shall notify Contracting Parties of its availability.
- 3. Provisional CCAMLR Compliance Report
  - At its annual meeting, SCIC shall consider the Summary CCAMLR Compliance Report, taking into account information received, including pursuant to paragraph 1(iii). SCIC will also consider the circumstances relating to any nil response.
  - (ii) In considering the Summary CCAMLR Compliance Report, SCIC may request any Contracting Parties that have relevant information to provide further additional details, so that SCIC may fully evaluate each compliance issue. This information may include, but is not limited to, any relevant documentary or photographic evidence.
  - (iii) On the basis of the information considered in paragraph 3(i), SCIC shall adopt an annual Provisional CCAMLR Compliance Report by consensus, in which it shall record its findings of non-compliance. The Provisional CCAMLR Compliance Report shall include an assessment of compliance status, in accordance with Annex 10-10/B, 'Compliance Status Categories'. The Provisional CCAMLR Compliance Report shall also include recommendations to the Commission regarding:
    - (a) any remedial action taken, or proposed to be taken, by the Contracting Party;
    - (b) where appropriate, proposals to amend existing conservation measures;
    - (c) priority obligations to be monitored and reviewed; and
    - (d) other responsive action which may be considered by the Commission, as appropriate.

- 4. CCAMLR Compliance Report
  - (i) At its annual meeting, the Commission shall consider the Provisional CCAMLR Compliance Report.
  - (ii) The annual CCAMLR Compliance Report will outline the Commission's response to the recommendations of SCIC in the Provisional CCAMLR Compliance Report.
- 5. Review of Conservation Measure 10-10
  - (i) At its annual meeting, SCIC will consider the effectiveness of this conservation measure in evaluating and addressing non-compliance, and will report to the Commission on its findings and recommendations for improving this conservation measure.

10-10 ANNEX 10-10/A 10-01

# TEMPLATE FOR CCAMLR COMPLIANCE REPORTS DRAFT CCAMLR COMPLIANCE REPORT FOR 1 AUGUST [YEAR] TO 31 JULY [YEAR] [CONTRACTING PARTY]

Conservation measure	<b>Conservation measure implementation</b> <sup>1</sup> (description of what Secretariat records show with respect to implementation of conservation measure, including history) [To be completed by Secretariat]	Additional information (including, but not limited to, further documentary or photographic evidence demonstrating the implementation of conservation measures, specific actions taken/to be taken and expected time frame to effectively address possible non-compliance. Contracting Parties should also include a suggested compliance category from Annex 10-10/B and any proposed further action) [To be completed by Contracting Party]	SCIC comments/ compliance status/ recommended action(s) [To be completed by SCIC]
10-01 Marking of fishing vessels and fishing gear			
10-02 Licensing and inspection obligations of Contracting Parties with regard to their flag vessels operating in the Convention Area			
10-03 Port inspections of vessels carrying toothfish			
10-04 Automated satellite-linked Vessel Monitoring Systems (VMS)			

<sup>1</sup> Not applicable' should be used where a conservation measure does not apply to a Contracting Party.

Conservation measure	<b>Conservation measure implementation</b> (description of what Secretariat records show with respect to implementation of conservation measure, including history) [To be completed by Secretariat]	Additional information (including, but not limited to, further documentary or photographic evidence demonstrating the implementation of conservation measures, specific actions taken/to be taken and expected time frame to effectively address possible non-compliance. Contracting Parties should also include a suggested compliance category from Annex 10-10/B and any proposed further action) [To be completed by Contracting Party]	SCIC comments/ compliance status/ recommended action(s) [To be completed by SCIC]
10-09 Notification system for transhipments within the Convention Area			
23-06 Data reporting system for <i>Euphausia superba</i> fisheries			
23-07 Daily Catch and Effort Reporting System for Exploratory Fisheries, with the exception of exploratory krill fisheries			
24-02 Longline weighting for seabird conservation			
25-02 Minimisation of the incidental mortality of seabirds in the course of longline fishing or longline fishing research in the Convention Area			

Conservation measure	<b>Conservation measure implementation</b> (description of what Secretariat records show with respect to implementation of conservation measure, including history) [To be completed by Secretariat]	Additional information (including, but not limited to, further documentary or photographic evidence demonstrating the implementation of conservation measures, specific actions taken/to be taken and expected timeframe to effectively address possible non-compliance. Contracting Parties should also include a suggested compliance category from Annex 10-10/B and any proposed further action) [To be completed by Contracting Party]	SCIC comments/ compliance status/ recommended action(s) by SCIC]
25-03 Minimisation of the incidental mortality of seabirds and marine mammals in the course of trawl fishing in the Convention Area			
26-01 General environmental protection during fishing			
31-02 General measure for the closure of all fisheries			
41-01 General measures for exploratory fisheries for <i>Dissostichus</i> spp. in the Convention Area			

ANNEX 10-10/B

# COMPLIANCE STATUS CATEGORIES

<b>Compliance status</b> <sup>1</sup>	Criteria	Suggested action
Compliant	Contracting Party fully compliant with obligations	No action required
Partially compliant	Minor infringements evident	Identify non-compliance of a technical or minor nature, or which requires the provision of further actions Identify actions and time frames on matters including amendment to procedures and, in the case of a Contracting Party that requires additional capacity, request technical and capacity-building assistance Resolve implementation gap or misunderstanding If necessary, review conservation measure to address any technical impediments to implementation
Additional information required	Where there exists no/insufficient information for verification Insufficient, unclear or incorrect data Ambiguity or misunderstanding of relevant obligation	Review by SCIC and the Commission and seek further information and action(s) by Contracting Party If necessary, review conservation measure to address any technical impediments to implementation
Non-compliant Seriously, frequently or	Non-compliance with conservation measures of CCAMLR Serious, frequent or persistent non-compliance in relation	Review by SCIC and Commission and recommend further action(s) by Contracting Party Review by SCIC and the Commission and recommend
persistently non-compliant	to breaches of conservation measures which undermines the objectives of CCAMLR	further action(s) by Commission

<b>Compliance status</b> <sup>1</sup>	Criteria	Suggested action
No compliance status assigned	Cases of emergency relating to the safety of a ship and those on board or saving life at sea	No action required

For the purposes of this conservation measure, 'compliance status' refers to Contracting Parties' compliance with the conservation measures listed in Annex 10-10/A and takes account of Contracting Parties' responses and corrective actions to address compliance issues identified. ---

### 21-01

### **CONSERVATION MEASURE 21-01 (2010)**<sup>1,2</sup> Notification that Members are considering initiating a new fishery

Species	all
Area	all
Season	all
Gear	all

The Commission,

- <u>Recognising</u> that in the past, Antarctic fisheries have been initiated in the Convention Area before sufficient information was available upon which to base management advice,
- <u>Noting</u> that in recent years new fisheries have started without adequate information being available to evaluate either the fishery potential or the possible impacts on the target stocks or species dependent on them,
- <u>Believing</u> that without prior notification of a new fishery, the Commission is unable to fulfil its function under Article IX,

hereby adopts the following conservation measure in accordance with Article IX of the Convention:

1. A new fishery, for the purposes of this conservation measure, is a fishery on a species using a particular fishing method in a statistical subarea or division for which:

- (i) information on distribution, abundance, demography, potential yield and stock identity from comprehensive research/surveys or exploratory fishing have not been submitted to CCAMLR; or
- (ii) catch and effort data have never been submitted to CCAMLR; or
- (iii) catch and effort data from the two most recent seasons in which fishing occurred have not been submitted to CCAMLR.
- 2. In addition to those fisheries identified according to paragraph 1, the use of fishing methods in high-seas areas of the Convention Area as specified in Annex 21-01/A will constitute new fisheries and will require approval of the Commission for specific areas before proceeding.
- 3. Any Member proposing to participate in a new fishery shall:
  - (i) notify its intention to the Commission not less than three months in advance of the next regular meeting of the Commission. This notification shall include the information prescribed in paragraph 3 of Conservation Measure 10-02 in respect of vessels proposing to participate in the fishery, with the exception that the notification shall not be required to specify the information referred to in paragraph 3(ii) of Conservation Measure 10-02. Members shall, to the extent practicable, also provide in their notification the additional information detailed in paragraph 4 of Conservation Measure 10-02 in respect to each fishing vessel notified. Members are not hereby exempted from their obligations under Conservation Measure 10-02 to submit any necessary updates to vessel and licence details within the deadline established therein as of issuance of the licence to the vessel concerned;

- (ii) prepare and submit to CCAMLR by a specified date a Fishery Operations Plan for the fishing season, for review by the Scientific Committee and the Commission. The Fishery Operations Plan shall include as much of the following information as the Member is able to provide, so as to assist the Scientific Committee in its preparation of the Data Collection Plan:
  - (a) the nature of the new fishery, including target species, methods of fishing, proposed region and maximum catch levels proposed for the forthcoming season;
  - (b) biological information on the target species from comprehensive research/survey cruises, such as distribution, abundance, demographic data and information on stock identity;
  - (c) details of dependent and related species and the likelihood of their being affected by the proposed fishery;
  - (d) information from other fisheries in the region or similar fisheries elsewhere that may assist in the evaluation of potential yield;
  - (e) if the proposed fishery will be undertaken using bottom trawl gear, information on the known and anticipated impacts of this gear on vulnerable marine ecosystems, including benthos and benthic communities.
- (iii) provide a commitment, in its proposal, to implement any Data Collection Plan developed by the Scientific Committee for the fishery.
- 4. The Member shall not initiate a new fishery pending the process specified in paragraphs 10 and 11 below.
- 5. If a Member proposing to participate in a new fishery fails to submit notification of this proposal to the Commission in accordance with the deadline specified in paragraph 3 above, the Commission shall not consider the proposal, and the Member shall not authorise, under Conservation Measure 10-02, vessels flying its flag to participate in the proposed fishing activities.
- 6. Where such a proposed new fishery includes bottom fishing activities, the Member shall not authorise, under Conservation Measure 10-02, vessels flying their flag to participate in the proposed bottom fishing activities if the procedures outlined in Conservation Measure 22-06, paragraph 7, have not been fully complied with.
- 7. To ensure that adequate information is made available to the Scientific Committee for evaluation, during the period when a fishery is classified as new, the Scientific Committee shall develop (and update annually as appropriate) a Data Collection Plan, which should include research proposals, as appropriate. This shall identify the data needed and describe any operational research actions necessary to obtain the relevant data from the new fishery to enable an assessment of the stock to be made.

- 8. The Data Collection Plan shall include, where appropriate:
  - (i) a description of the catch, effort and related biological, ecological and environmental data required to undertake the evaluations described in paragraph 1, and the date by which such data are to be reported annually to CCAMLR;
  - (ii) a plan for directing fishing effort during the initial phase to permit the acquisition of relevant data to evaluate the fishery potential and the ecological relationships among harvested, dependent and related populations and the likelihood of adverse impacts;
  - (iii) where appropriate, a plan for the acquisition of any other research data by fishing vessels, including activities that may require the cooperative activities of scientific observers and the vessel, as may be required for the Scientific Committee to evaluate the fishery potential and the ecological relationships among harvested, dependent and related populations and the likelihood of adverse impacts;
  - (iv) an evaluation of the time scales involved in determining the responses of harvested, dependent and related populations to fishing activities.
- 9. New fisheries shall be open only to those vessels that are equipped and configured so that they can comply with all relevant conservation measures. A vessel with a confirmed involvement in illegal, unreported or unregulated fishing in respect of Conservation Measures 10-06 and 10-07 shall not be permitted to participate in new fisheries.
- 10. The information provided in accordance with paragraphs 3 to 9, together with any other relevant information, shall be considered by the Scientific Committee, which shall then advise the Commission.
- 11. After its review of the information on the proposed new fishery, taking full account of the recommendations and the advice of the Scientific Committee, the Commission may then take such action as it deems necessary.
  - <sup>1</sup> Except for waters adjacent to the Kerguelen and Crozet Islands
  - <sup>2</sup> Except for waters adjacent to the Prince Edward Islands

ANNEX 21-01/A

### **ADDITIONAL FISHING METHODS**

Bottom trawling in high-seas areas of the Convention Area.

### **CONSERVATION MEASURE 21-02 (2015)**<sup>1,2</sup> **Exploratory fisheries**

Species	all
Area	all
Season	all
Gear	all

The Commission,

- <u>Recognising</u> that in the past, some Antarctic fisheries had been initiated and subsequently expanded in the Convention Area before sufficient information was available upon which to base management advice,
- <u>Agreeing</u> that exploratory fishing should not be allowed to expand faster than the acquisition of information necessary to ensure that the fishery can and will be conducted in accordance with the principles set forth in Article II,

hereby adopts the following conservation measure in accordance with Article IX of the Convention:

- 1. For the purposes of this conservation measure, exploratory fisheries are defined as follows:
  - (i) an exploratory fishery shall be defined as a fishery that was previously classified as a 'new fishery', as defined by Conservation Measure 21-01;
  - (ii) an exploratory fishery shall continue to be classified as such until sufficient information is available:
    - (a) to evaluate the distribution, abundance and demography of the target species, leading to an estimate of the fishery's potential yield;
    - (b) to review the fishery's potential impacts on dependent and related species;
    - (c) to allow the Scientific Committee to formulate and provide advice to the Commission on appropriate harvest catch levels, as well as effort levels and fishing gear, where appropriate.
- 2. To ensure that adequate information is made available to the Scientific Committee for evaluation, during the period when a fishery is classified as exploratory, the Scientific Committee shall develop (and update annually as appropriate) a Data Collection Plan, which should include research proposals, as appropriate. This plan shall identify the data needed and describe any operational research actions necessary to obtain the relevant data from the exploratory fishery to enable an assessment of the stock to be made.
- 3. The Data Collection Plan shall include, where appropriate:
  - (i) a description of the catch, effort and related biological, ecological and environmental data required to undertake the evaluations described in paragraph 1(ii), and the date by which such data are to be reported annually to CCAMLR;

- (ii) a plan for directing fishing effort during the exploratory phase to permit the acquisition of relevant data to evaluate the fishery potential and the ecological relationships among harvested, dependent and related populations and the likelihood of adverse impacts;
- (iii) where appropriate, a plan for the acquisition of any other research data by fishing vessels, including activities that may require the cooperative activities of scientific observers and the vessel, as may be required for the Scientific Committee to evaluate the fishery potential and the ecological relationships among harvested, dependent and related populations and the likelihood of adverse impacts;
- (iv) an evaluation of the timescales involved in determining the responses of harvested, dependent and related populations to fishing activities.
- 4. The Commission shall annually determine a precautionary catch limit at a level not substantially above that necessary to obtain the information specified in the Data Collection Plan and required to undertake the evaluations described in paragraph 1(ii).
- 5. A Member intending to fish pursuant to this conservation measure may only notify in respect to vessels flying its flag or that of another CCAMLR Member at the time of the notification<sup>3</sup>.
- 6. Any Member proposing to participate in an exploratory fishery shall, by 1 June<sup>4</sup> prior to the season in which it intends to fish:
  - (i) notify its intention to the Commission by submitting, to the Secretariat, a notification that includes the information prescribed in paragraph 3 of Conservation Measure 10-02 in respect of vessels proposing to participate in the fishery, with the exception that the notification shall not be required to specify the information referred to in paragraph 3(ii) of Conservation Measure 10-02. Members shall, to the extent practicable, also provide in their notification the additional information detailed in paragraph 4 of Conservation Measure 10-02 in respect to each fishing vessel notified. Members are not hereby exempted from their obligations under Conservation Measure 10-02 to submit any necessary updates to vessel and licence details within the deadline established therein as of issuance of the licence to the vessel concerned;
  - (ii) as part of any notification, prepare and submit to the Secretariat by 1 June a Fishery Operations Plan for the fishing season, for review by WG-SAM, WG-EMM, WG-FSA, the Scientific Committee and the Commission. Fishery Operations Plans submitted after 1 June will not be considered by the Working Groups on Statistics, Assessments and Modelling (WG-SAM), Ecosystem Monitoring and Management (WG-EMM), Fish Stock Assessment (WG-FSA), the Scientific Committee or the Commission. The Fishery Operations Plan shall include as much of the following information as the Member is able to provide, so as to assist the Scientific Committee in its preparation of the Data Collection Plan:
    - (a) the nature of the exploratory fishery, including target species, methods of fishing, proposed region and maximum catch levels proposed for the forthcoming season;

- (b) specification<sup>5</sup> and full description<sup>6,7</sup> of the types of fishing gear to be used;
- (c) biological information on the target species from comprehensive research/survey cruises, such as distribution, abundance, demographic data and information on stock identity;
- (d) details of dependent and related species and the likelihood of their being affected by the proposed fishery;
- (e) information from other fisheries in the region or similar fisheries elsewhere that may assist in the evaluation of potential yield;
- (f) if the proposed fishery will be undertaken using bottom trawl gear, information on the known and anticipated impacts of this gear on vulnerable marine ecosystems, including benthos and benthic communities;
- (iii) for notifications for participation in exploratory fisheries for *Dissostichus* spp. in Statistical Subarea 48.6 and Statistical Divisions 58.4.1, 58.4.2 and 58.4.3a, prepare and submit to the Secretariat a Research Plan for review by WG-SAM, WG-FSA, the Scientific Committee and Commission. Research Plans shall be reported in accordance with the format of Conservation Measure 24-01, Annex 24-01/A, format 2. Research plans not submitted to the Secretariat by 1 June will not be considered by WG-SAM or the Scientific Committee;
- (iv) provide a commitment, in its proposal, to implement any Data Collection Plan developed by the Scientific Committee for the fishery.
- 7. On the basis of the information submitted in accordance with paragraph 6, and taking into account the advice and evaluation provided by the Scientific Committee and the Standing Committee on Implementation and Compliance (SCIC), the Commission shall annually consider adoption of relevant conservation measures for each exploratory fishery.
- 8. Only the notifications containing all the information submitted in accordance with paragraph 6, by 1 June, shall be included in the annual report of fisheries notifications prepared by the Secretariat to be considered by the Commission.
- 9. The Secretariat shall, via Commission Circular, remind Members of the deadline and process for submitting notifications at least 30 days prior to the deadline, and again at least one week prior to the deadline. Reminders will also be sent, via email, to the notification contacts that have been nominated by Members.
- 10. If a Member proposing to participate in an exploratory fishery fails to submit a notification of this proposal to the Commission in accordance with the deadline and all other requirements specified in paragraph 6, the Member shall not authorise, under Conservation Measure 10-02, vessels flying its flag to participate in the proposed fishing activities.
- 11. Notwithstanding paragraph 8, Members shall be entitled under Conservation Measure 10-02 to authorise participation in an exploratory fishery by a vessel other than that identified by the Commission in accordance with paragraph 6 if the notified vessel

is prevented from participation due to legitimate operational or *force majeure* reasons. In such circumstances, the Member concerned shall immediately inform the Secretariat thereof, providing:

- (i) full details of the intended replacement vessel(s) as prescribed in paragraph 6(i);
- (ii) a comprehensive account of the reasons justifying the replacement and any relevant supporting evidence or references;
- (iii) specification and full description of the types of fishing gear to be used by the replacement vessel.

The Secretariat shall immediately circulate this information to all Members.

- 12. Where such a proposed exploratory fishery includes bottom fishing activities, the Member shall not authorise, under Conservation Measure 10-02, vessels flying their flag to participate in the proposed bottom fishing activities if the procedures outlined in Conservation Measure 22-06, paragraph 7, have not been fully complied with.
- 13. Members whose vessels participate in exploratory fisheries in accordance with paragraphs 6 and/or 11 shall:
  - (i) only use the types of fishing gear specified under paragraph 6(ii)(b) in the Fishery Operations Plan for the vessel notified, or under paragraph 11(iii) for any replacement vessel;
  - (ii) prohibit their vessel(s) from using fishing gear types other than those which were notified for a fishing season unless the gear change is required under research approved by the Scientific Committee for that vessel in that season;
  - (iii) ensure that their vessels are equipped and configured so that they can comply with all relevant conservation measures;
  - (iv) ensure that each vessel carries a CCAMLR-designated scientific observer to collect data in accordance with the Data Collection Plan, and to assist in collecting biological and other relevant data;
  - (v) annually (by the specified date) submit to CCAMLR the data specified by the Data Collection Plan;
  - (vi) be prohibited from continuing participation in the relevant exploratory fishing if the data specified in the Data Collection Plan have not been submitted to CCAMLR for the most recent season in which fishing occurred, until the relevant data have been submitted to CCAMLR and the Scientific Committee has been allowed an opportunity to review the data.
- 14. A vessel on either of the IUU Vessel Lists established under Conservation Measures 10-06 and 10-07 shall not be permitted to participate in exploratory fisheries.
- 15. Notifications for exploratory fisheries pursuant to the provisions above shall be subject to an administrative cost-recovery scheme and shall therefore be accompanied by a

payment per vessel, the amount and refundable component of which shall be decided by the Commission, as well as the conditions and modalities according to which such payment shall be made.

- <sup>1</sup> Except for waters adjacent to the Kerguelen and Crozet Islands
- <sup>2</sup> Except for waters adjacent to the Prince Edward Islands
- <sup>3</sup> Consistent with Conservation Measure 10-02, any vessel notified would need to be flagged to the notifying Member before entering the fishery.
- <sup>4</sup> This deadline allows notifications to be considered by the Scientific Committee's working groups as appropriate. The working groups will review notifications and advise whether notifications for exploratory fisheries meet the scientific requirements, and whether a notifying Member is required to submit additional information (e.g. further detail in the Research Plan) for consideration by the Scientific Committee.
- <sup>5</sup> For example, integrated weight longline, Spanish longline, trotline, trawl, continuous trawl or pot.
- <sup>6</sup> For example, snood length, hook spacing, number of hooks per cluster, cluster spacing, net dimensions, trawl-door type, size and weight, footrope dimensions and type, net opening, pumping volume, pot dimensions and any factors affecting gear selectivity.
- <sup>7</sup> In accordance with CM 21-03, Annex 21-03/A, for krill fisheries.

CONSERVATION MEASURE 21-03 (2015)	Species	krill
Notifications of intent to participate in a fishery	Area	all
for Euphausia superba	Season	all
	Gear	all

- 1. In order for the Scientific Committee to thoroughly study the notifications to fish for krill for the coming season, all Members of the Commission intending to fish for krill in the Convention Area shall notify the Secretariat of their intention not later than 1 June prior to the annual meeting of the Commission, immediately prior to the season in which they intend to fish, using the pro formas in Annex 21-03/A and Annex 21-03/B.
- 2. This notification shall include the information prescribed in paragraph 3 of Conservation Measure 10-02 in respect of each vessel proposing to participate in the fishery, with the exception that the notification shall not be required to specify the information referred to in paragraph 3(ii) of Conservation Measure 10-02. Members shall, to the extent practicable, also provide in their notification the additional information detailed in paragraph 4 of Conservation Measure 10-02 in respect to each fishing vessel notified. Members are not hereby exempted from their obligations under Conservation Measure 10-02 to submit any necessary updates to vessel and licence details within the deadline established therein as of issuance of the licence to the vessel concerned.
- 3. A Member intending to fish pursuant to this conservation measure may only notify in respect to vessels flying its flag or that of another CCAMLR Member at the time of the notification<sup>1</sup>.
- 4. Only notifications containing all of the information required by paragraphs 1 and 2, and submitted by 1 June, shall be included in the annual report of fisheries notifications prepared by the Secretariat and considered by the Commission.

- 5. The Secretariat shall, via Commission Circular, remind Members of the deadline and process for submitting notifications at least 30 days prior to the deadline, and again at least one week prior to the deadline. Reminders will also be sent, via email, to the notification contacts that have been nominated by Members.
- 6. If a Member proposing to participate in a krill fishery fails to submit notification of this proposal to the Commission in accordance with the deadline and all other requirements of paragraphs 1 and 2 above, the Member shall not authorise, under Conservation Measure 10-02, vessels flying its flag to participate in the proposed fishing activities.
- 7. Notwithstanding paragraph 4, Members shall be entitled under Conservation Measure 10-02 to authorise participation in a krill fishery by a vessel other than that notified to the Commission in accordance with paragraphs 1 and 2, if the notified vessel is prevented from participation due to legitimate operational reasons or *force majeure*. In such circumstances the Member concerned shall immediately inform the Secretariat providing:
  - (i) full details of the intended replacement vessel(s) as prescribed in paragraph 2;
  - (ii) a comprehensive account of the reasons justifying the replacement and any relevant supporting evidence or references.

The Secretariat shall immediately circulate this information to all Members.

- 8. A vessel on either of the IUU Vessel Lists established under Conservation Measures 10-06 and 10-07 shall not be permitted to participate in krill fisheries.
- 9. The Secretariat shall provide the Commission and its relevant subsidiary bodies with information regarding substantial discrepancies between notifications and actual catches in the krill fishery in the latest season.
  - <sup>1</sup> Consistent with Conservation Measure 10-02, any vessel notified would need to be flagged to the notifying Member before entering the fishery.

ANNEX 21-03/A

### NOTIFICATION OF INTENT TO PARTICIPATE IN A FISHERY FOR EUPHAUSIA SUPERBA

### **General information**

Member: \_\_\_\_\_\_ Fishing season: \_\_\_\_\_\_ Name of vessel: \_\_\_\_\_\_ Expected level of catch (tonnes of green weight) \_\_\_\_\_ Vessel's daily processing capacity (tonnes of green weight):

Intended fishing subareas and divisions

*This conservation measure applies to notifications of intentions to fish for krill in Statistical Subareas 48.1, 48.2, 48.3 and 48.4 and Statistical Divisions 58.4.1 and 58.4.2. Intentions to fish for krill in other subareas and divisions must be notified under Conservation Measure 21-02.* 

Subarea/division	Tick the appropriate boxes
48.1	
48.2	
48.3	
48.4	
58.4.1	
58.4.2	

Fishing technique: Tick the appropriate boxes

- □ Conventional trawl
- □ Continuous fishing system
- □ Pumping to clear codend
- □ Other method: Please specify

### Product types and methods for direct estimation of green weight of krill caught

Product type	Method for direct estimation of green weight of krill caught, where relevant (refer to Annex $21-03/B$ ) <sup>1</sup>
Whole frozen	
Boiled	
Meal	
Oil	
Other product, please specify	

<sup>1</sup> If the method is not listed in Annex 21-03/B, then please describe in detail \_\_\_\_\_

### Net configuration

Net measurements	Net 1	Net 2	Other net(s)
Net-mouth opening height (m)			
Net-mouth opening width (m)			
Total net length (m) including codend, measured along the centreline of the net			
Codend-mouth opening height (m)			
Codend-mouth opening width (m)			
Codend length (m)			
Codend mesh size (mm; stretched mesh)			

### Net diagram(s):

For each net used, or any change in net configuration, refer to the relevant net diagram in the CCAMLR fishing gear library if available (<u>www.ccamlr.org/node/74407</u>), or submit a detailed diagram and description to the forthcoming meeting of WG-EMM. Net diagrams must include:

- 1. Length and width of each trawl panel (in sufficient detail to allow calculation of the angle of each panel with respect to water flow.)
- 2. Mesh size (inside measurement of stretched mesh based on the procedure in Conservation Measure 22-01), shape (e.g. diamond shape) and material (e.g. polypropylene).
- 3. Mesh construction (e.g. knotted, fused).
- 4. Details of streamers used inside the trawl (design, location on panels, indicate 'nil' if streamers are not in use); streamers prevent krill fouling the mesh or escaping.

### Marine mammal exclusion device

Device diagram(s):

For each type of device used, or any change in device configuration, refer to the relevant diagram in the CCAMLR fishing gear library if available (<u>www.ccamlr.org/node/74407</u>), or submit a detailed diagram and description to the forthcoming meeting of WG-EMM.

### Collection of acoustic data

Provide information on the echosounders and sonars used by the vessel.

Type (e.g. echosounder, sonar)		
Manufacturer		
Model		
Transducer frequencies (kHz)		

Outline steps which will be taken to collect acoustic data to provide information on the distribution and abundance of Euphausia superba and other pelagic species such as myctophilds and salps (SC-CAMLR-XXX, paragraph 2.10).

# **ANNEX 21-03/B**

# **GUIDELINES FOR ESTIMATING THE GREEN WEIGHT OF KRILL CAUGHT**

Method	Equation (kg)		Parameter		
		Description	Type	Estimation method	Unit
Holding tank volume	<i>W</i> * <i>L</i> * <i>H</i> * <sub>p</sub> *1 000	W = tank width L = tank length $\rho = \text{volume-to-mass conversion factor}$ H = depth of krill in tank	Constant Constant Variable Haul-specific	Measure at the start of fishing Measure at the start of fishing Volume-to-mass conversion Direct observation	m m kg/litre m
Flow meter (1)	$V^*F_{ m krill}^*  m p$	V = volume of krill and water combined $F_{\text{krill}} =$ fraction of krill in the sample $\rho =$ volume-to-mass conversion factor	Haul <sup>1</sup> -specific Haul <sup>1</sup> -specific Variable	Direct observation Flow meter volume correction Volume-to-mass conversion	litre - kg/litre
Flow meter (2)	$W - (\sigma * A)$	V = volume of krill paste M = amount of water added to the process, converted to mass $\rho =$ density of krill paste	Haul <sup>1</sup> -specific Haul <sup>1</sup> -specific Variable	Direct observation Direct observation Direct observation	litre kg kg/litre
Flow scale	$M^*(1-F)$	M = mass of krill and water combined F = fraction of water in the sample	Haul <sup>2</sup> -specific Variable	Direct observation Flow scale mass correction	kg -
Plate tray	$(M-M_{ m tray})^*N$	$M_{\text{tray}} = \text{mass of empty tray}$ M = mean mass of krill and tray combined N = number of trays	Constant Variable Haul-specific	Direct observation prior to fishing Direct observation, prior to freezing with water drained Direct observation	kg -
Meal conversion	$M_{ m meal}^*MCF$	$M_{\rm meal} =$ mass of meal produced $MCF =$ meal conversion factor	Haul-specific Variable	Direct observation Meal to whole krill conversion	kg -
Codend volume	<i>W</i> * <i>H</i> * <i>L</i> *ρ*π/4*1 000	W = codend width H = codend height $\rho = \text{volume-to-mass conversion factor}$ L = codend length	Constant Constant Variable Haul-specific	Measure at the start of fishing Measure at the start of fishing Volume-to-mass conversion Direct observation	m m kg/litre m
Other	Please specify				

<sup>1</sup> Individual haul when using a conventional trawl, or integrated over a six-hour period when using the continuous fishing system. <sup>2</sup> Individual haul when using a conventional trawl, or a two-hour period when using the continuous fishing system.

21-03

Holding tank volume       At the start of fishing         At the start of fishing       Measure the width and length of the holding tank (if the tank is not rectangular in shape, then additional measurements may be required; precision =0.05 m)         Every haul       Eximate the volume-to-mass conversion derived from the drained mass of krill in a known volume (e.g. 10 litres) taken from the holding tank.         For than once per month       Eximate the volume-to-mass conversion derived from the drained mass of krill in a known volume (e.g. 10 litres) taken from the flow meter (1)         Flow meter (1)       Fishing         Flow meter (1)       Ensure that the flow meter is measuring whole krill (i.e. prior to processing)         Every haul <sup>2</sup> Ensure the volume-to-mass conversion (p) derived from the drained mass of krill in a known volume (e.g. 10 litres) taken from the flow meter and:         Wore than once per month       Ensure the volume etc.mass conversion (p) derived from the drained mass of krill in a known volume (e.g. 10 litres) taken from the flow meter and:         Wore than once per month       Ensure the volume etc.mass conversion (p) derived from the drained volume of krill in a known volume (e.g. 10 litres) taken from the flow meter and:         Brow meter (2)       Flow meter volume concention derived from the drained volume of krill suptive (for the krill product (ground krill paste) by measuring the mass of a known volume of krill product (ground krill paste) by measuring the mass of a known volume of krill product (ground krill paste) and that of the water added; density of the taken flow meter         Every	Flow scalePrior to fishingDrior to fishingEvery haul <sup>2</sup> Dotain a sample from the flow scale is measuring whole krill (i.e. prior to processing)Every haul <sup>2</sup> Obtain a sample from the flow scale and:DistingDistingEvery haulPlate trayPrior to fishingPrior to fishingMeasure the mass of the tray (if trays vary in design, then measure the mass of the tray (if trays vary in design, then count the number of trays used (if trays vary in design, then count the number of trays of each type; precision ±0.1 kg)Measure the mass of the tray (if trays vary in design, then measure the mass of each type; precision ±0.1 kg)Measure the mass of the tray (if trays vary in design, then count the number of trays of each type; precision ±0.1 kg)Measure the mass of the tray (if trays vary in design, then count the number of trays of each type; precision ±0.1 kg)Measure the mass of the tray (if trays vary in design, then count the number of trays of each type;Measure the mass of trays used (if trays vary in design, then count the number of trays of each type)Estimate the green weight of krill caught (using equation)Meal conversionEstimate the meal to whole krill conversion by processing 1 000 to 5 000 kg (drained mass) of whole krillMeasure the mass of meal producedEvery haulMeasure the mass of meal produced
--	--

**Observation steps and frequency** 

**Codend volume** 

84

At the start of fishing Every month<sup>1</sup> Every haul

Measure the width and height of the codend (precision  $\pm 0.1 \text{ m}$ ) Estimate the volume-to-mass conversion derived from the drained mass of krill in a known volume (e.g. 10 litres) taken from the codend Measure the length of codend containing krill (precision  $\pm 0.1 \text{ m}$ ) Estimate the green weight of krill caught (using equation)

- <sup>1</sup> A new period will commence when the vessel moves to a new subarea or division. <sup>2</sup> Individual haul when using a conventional trawl, or integrated over a six-hour period when using the continuous fishing system.

85

### **CONSERVATION MEASURE 22-01 (1986) Regulation on mesh size measurement** (this conservation measure supplements Conservation Measure 22-02)

Regulations on Mesh Size Measurement

### **ARTICLE 1**

### Description of Gauges

- 1. Gauges to be used for determining mesh sizes shall be 2 mm thick, flat, of durable material and capable of retaining their shape. They shall have either a series of parallel-edged sides connected by intermediate tapering edges with a taper of one to eight on each side, or only tapering edges with the taper defined above. They shall have a hole at the narrowest extremity.
- 2. Each gauge shall be inscribed on its face with the width in millimetres both on the parallel-sided section, if any, and on the tapering section. In the case of the latter the width shall be inscribed every 1 mm interval and the indication of the width shall appear at regular intervals.

### ARTICLE 2

### Use of the Gauge

- 1. The net shall be stretched in the direction of the long diagonal of the meshes.
- 2. A gauge as described in Article 1 shall be inserted by its narrowest extremity into the mesh opening in a direction perpendicular to the plane of the net.
- 3. The gauge shall be inserted into the mesh opening either with a manual force or using a weight or dynamometer, until it is stopped at the tapering edges by the resistance of the mesh.

### ARTICLE 3

### Selection of Meshes to be Measured

- 1. Meshes to be measured shall form a series of 20 consecutive meshes chosen in the direction of the long axis of the net.
- 2. Meshes less than 50 cm from lacings, ropes or codline shall not be measured. This distance shall be measured perpendicular to the lacings, ropes or codline with the net stretched in the direction of that measurement. Nor shall any mesh be measured which has been mended or broken or has attachments to the net fixed at that mesh.
- 3. By way of derogation from paragraph 1, the meshes to be measured need not be consecutive if the application of paragraph 2 prevents it.

SpeciesallAreaallSeasonallGeartrawl

4. Nets shall be measured only when wet and unfrozen.

### **ARTICLE 4**

### Measurement of Each Mesh

The size of each mesh shall be the width of the gauge at the point where the gauge is stopped, when using this gauge in accordance with Article 2.

### ARTICLE 5

### Determination of the Mesh Size of the Net

- 1. The mesh size of the net shall be the arithmetical mean in millimetres of the measurements of the total number of meshes selected and measured as provided for in Articles 3 and 4, the arithmetical mean being rounded up to the next millimetre.
- 2. The total number of meshes to be measured is provided for in Article 6.

### ARTICLE 6

### Sequence of Inspection Procedure

1. The inspector shall measure one series of 20 meshes, selected in accordance with Article 3, inserting the gauge manually without using a weight or dynamometer.

The mesh size of the net shall then be determined in accordance with Article 5.

If the calculation of the mesh size shows that the mesh size does not appear to comply with the rules in force, then two additional series of 20 meshes selected in accordance with Article 3 shall be measured. The mesh size shall then be recalculated in accordance with Article 5, taking into account the 60 meshes already measured. Without prejudice to paragraph 2, this shall be the mesh size of the net.

2. If the captain of the vessel contests the mesh size determined in accordance with paragraph 1, such measurement will not be considered for the determination of the mesh size and the net shall be remeasured.

A weight or dynamometer attached to the gauge shall be used for remeasurement.

The choice of weight or dynamometer shall be at the discretion of the inspector.

The weight shall be fixed to the hole in the narrowest extremity of the gauge using a hook. The dynamometer may either be fixed to the hole in the narrowest extremity of the gauge or be applied at the largest extremity of the gauge.

The accuracy of the weight or dynamometer shall be certified by the appropriate national authority.

For nets of a mesh size of 35 mm or less as determined in accordance with paragraph 1, a force of 19.61 newtons (equivalent to a mass of 2 kilograms) shall be applied and for other nets, a force of 49.03 newtons (equivalent to a mass of 5 kilograms).

For the purposes of determining the mesh size in accordance with Article 5 when using a weight or dynamometer, one series of 20 meshes only shall be measured.

CONSERVATION MEASURE 22-02 (1984)	Species	toothfish, target demersal
Mesh size	Area	all
(as amended in accordance with Conservation Measure 22-03)	Season	all
	Gear	trawl

1. The use of pelagic and bottom trawls having the mesh size in any part of a trawl less than indicated is prohibited for any directed fishery for:

Notothenia rossii, Dissostichus eleginoides	120 mm
Gobionotothen gibberifrons, Notothenia kempi,	
Lepidonotothen squamifrons	80 mm

- 2. It is prohibited to use any means or device which would obstruct or diminish the size of the meshes.
- 3. This conservation measure does not apply to fishing conducted for scientific research purposes.
- 4. This measure will apply as of 1 September 1985.

CONSERVATION MEASURE 22-03 (1990) <sup>1</sup>	Species	icefish
Mesh size for Champsocephalus gunnari	Area	all
Thesh size for Champsocephatas guinari	Season	all
	Gear	trawl

- 1. The use of pelagic and bottom trawls having the mesh size in any part of a trawl less than 90 mm is prohibited for any directed fishery for *Champsocephalus gunnari*.
- 2. The mesh size specified above is defined in accordance with the regulations on mesh size measurement, Conservation Measure 22-01 (1986).
- 3. It is prohibited to use any means or device which would obstruct or diminish the size of the meshes.
- 4. This conservation measure does not apply to fishing conducted for scientific research purposes.
- 5. This measure will apply as of 1 November 1991.
- 6. Conservation Measure 22-02 is amended accordingly.
  - <sup>1</sup> Except for waters adjacent to the Kerguelen and Crozet Islands

### **CONSERVATION MEASURE 22-04 (2010)** Interim prohibition of deep-sea gillnetting

Species	all
Area	all
Season	all
Gear	gillnet

The Commission,

- <u>Concerned</u> that there have been sightings of illegal, unreported and unregulated (IUU) vessels fishing in the Convention Area using gillnetting,
- <u>Also concerned</u> that deep-sea gillnetting in the Convention Area and the associated ghostfishing by lost or discarded nets has serious detrimental effects on the marine environment and many species of marine living resources,
- <u>Aware</u> of the large quantities of non-target species, especially sharks and rays, that are killed by deep-sea gillnetting, and greatly concerned by the impacts on their populations,
- <u>Desiring</u> to clearly indicate to the international community that the Commission considers deep-sea gillnetting to be a potentially destructive fishing method, and a practice which may undermine the ability of the Commission to achieve its conservation objective,
- Noting that any application in respect of scientific research is subject to the requirements of Conservation Measure 24-01,

hereby adopts the following conservation measure in accordance with Article IX of the Convention:

- 1. The use of gillnets<sup>1</sup> in the Convention Area, for purposes other than scientific research, is prohibited until such time as the Scientific Committee has investigated and reported on the potential impacts of this gear and the Commission has agreed on the basis of advice from the Scientific Committee that such a method may be used in the Convention Area.
- 2. The use of gillnets for scientific research shall be permitted subject to the requirements of Conservation Measure 24-01.
- 3. Any vessel seeking to transit the Convention Area carrying gillnets with a total cumulative area measuring greater than 100 m<sup>2</sup> must give advance notice of its intent, including the expected dates and route of its passage through the Convention Area, to the Secretariat. Any vessel in possession of gillnets with a total cumulative area measuring greater than 100 m<sup>2</sup> within the Convention Area which has not given such advance notice shall be in breach of this conservation measure.

Gillnets are strings of single, double or triple netting walls, vertical, near the surface, in midwater or on the bottom, in which fish will gill, entangle or enmesh. Gillnets have floats on the upper line (headrope) and, in general, weights on the ground-line (footrope). Gillnets consist of single or, less commonly, double or triple netting (known as 'trammel net') mounted together on the same frame ropes. Several types of nets may be combined in one gear (for example, trammel net combined with gillnet). These nets can be used either alone or, as is more usual, in large numbers placed in line ('fleets' of nets). The gear can be set, anchored to the bottom or left drifting, free or connected with the vessel.

CONSERVATION MEASURE 22-05 (2008)	Species	all
Restrictions on the use of bottom trawling gear	Area	high seas
in high-seas areas of the Convention Area		all
in high-seas areas of the Convention Area	Gear	bottom trawl

The Commission hereby adopts the following conservation measure in accordance with Article IX of the Convention:

- 1. The use of bottom trawling gear in the high-seas areas of the Convention Area is restricted to areas for which the Commission has conservation measures in force for bottom trawling gear.
- 2. This conservation measure does not apply to the use of bottom trawling gear in conducting scientific research in the Convention Area.

### **CONSERVATION MEASURE 22-06 (2015)**<sup>1,2</sup> Bottom fishing in the Convention Area

Species	all
Area	see para-
	graphs 1, 2
Season	all
Gear	bottom fishing

The Commission,

- <u>Recognising</u> the commitment made by Members to implement the CCAMLR precautionary and ecosystem approaches to fisheries management by embracing principles of conservation as stated in Article II of the Convention,
- <u>Conscious</u> of the urgent need to protect vulnerable marine ecosystems (VMEs) from bottom fishing activities that have significant adverse impacts on such ecosystems,
- Noting that United Nations General Assembly Resolution 61/105, adopted on 8 December 2006, calls on regional fisheries management organisations or arrangements with the competence to regulate bottom fisheries to adopt and implement measures to prevent significant adverse impacts of bottom fisheries on VMEs, and noting further that all CCAMLR Members joined in the consensus by which this resolution was adopted,
- Noting also the importance of Article IX of the Convention, including the use of the best scientific evidence available,
- <u>Aware</u> of the steps already taken by CCAMLR to address the impacts of deep-sea gillnetting and bottom trawling in the Convention Area, through the implementation of Conservation Measures 22-04 and 22-05 respectively,
- <u>Recognising</u> that CCAMLR has responsibilities for the conservation of Antarctic marine living resources, part of which include the attributes of a regional fisheries management organisation,

Noting that all CCAMLR conservation measures are published on the CCAMLR website,

hereby adopts the following conservation measure in accordance with Article IX of the Convention:

### Management of bottom fishing

- 1. This conservation measure applies to areas in the Convention Area south of 60°S, and to the rest of the Convention Area with the exception of subareas and divisions where an established fishery was in place in 2006/07 with a catch limit greater than zero.
- 2. This conservation measure also applies to the area of Statistical Division 58.4.1 north of 60°S.
- 3. For the purposes of this measure, the term 'vulnerable marine ecosystems' in the context of CCAMLR includes seamounts, hydrothermal vents, cold water corals and sponge fields.
- 4. For the purposes of this measure, the term 'bottom fishing activities' includes the use of any gear that interacts with the bottom.
- 5. Contracting Party vessels wishing to engage in any bottom fishing activities shall follow the procedures described in paragraphs 7 to 11 below.
- 6. Contracting Parties shall not authorise vessels flying their flag to participate in bottom fishing activities, except in accordance with the provisions of this conservation measure and Conservation Measure 10-02. Specifically, notwithstanding a timely notification of intention to participate in a new fishery in accordance with Conservation Measure 21-01 or to participate in an exploratory fishery under Conservation Measure 21-02, Contracting Parties shall not authorise, under Conservation Measure 10-02, vessels flying their flag to participate in bottom fishing activities if:
  - (i) a preliminary assessment was not submitted to the Scientific Committee and the Commission at least three months prior to the annual meeting of the Commission, in accordance with paragraph 7(i); or
  - (ii) the Commission determines, based upon advice and recommendations from the Scientific Committee and pursuant to paragraph 7(ii), that the proposed bottom fishing activities should not proceed.

### Assessment of bottom fishing

- 7. All bottom fishing activities shall be subject to assessment by the Scientific Committee, based on the best available scientific information, to determine if such activities, taking account of the history of bottom fishing in the areas proposed, would contribute to having significant adverse impacts on VMEs, and to ensure that if it is determined that these activities would make such contributions, that they are managed to prevent such impacts or are not authorised to proceed. The assessments shall include the following procedures:
  - (i) Each Contracting Party proposing to participate in bottom fishing activities shall submit to the Scientific Committee and Commission information and a preliminary assessment based on the pro forma in Annex 22-06/A, with the best available data of the known and anticipated impacts of its bottom fishing activities on VMEs, including benthos and benthic communities, not less than three months

prior to the annual meeting of the Commission. These submissions shall also include the mitigation measures proposed by the Contracting Party to prevent such impacts.

- (ii) The Scientific Committee shall undertake an assessment, according to procedures and standards it develops, and provide advice to the Commission as to whether the proposed bottom fishing activities would contribute to having significant adverse impacts on VMEs and, if so, whether the proposed or additional mitigation measures would prevent such impacts. In its assessment, the Scientific Committee may use additional information available to it, including information from other fisheries in the region or similar fisheries elsewhere. The Scientific Committee will not consider, or provide advice on, preliminary assessments provided after the deadline for submission of preliminary assessments set forth in paragraph 7(i).
- (iii) The Commission shall, taking account of advice and recommendations provided by the Scientific Committee concerning bottom fishing activities, including data and information arising from reports pursuant to paragraph 7, adopt conservation measures to prevent significant adverse impacts on VMEs, that as appropriate:
  - (a) allow, prohibit or restrict bottom fishing activities within particular areas;
  - (b) require specific mitigation measures for bottom fishing activities;
  - (c) allow, prohibit or restrict bottom fishing with certain gear types; and/or
  - (d) contain any other relevant requirements or restrictions to prevent significant adverse impacts to VMEs.
- (iv) For those vessels and associated gear configurations for which a Contracting Party provides notification under Conservation Measure 21-02, the Contracting Party does not need to submit the preliminary assessment based on the pro forma in Annex 22-06/A as required in paragraph 7(i) above if:
  - (a) a preliminary assessment has already been submitted for the vessel and the associated gear configurations for a prior fishing season; and
  - (b) the information submitted in the preliminary assessment would continue to apply in the upcoming fishing season.

Encounters with VMEs

- 8. Annex 22-06/B provides guidelines specifying categories of information to be included in the notification to be submitted to the Secretariat by Contracting Parties when evidence of VMEs has been encountered, and has not otherwise been reported under Conservation Measure 22-07.
- 9. Contracting Parties, in the absence of site-specific or other conservation measures to prevent significant adverse impact on VMEs, shall require vessels flying their flag to cease bottom fishing activities in any location where evidence of a VME is encountered in the course of fishing activities, and to report the encounter to the Secretariat in accordance with the schedule of the Catch and Effort Reporting System (Conservation Measures 23-01, 23-02, 23-03 or 23-07, whichever is applicable), so that appropriate conservation measures can be adopted in respect of the relevant site.

10. The Scientific Committee shall provide advice to the Commission on the known and anticipated impacts of bottom fishing activities on VMEs and recommend practices, including ceasing fishing activities if needed, when evidence of a VME is encountered in the course of bottom fishing activities. Taking account of this advice, the Commission shall adopt conservation measures to be applied when evidence of a VME is encountered in the course of bottom fishing activities.

Monitoring and control of bottom fishing activities

- 11. Notwithstanding Members' obligations pursuant to Conservation Measure 21-02, all Contracting Parties whose vessels participate in bottom fishing activities shall:
  - (i) ensure that their vessels are equipped and configured so that they can comply with all relevant conservation measures;
  - (ii) ensure that each vessel carries at least one CCAMLR-designated scientific observer to collect data in accordance with this and other conservation measures;
  - (iii) submit data pursuant to Data Collection Plans for bottom fisheries to be developed by the Scientific Committee and included in conservation measures;
  - (iv) be prohibited from continuing participation in the relevant bottom fishery if data arising from conservation measures relevant to that bottom fishery have not been submitted to CCAMLR pursuant to paragraph 11(iii) for the most recent season in which fishing occurred, until the relevant data have been submitted to CCAMLR and the Scientific Committee has been allowed an opportunity to review the data.
- 12. The Secretariat shall annually compile a list of vessels authorised to fish pursuant to this conservation measure and shall make this list publicly available on CCAMLR's website.

Data collection and sharing and scientific research

- 13. The Scientific Committee shall, based on the best available scientific information, advise the Commission on where VMEs are known to occur or are likely to occur, and advise on potential mitigation measures. Contracting Parties shall provide the Scientific Committee with all relevant information to assist in this work. The Secretariat shall maintain an inventory including digital maps of all known VMEs in the Convention Area for circulation to all Contracting Parties and other relevant bodies.
- 14. Scientific bottom fishing research activities notified under Conservation Measure 24-01, paragraph 2, shall proceed according to Conservation Measure 24-01 and shall be undertaken with due regard to potential impacts on VMEs. Scientific bottom fishing research activities notified under Conservation Measure 24-01, paragraph 3, shall be treated in accordance with all aspects of paragraph 9 of this conservation measure, notwithstanding the procedures in Conservation Measure 24-01. Consistent with existing reporting requirements in Conservation Measure 24-01, paragraph 4, information regarding the location and the type of any VME encountered, in the course of scientific bottom fishing research activities, shall be reported to the Secretariat.

### Review

- 15. This conservation measure will be reviewed at the next regular meeting of the Commission, based on the findings of the Scientific Committee. In addition, beginning in 2009 and biennially thereafter, the Commission will examine the effectiveness of relevant conservation measures in protecting VMEs from significant adverse impacts, based on advice from the Scientific Committee.
  - <sup>1</sup> Except for waters adjacent to the Kerguelen and Crozet Islands
  - <sup>2</sup> Except for waters adjacent to the Prince Edward Islands

ANNEX 22-06/A

### PRO FORMA FOR SUBMITTING PRELIMINARY ASSESSMENTS OF THE POTENTIAL FOR PROPOSED BOTTOM FISHING ACTIVITIES TO HAVE SIGNIFICANT ADVERSE IMPACTS ON VULNERABLE MARINE ECOSYSTEMS (VMEs)

Preliminary assessment of bottom fishing activities – Required Information		
1.	Scope	
	1.1 F	Fishing method(s) notified Longline type (e.g. Spanish, auto, trotline), pots etc.
	1.2 \$	Subarea/division where fishing has been notified e.g. Subareas 88.1 and 88.2
	1.3	Period of notification Fishing season
	1.4	Names of fishing vessels Please provide the name of all vessels notified to fish
2.	Propos	sed fishing activity – please complete separately for each fishing gear method
	2.1 F	Fishing gear details – refer to <u>CCAMLR fishing gear library</u> for examples noted below Fishing gear configuration Provide a detailed description of each fishing gear type and its deployment process including diagrams of the different components of the gear and their
		dimensions – include line type, weight, anchors, size, spacing, material properties (e.g. breaking strain), sink rates in water etc. – so that the fishing footprint can be estimated separately for each gear component. This description can simply cross reference gear descriptions included in the CCAMLR fishing gear library (see examples or the diagrams available in the CCAMLR observer logbooks).
	(ii)	Expected behaviour of fishing gear Provide a detailed description of the fishing process and the known or expected interaction of the gear with the seafloor, including gear movement (e.g. movement in contact with the seafloor) during the setting, soaking and hauling processes. This description can reference other gear performance descriptions in documents previously adopted and available in the CCAMLR fishing gear library.

(iii) Estimated footprint associated with possible unusual fishing events Provide a description of other fishing gear deployment events (e.g. line breakage, gear loss) that can be expected to have a footprint size or impact level associated with fishing activity, with estimates of how frequently such events occur and their associated footprint as in (ii) above. This estimate may reference other gear performance description documents previously adopted and available in the CCAMLR fishing gear library.

(iv) Estimated footprint index (km<sup>2</sup> per unit of fishing effort) Using the description of fishing gear configuration (i) and the expected behaviour of the fishing gear (ii), provide an estimate of the footprint index – i.e. the estimated maximum area within which contact with the seafloor may occur per unit of fishing effort (e.g. km<sup>2</sup> impacted per km mainline deployed or other unit defined in the fishing gear configuration description, or see examples). Describe uncertainties used in estimating the fishing gear footprint (e.g. extent of gear movement in contact with the seafloor). This estimate may reference other footprint estimation documents previously adopted and available in the CCAMLR fishing gear library.

- (v) Estimated 'impact index' Estimate the impact index per standard unit of fishing gear (i.e. the footprint index multiplied by the composite mortality rate expected within the footprint, see examples).
- 2.2 Scale of proposed fishing activity

Please provide proposed estimated effort within each subarea/division in which activities have been notified, including the expected depth range of fishing activities (e.g. expected effort in units used in (iv) – total km of mainline).

### 3. Methods used to avoid significant impacts on VMEs

Please provide details of modifications (if any) to gear configuration or methods of deployment aimed at preventing or reducing significant impacts on VMEs during the course of fishing.

ANNEX 22-06/B

### GUIDELINES FOR THE PREPARATION AND SUBMISSION OF NOTIFICATIONS OF ENCOUNTERS WITH VULNERABLE MARINE ECOSYSTEMS (VMEs)

### 1. General information

Include contact information, nationality, vessel name(s) and dates of data collection.

Preferably, the notification should be prepared as a proposal, using these guidelines and submitted as a meeting document to WG-EMM for review.

### 2. VME location

Start and end positions of all gear deployments and/or observations.

Maps of sampling locations, underlying bathymetry or habitat and spatial scale of sampling.

Depth(s) sampled.

### 3. Sampling gear

Indicate sampling gears used at each location.

### 4. Additional data collected

Indicate additional data collected at or near the locations sampled.

Data such as multibeam bathymetry, oceanographic data such as CTD profiles, current profiles, water chemistry, substrate types recorded at or near those locations, other fauna observed, video recordings, acoustic profiles etc.

### 5. Supporting evidence

Provide supporting evidence, rationale, analysis, and justification to classify the indicated areas as vulnerable marine ecosystems.

### 6. VME taxa

For each station sampled, provide details of all the VME taxa observed, including their relative density, absolute density, or number of organisms if possible.

### **CONSERVATION MEASURE 22-07 (2013)**<sup>1,2</sup> **Interim measure for bottom fishing activities subject to Conservation Measure 22-06 encountering potential vulnerable marine ecosystems in the Convention Area**

Species	all
Area	see CM 22-06
Season	all
Gear	bottom fishing

The Commission,

- Noting the commitment made by Members to avoid significant adverse impacts on vulnerable marine ecosystems (VMEs) from bottom fishing activities,
- <u>Acknowledging</u> the current prohibitions on bottom trawling in Conservation Measure 22-05 and on deep-sea gillnetting in Conservation Measure 22-04 in the highseas areas of the Convention Area,
- <u>Agreeing</u> on the need to implement the precautionary approach for managing bottom fisheries with respect to VMEs due to the difficulty in acquiring data on their location, extent and risk of significant adverse impacts,
- <u>Further noting</u> the need to acquire additional data to contribute to assessments and advice on a long-term precautionary approach to avoiding significant adverse impacts on VMEs,

hereby adopts the following conservation measure in accordance with Article IX of the Convention and Conservation Measure 22-06:

Area

1. This conservation measure applies to the same area as Conservation Measure 22-06.

### Definitions

- 2. The following definitions apply to this conservation measure:
  - (i) Those contained in paragraphs 3 and 4 in Conservation Measure 22-06 relating to 'vulnerable marine ecosystems' (VMEs) and 'bottom fishing activities'.
  - (ii) 'VME indicator organism' means any benthic organism listed in the CCAMLR VME Taxa Classification Guide<sup>3</sup>.
  - (iii) 'VME indicator unit' means either one litre of those VME indicator organisms that can be placed in a 10-litre container, or one kilogram of those VME indicator organisms that do not fit into a 10-litre container.
  - (iv) 'Line segment' means a 1 000-hook section of line or a 1 200 m section of line, whichever is the shorter, and for pot lines a 1 200 m section.
  - (v) 'Risk Area' means an area where 10 or more VME indicator units are recovered within a single line segment. A Risk Area has a radius of 1 n mile from the midpoint<sup>4</sup> of the line segment from which the VME indicator units are recovered. However, Members may require their vessels to observe a larger Risk Area in accordance with their domestic laws.

### Vessel requirements

- 3. Members shall require their vessels to clearly mark fishing lines into line segments and collect segment-specific data on the number of VME indicator units.
- 4. Members shall require their vessels, if 10 or more VME indicator units are recovered in one line segment, to complete hauling any lines intersecting with the Risk Area without delay and not to set any further lines intersecting with the Risk Area. The vessel shall immediately communicate to the Secretariat and to its Flag State the location of the midpoint of the line segment from which those VME indicator units were recovered along with the number of VME indicator units recovered.
- 5. Members shall require their vessels, if five or more VME indicator units are recovered within one line segment, to immediately communicate to the Secretariat<sup>5</sup> and to their Flag State the location of the midpoint of the line segment from which those VME indicator units were recovered along with the number of VME indicator units recovered.

### Management

- 6. On receipt of a notification under paragraph 4, the Secretariat shall:
  - (i) record the location of the Risk Area;
  - (ii) within one working day of receipt, notify all fishing vessels in the relevant fishery and their Flag States that the Risk Area is closed; and that, as in paragraph 4, all vessels shall immediately cease setting any further lines intersecting with the Risk Area.
- 7. On receipt of five notifications under paragraph 5 within a single fine-scale rectangle<sup>6</sup>, the Secretariat shall, within one working day of receiving the fifth notification, notify all fishing vessels in the relevant fishery and their Flag States of the coordinates of the fine-scale rectangle, indicating that VMEs may occur within that area. Vessels may continue to fish in the area consistent with paragraphs 4 and 5.

### Data

8. Vessels shall report in accordance with Conservation Measure 23-07 total benthos recovered in a daily period. To the extent possible, VME indicator units for each line segment and the midpoint of each line segment on all lines, including zero catches, should be reported in the fine-scale data.

### Review

- 9. A Risk Area shall remain closed for any fishery until reviewed by the Scientific Committee and management actions are determined by the Commission. Scientific research shall be allowed in Risk Areas as agreed by the Scientific Committee.
- 10. The Commission will review this conservation measure in 2012, in light of observer, vessel and other data collected, the results of the deliberations of the Working Group on

Ecosystem Monitoring and Management (WG-EMM) and the Working Group on Fish Stock Assessment (WG-FSA), and in accordance with the advice of the Scientific Committee.

- <sup>1</sup> Except for waters adjacent to the Kerguelen and Crozet Islands
- <sup>2</sup> Except for waters adjacent to the Prince Edward Islands
- <sup>3</sup> Available from the CCAMLR Secretariat and on the <u>CCAMLR website</u>.
- <sup>4</sup> In latitude and longitude
- <sup>5</sup> This may be through the Flag State or directly to the Secretariat, whichever is the most practicable.
- <sup>6</sup> A fine-scale rectangle is defined as an area of 0.5° latitude by 1° longitude with respect to the northwest corner of the statistical subarea or division. The identification of each rectangle is by the latitude of its northernmost boundary and the longitude of the boundary closest to 0°.

### CONSERVATION MEASURE 22-08 (2009) Prohibition on fishing for *Dissostichus* spp. in depths shallower than 550 m in exploratory fisheries

Species	toothfish
Area	various
Season	all
Gear	all

The Commission,

<u>Recalling</u> the commitment made by Members to implement the CCAMLR precautionary and ecosystem approaches to the management of fisheries that embrace the principles of conservation as stated in Article II of the Convention,

adopts the following measure:

1. Fishing in exploratory fisheries for *Dissostichus* spp. other than for scientific research purposes in accordance with Conservation Measure 24-01, is prohibited in depths shallower than 550 m in order to protect benthic communities, except where a deeper depth is specified in a separate conservation measure.

CONSERVATION MEASURE 22-09 (2012)	Species	various
Protection of registered vulnerable marine ecosystems	Area	various
in subareas, divisions, small-scale research units, or	Season	all
	Gear	bottom fishing
management areas open to bottom fishing		

The Commission,

- <u>Recognising</u> CCAMLR's commitment to preventing significant adverse impacts to vulnerable marine ecosystems (VMEs),
- Noting that the Scientific Committee has endeavoured to identify the location of VMEs within the Convention Area consistent with Conservation Measure 22-06,

hereby adopts the following conservation measure in accordance with Article II and Article IX of the Convention:

Protection of registered VMEs in subareas, divisions, small-scale research units (SSRUs) and management areas open to bottom fishing:

- 1. This conservation measure applies to the same area as Conservation Measure 22-06.
- 2. The areas listed in Annex 22-09/A are identified as registered VMEs and afforded protection consistent with Conservation Measure 22-06.
- 3. To provide protection of the registered VMEs, bottom fishing shall be prohibited in the defined areas set out in Annex 22-09/A.
- 4. All bottom fishing activities shall be prohibited within the defined areas, with the exception of scientific research activities agreed by the Commission for monitoring or other purposes on advice from the Scientific Committee and in accordance with Conservation Measures 22-06 and 24-01.

ANNEX 22-09/A

### DEFINED AREAS OF REGISTERED VULNERABLE MARINE ECOSYSTEMS IN MANAGEMENT AREAS OPEN TO BOTTOM FISHING

Subarea, division	SSRU	Defined area
88.1	G	A circle with the radius of 1.25 n miles (2.32 km), centred on 66°56.04'S 170°51.66'E
88.1	G	A circle with the radius of 1.25 n miles (2.32 km), centred on 67°10.14'S 171°10.26'E
58.4.1	Н	A circle with the radius of 10 n miles (18.53 km), centred on 65°47.97'S 142°59.43'E
58.4.1	Н	A circle with the radius of 10 n miles (18.53 km), centred on 65°39.61'S 140°27.90'E

## CONSERVATION MEASURE 23-01 (2005)SpeciesallFive-day Catch and Effort Reporting SystemAreavariousSeasonallGearvarious

This conservation measure is adopted in accordance with Conservation Measure 31-01 where appropriate:

- 1. For the purposes of this Catch and Effort Reporting System the calendar month shall be divided into six reporting periods, viz: day 1 to day 5, day 6 to day 10, day 11 to day 15, day 16 to day 20, day 21 to day 25 and day 26 to the last day of the month. These reporting periods are hereinafter referred to as periods A, B, C, D, E and F.
- 2. At the end of each reporting period, each Contracting Party shall obtain from each of its vessels its total catch of all species, including by-catch species, and total days and hours fished for that period and shall, by facsimile or email, transmit the aggregated catch and days and hours fished for its vessels. The catch and effort data shall reach the

Executive Secretary not later than two (2) working days after the end of the reporting period. In the case of longline fisheries, the number of hooks shall also be reported. In the case of pot fisheries, the number of pots shall also be reported.

- 3. A report must be submitted by every Contracting Party taking part in the fishery for each reporting period for the duration of the fishery even if no catches are taken. A Contracting Party may authorise each of its vessels to report directly to the Secretariat.
- 4. Such reports shall specify the month and reporting period (A, B, C, D, E or F) to which each report refers.
- 5. Immediately after the deadline has passed for receipt of the reports for each period, the Executive Secretary shall notify all Contracting Parties engaged in fishing activities in the area, of the total catch taken during the reporting period, the total aggregate catch for the season to date together with an estimate of the date upon which the total allowable catch is likely to be reached for that season. In the case of exploratory fisheries, the Executive Secretary shall also notify the total aggregate catch for the season to date in each small-scale research unit (SSRU) together with an estimate of the date upon which the total allowable catch is likely to be reached in each SSRU for that season. Estimates shall be based on a projection forward of the trend in daily catch rates, obtained using linear regression techniques from a number of the most recent catch reports.
- 6. At the end of every six reporting periods, the Executive Secretary shall inform all Contracting Parties of the total catch taken during the six most recent reporting periods, the total aggregate catch for the season to date together with an estimate of the date upon which the total allowable catch is likely to be reached for that season.
- 7. If the estimated date of completion of the total allowable catch is within five days of the date on which the Secretariat received the report of the catches, the Executive Secretary shall inform all Contracting Parties that the fishery will close on that estimated day or on the day on which the report was received, whichever is the later. In the case of exploratory fisheries, if the estimated date of completion of the catch in any SSRU is within five days of the day on which the Secretariat received the report of catches, the Executive Secretary shall additionally inform all Contracting Parties, and their relevant fishing vessels if so authorised, that fishing in that SSRU will be prohibited from that calculated day, or on the day on which the report was received, whichever is the later.
- 8. Should a Contracting Party, or where a vessel is authorised to report directly to the Secretariat, the vessel, fail to transmit a report to the Executive Secretary in the appropriate form by the deadline specified in paragraph 2, the Executive Secretary shall issue a reminder to the Contracting Party. If at the end of a further two five-day periods, or, in the case of exploratory fisheries, a further one five-day period, those data have still not been provided, the Executive Secretary shall notify all Contracting Parties of the closure of the fishery to the vessel which has failed to supply the data as required and the Contracting Party concerned shall require the vessel to cease fishing. If the Executive Secretary is notified by the Contracting Party that the failure of the vessel to report is due to technical difficulties, the vessel may resume fishing once the report or explanation concerning the failure has been submitted.

all

all

various

various

# CONSERVATION MEASURE 23-02 (1993)SpeciesTen-day Catch and Effort Reporting SystemAreaSeasonGear

This conservation measure is adopted in accordance with Conservation Measure 31-01 where appropriate:

- 1. For the purposes of this Catch and Effort Reporting System the calendar month shall be divided into three reporting periods, viz: day 1 to day 10, day 11 day 20, day 21 to the last day of the month. These reporting periods are hereinafter referred to as periods A, B and C.
- 2. At the end of each reporting period, each Contracting Party shall obtain from each of its vessels its total catch and total days and hours fished for that period and shall, by cable, telex or facsimile, transmit the aggregated catch and days and hours fished for its vessels so as to reach the Executive Secretary not later than the end of the next reporting period. In the case of longline fisheries, the number of hooks shall also be reported.
- 3. A report must be submitted by every Contracting Party taking part in the fishery for each reporting period for the duration of the fishery even if no catches are taken.
- 4. The retained catch of all species and by-catch species, must be reported.
- 5. Such reports shall specify the month and reporting period (A, B and C) to which each report refers.
- 6. Immediately after the deadline has passed for receipt of the reports for each period, the Executive Secretary shall notify all Contracting Parties engaged in fishing activities in the area, of the total catch taken during the reporting period, the total aggregate catch for the season to date together with an estimate of the date upon which the total allowable catch is likely to be reached for that season. The estimate shall be based on a projection forward of the trend in daily catch rates, obtained using linear regression techniques from a number of the most recent catch reports.
- 7. At the end of every three reporting periods, the Executive Secretary shall inform all Contracting Parties of the total catch taken during the three most recent reporting periods, the total aggregate catch for the season to date together with an estimate of the date upon which the total allowable catch is likely to be reached for that season.
- 8. If the estimated date of completion of the TAC is within ten days of the date on which the Secretariat received the report of the catches, the Executive Secretary shall inform all Contracting Parties that the fishery will close on that estimated day or on the day on which the report was received, whichever is the later.

### CONSERVATION MEASURE 23-03 (1991) Monthly Catch and Effort Reporting System

Species	all
Area	various
Season	all
Gear	various

This conservation measure is adopted in accordance with Conservation Measure 31-01 where appropriate:

- 1. For the purposes of this Catch and Effort Reporting System the reporting period shall be defined as one calendar month.
- 2. At the end of each reporting period, each Contracting Party shall obtain from each of its vessels its total catch and total days and hours fished for that period and shall, by cable or telex, transmit the aggregated catch and days and hours fished for its vessels so as to reach the Executive Secretary not later than the end of the next reporting period.
- 3. Such reports shall specify the month to which each report refers.
- 4. Immediately after the deadline has passed for receipt of the reports for each period, the Executive Secretary shall notify all Contracting Parties of the total catch taken during the reporting period, the total aggregate catch for the season to date together with an estimate of the date upon which the total allowable catch is likely to be reached for that season. The estimate shall be based on a projection forward of the trend in daily catch rates, obtained using linear regression techniques from a number of the most recent catch reports.
- 5. In the case of finfish, if the estimated date of completion of the TAC is within one reporting period of the date on which the Secretariat received the report of the catches, the Executive Secretary shall inform all Contracting Parties that the fishery will close on that estimated day or on the day on which the report was received, whichever is the later.

CONSERVATION MEASURE 23-04 (2000) <sup>1,2</sup>	Species	all except krill
Monthly Fine-Scale Catch and Effort Data Reporting System	Area	all
for Trawl, Longline and Pot Fisheries	Season	all
for frawi, Longine and for Fisheries	Gear	all

The Commission hereby adopts the following conservation measure in accordance with Conservation Measure 31-01, where appropriate.

This conservation measure is invoked by the conservation measures to which it is attached.

- 1. Specification of 'target species' and 'by-catch species' referred to in this conservation measure shall be made in the conservation measure to which it is attached.
- 2. At the end of each month each Contracting Party shall obtain from each of its vessels the data required to complete the CCAMLR fine-scale catch and effort data form (trawl fisheries Form C1, longline fisheries Form C2, or pot fisheries Form C5). It shall transmit those data in the specified format to the Executive Secretary not later than the end of the following month.
- 3. The catch of all target and by-catch species must be reported by species.

- 4. The numbers of seabirds and marine mammals of each species caught and released or killed must be reported.
- 5. Should a Contracting Party fail to transmit the fine-scale catch and effort data to the Executive Secretary in the appropriate form by the deadline specified in paragraph 2, the Executive Secretary shall issue a reminder to the Contracting Party. If at the end of a further two months those data have still not been provided, the Executive Secretary shall notify all Contracting Parties of the closure of the fishery to vessels of the Contracting Party which has failed to supply the data as required.
  - Except for waters adjacent to the Kerguelen and Crozet Islands
  - 2 Except for waters adjacent to the Prince Edward Islands

CONSERVATION MEASURE 23-05 (2000) <sup>1,2</sup>	Species	all except krill
Monthly Fine-Scale Biological Data Reporting System	Area	all
for Trawl, Longline and Pot Fisheries	Season	all
tor frawi, hongine and for risheries	Gear	all

The Commission hereby adopts the following conservation measure in accordance with Conservation Measure 31-01, where appropriate.

This conservation measure is invoked by the conservation measures to which it is attached.

- Specification of 'target species' and 'by-catch species' referred to in this conservation 1. measure shall be made in the conservation measure to which it is attached.
- 2. At the end of each month each Contracting Party shall obtain from each of its vessels representative samples of length composition measurements of the target species and by-catch species from the fishery (Form B2). It shall transmit those data in the specified form to the Executive Secretary not later than the end of the following month.
- 3. For the purpose of implementing this conservation measure:
  - length measurements of fish should be of total length to the nearest centimetre (i) below;
  - a representative sample of length composition should be taken from each single (ii) fine-scale grid rectangle (0.5° latitude by 1° longitude) in which fishing occurs. In the event that the vessel moves from one fine-scale grid rectangle to another during the course of a month, then a separate length composition should be submitted for each fine-scale grid rectangle.
- 4. Should a Contracting Party fail to transmit the fine-scale length composition data to the Executive Secretary in the appropriate form by the deadline specified in paragraph 2, the Executive Secretary shall issue a reminder to the Contracting Party. If at the end of a further two months those data have still not been provided, the Executive Secretary shall notify all Contracting Parties of the closure of the fishery to vessels of the Contracting Party which has failed to supply the data as required.

Except for waters adjacent to the Kerguelen and Crozet Islands

<sup>2</sup> Except for waters adjacent to the Prince Edward Islands

### 23-06

### CONSERVATION MEASURE 23-06 (2012) Data Reporting System for *Euphausia superba* Fisheries

Species	krill
Area	all
Season	all
Gear	all

- 1. This conservation measure is invoked by the conservation measures to which it is attached.
- 2. Catches shall be reported in accordance with the monthly Catch and Effort Reporting System set out in Conservation Measure 23-03 according to the statistical areas, subareas, divisions or any other area or unit specified with catch limits in Conservation Measure 51-02.
- 3. Provided that the total reported catch for the region for which a trigger level has been specified in Conservation Measures 51-01, 51-03 and 51-07 in the fishing season is less than 80% of the applicable trigger level, catches shall be reported in accordance with the Monthly Catch and Effort Reporting System set out in Conservation Measure 23-03 according to the statistical areas, subareas, divisions or any other area or unit specified with catch limits in Conservation Measures 51-01, 51-03 and 51-07.
- 4. When the total reported catch in any fishing season is greater than, or equal to, 80% of the trigger levels set in Conservation Measures 51-01, 51-03 and 51-07, catches shall be reported in accordance with the five-day Catch and Effort Reporting System set out in Conservation Measure 23-01, according to the statistical areas, subareas, divisions or any other area or unit specified with catch limits in Conservation Measures 51-01, 51-03 and 51-07.
- 5. In all seasons after the conditions of paragraph 4 have been met, paragraph 3 shall apply when the total catch is less than 50% of the trigger level and paragraph 4 shall apply when the total catch is greater than, or equal to, 50% of the trigger level.
- 6. At the end of each month, each Contracting Party shall obtain from each of its vessels the haul-by-haul data required to complete the CCAMLR fine-scale catch and effort data form (trawl fisheries Form C1). It shall transmit those data in the specified format to the Executive Secretary not later than the end of the following month. The multipliers used to convert the measured component of the catch to an estimate of green weight should be estimated at least once every month using the C1 form as a guideline.
- 7. This conservation measure shall be reviewed when catch limits for SSMUs are established in the relevant areas.
- 8. Each Flag State shall notify by email, or other means, the Executive Secretary within 24 hours of each entry to, exit from and movement between, subareas and divisions of the Convention Area by each of its fishing vessels. When a vessel intends to enter a closed area, or an area for which it is not licensed to fish, the Flag State shall provide prior notification to the Secretariat of the vessel's intentions. The Flag State may permit or direct that such notifications be provided by the vessel directly to the Secretariat.

#### **CONSERVATION MEASURE 23-07 (2012)** Daily Catch and Effort Reporting System for Exploratory Fisheries, with the exception of exploratory krill fisheries

Species	all except krill
Area	various
Season	all
Gear	all

This conservation measure is adopted in addition to Conservation Measures 23-01 and 23-02.

- 1. All Contracting Parties with vessels operating in exploratory fisheries, with the exception of exploratory krill fisheries, shall provide a daily report to the Secretariat. A Contracting Party may authorise each of its vessels to report directly to the Secretariat.
- 2. The daily report shall include:
  - (i) the total green weight, by vessel, of each target species and by-catch species caught for which there is a catch limit in that area;
  - (ii) in the case of longline fisheries, the number of hooks in the water at the time of reporting shall also be included in the report;
  - (iii) in the case of pot fisheries, the number of pots in the water at the time of reporting shall also be included in the report.
- 3. The Secretariat shall use the daily reports to assist fishery closure forecasts for an SSRU, division, subarea or any other area or unit with a specified catch limit.
- 4. The daily reporting period runs from 12 midnight to 12 midnight UTC.
- 5. Daily reports shall specify the day to which the report refers and shall reach the Executive Secretary not later than 0600h UTC of the following day.
- 6. The Executive Secretary shall inform all Contracting Parties at approximately five-day intervals of the total catch taken during the most recent reporting periods, the total aggregate catch for the season to date, and an estimate of the date upon which the catch limit is likely to be reached for that season.
- 7. Should a Contracting Party, or a vessel authorised to report directly to the Secretariat, fail to transmit a daily report to the Executive Secretary in the appropriate form by the deadline specified in paragraph 5:
  - (i) the Executive Secretary shall issue a reminder to the Contracting Party and vessel where a vessel was reporting directly; and
  - (ii) if, after five days, the outstanding report has still not been received, or if five reports are received later than the deadline specified in paragraph 5, the Executive Secretary shall notify all Contracting Parties of the closure of the fishery to the vessel which has failed to supply the data as required and the Contracting Party concerned shall require the vessel to cease fishing;
  - (iii) if the Executive Secretary is notified by the Contracting Party that the failure of the vessel to report is due to technical difficulties, the vessel may resume fishing once the missing reports and the explanation of the failure have been submitted by the Contracting Party.

# **CONSERVATION MEASURE 24-01 (2013)**<sup>1,2</sup> The application of conservation measures to scientific research

Species	all
Area	all
Season	all
Gear	all

This conservation measure governs the application of conservation measures to scientific research and is adopted in accordance with Article IX of the Convention.

- 1. General application:
  - (a) Catches taken by any vessel for research purposes will be considered as part of any catch limits in force for each species taken unless the catch limit in an area<sup>3</sup> is set at zero.
  - (b) In the event of research being undertaken in an area<sup>3</sup> with a zero catch limit, then the catches adopted under paragraphs 2 or 3 below shall be considered to be the catch limit for the season in that area. When such an area sits within a group of areas to which an overall catch limit applies, that overall catch limit shall not be exceeded, including any catch taken for research purposes.
- 2. Application to Members taking less than 50 tonnes of finfish in a season, including no more than the amounts specified for finfish taxa in Annex 24-01/B and less than 0.1% of a given catch limit for non-finfish taxa indicated in Annex 24-01/B:
  - (a) Any Member planning to use a vessel or vessels for research purposes when the estimated seasonal catch is as above shall notify the Secretariat of the Commission which in turn will notify all Members immediately, according to the format provided in Annex 24-01/A.
  - (b) Vessels to which the provisions of paragraph 2(a) above apply, shall be exempt from conservation measures relating to mesh size regulations, prohibition of types of gear, closed areas, fishing seasons and size limits, and reporting system requirements other than those specified in paragraph 4 below.

For krill and finfish, this paragraph does not apply for catches less than 1 tonne.

- 3. Application to Members taking more than 50 tonnes of finfish or more than the amounts specified for finfish taxa in Annex 24-01/B or more than 0.1% of a given catch limit for non-finfish taxa indicated in Annex 24-01/B:
  - (a) Any Member planning to use any type of vessel or vessels to conduct fishing for research purposes when the estimated seasonal catch is as above, shall notify the Commission and provide the opportunity for other Members to review and comment on its Research Plan. The plan shall be provided to the Secretariat for distribution to Members at least six months in advance of the planned starting date for the research. In the event of any request for a review of such plan being lodged within two months of its circulation, the Executive Secretary shall notify all Members and submit the plan to the Scientific Committee for review. Based on the submitted Research Plan and any advice provided by the appropriate working group, the Scientific Committee will provide advice to the Commission where the review process will be concluded. Until the review process is complete, the planned fishing for research purposes shall not proceed.

- (b) Research Plans shall be reported in accordance with the standardised guidelines and formats adopted by the Scientific Committee, given in Annex 24-01/A.
- (c) Each fishing vessel<sup>4</sup> conducting fishing for research purposes shall have at least two scientific observers, one of whom shall be an observer appointed in accordance with the CCAMLR Scheme of International Scientific Observation, on board throughout all fishing activities within the fishing period.
- 4. Reporting requirements for these research activities are:
  - (a) The CCAMLR within-season five-day reporting system shall apply, except for: (i) exploratory finfish fisheries, where the daily reporting system (Conservation Measure 23-07) shall apply; (ii) exploratory krill fisheries, where the reporting system in Conservation Measure 51-04 shall apply; and (iii) other krill fisheries with a catch limit greater than zero, where the reporting system in Conservation Measure 23-06 shall apply.
  - (b) All research catches shall be reported to CCAMLR as part of the annual STATLANT returns.
  - (c) A summary of the results of any research subject to the above provisions shall be provided to the Secretariat within 180 days of the completion of the research fishing. Members shall provide a full report to the Scientific Committee within 12 months for review and comment.
  - (d) Catch, effort and biological data resulting from research fishing should be reported to the Secretariat according to the following haul-by-haul reporting formats:
    - (i) Fishing vessels conducting fishing for research purposes in accordance with this conservation measure or Conservation Measure 21-02 should report catch and effort data according to Conservation Measure 23-04 (trawl fisheries form C1, longline fisheries form C2, or pot fisheries form C5) and biological data as required in Conservation Measure 23-05.
    - (ii) Vessels undertaking trawl surveys in accordance with this conservation measure should report catch, effort and biological data according to the reporting format for research vessels (C4) and would not be required to complete C1 data.
- 5. Other requirements for these research activities are:
  - (a) All vessels conducting research fishing under the research exemption, during a voyage that invokes any commercial fishing, shall be linked to an automated satellite-linked vessel monitoring system in accordance with Conservation Measure 10-04.

<sup>&</sup>lt;sup>1</sup> Except for waters adjacent to the Kerguelen and Crozet Islands

<sup>&</sup>lt;sup>2</sup> Except for waters adjacent to the Prince Edward Islands

<sup>&</sup>lt;sup>3</sup> Any management area including subarea, division or SSRU, whichever is designated as a zero catch limit.

#### 24-01

<sup>4</sup> In the case of krill research undertaken by fishing vessels, the presence of qualified research scientist(s) on board is needed to conduct the notified Research Plan. In areas where there are no existing catch limits for krill, in accordance with Conservation Measure 51-04, one additional scientist who is a national of a Member other than the Member undertaking the research, shall be deemed to fulfil the requirements of paragraph 3(c). Where the krill research is to be conducted in areas where there are existing catch limits, the vessel must carry at least one scientific observer appointed in accordance with the CCAMLR Scheme of International Scientific Observation or at least one scientific observer appointed by the Contracting Party to fulfil the requirements of paragraph 3(c).

#### ANNEX 24-01/A

#### FORMATS FOR NOTIFICATION OF RESEARCH VESSEL ACTIVITY

Format 1

#### NOTIFICATION OF RESEARCH VESSEL ACTIVITY IN ACCORDANCE WITH PARAGRAPH 2 OF CONSERVATION MEASURE 24-01

 Name and registration number of vessel

 Division and subarea in which research is to be carried out

 Estimated dates of entering and leaving CAMLR Convention Area

Pur	pose	of	research	۱

Fishing equipment likely to be used:

Bottom trawl
Midwater trawl
Longline
Crab pots
Other fishing gear (specify)

### FORMAT FOR REPORTING FINFISH RESEARCH PROPOSALS SUBMITTED IN ACCORDANCE WITH PARAGRAPH 3 OF CONSERVATION MEASURE 24-01 AND PARAGRAPH 6(iii) OF CONSERVATION MEASURE 21-02

Category	Information
1. Main objective	<ul> <li>(a) Objectives for the research and why it is a priority for CCAMLR.</li> <li>(b) Detailed description of how the proposed research will meet the objectives, including annual research goals (where applicable).</li> <li>(c) Rationale for research, including relevant existing information on the target species from this region, and information from other fisheries in the region or similar fisheries elsewhere.</li> </ul>
2. Fishery operations	<ul> <li>(a) Fishing Member</li> <li>(b) Vessel to be used: <ul> <li>Vessel name</li> <li>Vessel owner</li> <li>Vessel type (research or commercial vessel)</li> <li>Port of registration and registration number</li> <li>Radio call sign</li> <li>Overall length and tonnage</li> <li>Equipment used for determining position</li> <li>Fishing capacity</li> <li>Fishing processing and storage capacity.</li> </ul> </li> <li>(c) Target species</li> <li>(d) Fishing or acoustic gear to be used: <ul> <li>Trawl type, mesh shape and size</li> <li>Longline type</li> <li>Other sampling gear</li> <li>Type of acoustic gear and frequency.</li> </ul> </li> <li>(e) Fishing regions (divisions, subareas and SSRUs) and geographical boundaries</li> <li>(f) Estimated dates of entering and leaving the CAMLR Convention Area.</li> </ul>
3. Survey design, data collection and analysis	<ul> <li>(a) Research survey/fishing design (description and rationale): <ul> <li>Spatial arrangements or maps of stations/hauls (e.g. randomised or gridded)</li> <li>Stratification according to e.g. depth or fish density</li> <li>Calibration/standardisation of sampling gear</li> <li>Proposed number and duration of stations/hauls</li> <li>Tagging rates and other performance metrics such as tag overlap statistics for tagging programs</li> <li>Other requirements.</li> </ul> </li> <li>(b) Data collection: Types and sample size or quantities of catch, effort and related biological, ecological and environmental data (e.g. sample size by location/haul) with minimum observer sampling requirements as detailed in the <i>Observer Sampling Requirements</i> (Conservation Measure 41-01, Annex 41-01/A).</li> <li>(c) Method for data analysis to achieve the objective in 1(a).</li> <li>(d) How and when will the data meet the objectives of the research (e.g. lead to a robust estimate of stock status and precautionary catch limits). Include evidence that the proposed methods are highly likely to be successful.</li> </ul>
4. Proposed catch limits	(a) Proposed catch limits and justification. (Note that the catch limits should be at a level not substantially above that necessary to obtain the information specified in the Research Plans and required to meet the objectives of the proposed research.)

(continued)

	<ul> <li>(b) Evaluation of the impact of the proposed catch on stock status, including:</li> <li>rationale that proposed catch limits are consistent with Article II of the Convention</li> <li>evaluation of timescales involved in determining the responses of harvested, dependent and related populations to fishing activities</li> <li>information on estimated removals, including IUU fishing activities, where available.</li> </ul>
	(c) Details of dependent and related species and the likelihood of their being affected by the proposed fishery.
5. Research capability	<ul> <li>(a) Name(s) and address of the chief scientist(s), research institute or authority responsible for planning and coordinating the research.</li> <li>(b) Number of scientists and crew to be on board the vessel.</li> <li>(c) Is there opportunity for inviting scientists from other Members? If so, indicate a number of such scientists.</li> <li>(d) Commitment that the proposed fishing vessel(s) and nominated research provider(s) have the resources and capability to fulfil all obligations of the proposed Research Plan.</li> </ul>
6. Reporting for evaluation and review	<ul> <li>(a) List of dates by which specific actions will be completed and reported to CCAMLR. If the research is a stand-alone survey, Members shall commit to providing a progress report to WG-FSA and/or WG-EMM for review and comment and a final report within 12 months of completion of the research to the Scientific Committee.</li> <li>(b) If research is multi-annual, Members shall commit to providing annual research reviews to be submitted to WG-FSA and/or WG-EMM, including review of progress towards meeting research objectives and associated proposed time lines in initial proposal, and proposals for adjustments to the research proposal if required.</li> </ul>

ANNEX 24-01/B

# TAXA-SPECIFIC SCHEDULE FOR NOTIFICATION OF RESEARCH VESSEL ACTIVITY

	Taxon	Gear type	Expected Catch
(a)	Thresholds for finfish taxa		
	Dissostichus spp.	Longline	5 tonnes
		Trawl	5 tonnes
		Pot	5 tonnes
		Other	0 tonnes
	Champsocephalus gunnari	All	10 tonnes

(b) Non-finfish taxa for which a catch threshold of 0.1% of the catch limit for a given area would apply

Krill		
Squid		
Crabs		

CONSERVATION MEASURE 24-02 (2014)	Species	seabirds
Longline weighting for seabird conservation	Area	selected
Longine weighting for seasing conservation	Season	all
	Gear	longline

In respect of fisheries in Statistical Subareas 48.4, 48.6, 88.1 and 88.2 and Statistical Divisions 58.4.1, 58.4.2, 58.4.3a, 58.4.3b and 58.5.2, any vessel using longline gear other than that described in paragraphs 2, 3 or 4 of Conservation Measure 25-02 shall demonstrate its ability to fully comply with one of the following protocols.

Protocol A (for vessels monitoring longline sink rate with Time-Depth Recorders (TDRs) and using longlines to which weights are manually attached):

- A1. Prior to entry into force of the licence for this fishery and once per fishing season, either prior to entering the Convention Area or at the first opportunity after entering the Convention Area and before commencing fishing, the vessel shall, under observation by a scientific observer:
  - (i) set a minimum of two longlines, unbaited if set in the Convention Area, with a minimum of four TDRs on the middle one-third of each longline, where:
    - (a) for vessels using the auto longline system, each longline shall be at least 6 000 m in length;
    - (b) for vessels using the Spanish longline system, each longline shall be at least 16 000 m in length;
    - (c) for vessels using the Spanish longline system, with longlines less than 16 000 m in length, each longline shall be of the maximum length to be used by the vessel in the Convention Area;
    - (d) for vessels using a longline system other than an autoline or Spanish longline system, each longline shall be of the maximum length to be used by the vessel in the Convention Area;
  - (ii) randomise TDR placement on the longline, noting that, except for trotlines, all tests should be applied midway between weights. In the case of trotlines, TDRs should be placed on droppers less than 1 m from the attachment position of the uppermost cluster of hooks (i.e. hooks most distant from line weight);
  - (iii) calculate an individual sink rate for each TDR when returned to the vessel, where:
    - (a) the sink rate shall be measured as an average of the time taken for the longline to sink from the surface (0 m) to 15 m;
    - (b) this sink rate shall be at a minimum rate of 0.3 m/s;
  - (iv) if the minimum sink rate is not achieved at all eight sample points (four tests on two longlines), continue the testing until such time as a total of eight tests with a minimum sink rate of 0.3 m/s are recorded;

- A2. During fishing, regular longline sink rate monitoring shall be undertaken by the CCAMLR scientific observer. The vessel shall cooperate with the CCAMLR observer who shall:
  - (i) attempt to conduct a TDR test on one longline set every twenty-four hour period;
  - (ii) every seven days place at least four TDRs on a single longline to determine any sink rate variation along the longline;
  - (iii) randomise TDR placement on the longline, noting that all tests should be applied halfway between weights;
  - (iv) calculate an individual longline sink rate for each TDR when returned to the vessel;
  - (v) measure the longline sink rate as an average of the time taken for the longline to sink from the surface (0 m) to 15 m.
- A3. The vessel shall:
  - (i) ensure that all longlines are weighted to achieve a minimum longline sink rate of 0.3 m/s at all times while operating under this exemption;
  - (ii) report daily to its national agency on the achievement of this target while operating under this exemption;
  - (iii) ensure that data collected from longline sink rate tests and longline sink rate monitoring during fishing are recorded in the CCAMLR-approved format<sup>1</sup> and submitted to the relevant national agency and CCAMLR Data Manager within two months of the vessel departing a fishery to which this measure applies.

Protocol B (for vessels monitoring longline sink rate with bottle tests and using longlines to which weights are manually attached):

- B1. Prior to entry into force of the licence for this fishery and once per fishing season either prior to entering the Convention Area or at the first opportunity after entering the Convention Area and before commencing fishing, the vessel shall, under observation by a scientific observer:
  - (i) set a minimum of two longlines, unbaited if set in the Convention Area, with a minimum of four bottle tests (see paragraphs B5 to B9) on the middle one-third of each longline, where:
    - (a) for vessels using the auto longline system, each longline shall be at least 6 000 m in length;
    - (b) for vessels using the Spanish longline system, each longline shall be at least 16 000 m in length;

- (c) for vessels using the Spanish longline system, with longlines less than 16 000 m in length, each longline shall be of the maximum length to be used by the vessel in the Convention Area;
- (d) for vessels using a longline system other than an autoline or Spanish longline system, each longline shall be of the maximum length to be used by the vessel in the Convention Area;
- (ii) randomise bottle test placement on the longline, noting that, except for trotlines, all tests should be applied midway between weights. In the case of trotlines, TDRs should be placed on droppers less than 1 m from the attachment position of the uppermost cluster of hooks (i.e. hooks most distant from line weight);
- (iii) calculate an individual sink rate for each bottle test at the time of the test, where:
  - (a) the sink rate shall be measured as the time taken for the longline to sink from the surface (0 m) to 10 m;
  - (b) this sink rate shall be at a minimum rate of 0.3 m/s;
- (iv) if the minimum sink rate is not achieved at all eight sample points (four tests on two longlines), continue the testing until such time as a total of eight tests with a minimum sink rate of 0.3 m/s are recorded;
- (v) all equipment and fishing gear used in the tests is to be to the same specifications as that to be used in the Convention Area.
- B2. During fishing, regular longline sink rate monitoring shall be undertaken by the CCAMLR scientific observer. The vessel shall cooperate with the CCAMLR observer who shall:
  - (i) attempt to conduct a bottle test on one longline set every twenty-four hour period;
  - (ii) every seven days conduct at least four bottle tests on a single longline to determine any sink rate variation along the longline;
  - (iii) randomise bottle test placement on the longline, noting that all tests should be applied halfway between weights;
  - (iv) calculate an individual longline sink rate for each bottle test at the time of the test;
  - (v) measure the longline sink rate as the time taken for the longline to sink from the surface (0 m) to 10 m.
- B3. The vessel shall:
  - (i) ensure that all longlines are weighted to achieve a minimum longline sink rate of 0.3 m/s at all times while operating under this exemption;
  - (ii) report daily to its national agency on the achievement of this target while operating under this exemption;

- (iii) ensure that data collected from longline sink rate tests and longline sink rate monitoring during fishing are recorded in the CCAMLR-approved format<sup>1</sup> and submitted to the relevant national agency and CCAMLR Data Manager within two months of the vessel departing a fishery to which this measure applies.
- B4. A bottle test is to be conducted as described below.

Bottle Set Up

- B5. 10 m of 2 mm multifilament nylon snood twine, or equivalent, is securely attached to the neck of a 500–1 000 ml plastic bottle<sup>2</sup> with a longline clip attached to the other end. The length measurement is taken from the attachment point (terminal end of the clip) to the neck of the bottle, and should be checked by the observer every few days.
- B6. Reflective tape should be wrapped around the bottle to allow it to be observed in low light conditions and at night.

Test

- B7. The bottle is emptied of water, the stopper is left open and the twine is wrapped around the body of the bottle for setting. The bottle with the encircled twine is attached to the longline<sup>3</sup>, midway between weights (the attachment point).
- B8. The observer records the time at which the attachment point enters the water as  $t_1$  in seconds. The time at which the bottle is observed to be pulled completely under is recorded as  $t_2$  in seconds<sup>4</sup>. The result of the test is calculated as follows:

Longline sink rate =  $10 / (t_2 - t_1)$ .

B9. The result should be equal to or greater than 0.3 m/s. These data are to be recorded in the space provided in the electronic observer logbook.

Protocol C (for vessels monitoring longline sink rate with either (TDR) or bottle tests, and using internally weighted longlines with integrated weight of at least 50 g/m and designed to sink instantly with a linear profile at greater than 0.2 m/s with no external weights attached):

- C1. Prior to entry into force of the licence for this fishery and once per fishing season either prior to entering the Convention Area or at the first opportunity after entering the Convention Area and before commencing fishing, the vessel shall, under observation by a scientific observer:
  - (i) set a minimum of two longlines, unbaited if set in the Convention Area, with either a minimum of four TDRs, or a minimum of four bottle tests (see paragraphs B5 to B9) on the middle one-third of each longline, where:
    - (a) for vessels using the auto longline system, each longline shall be at least 6 000 m in length;
    - (b) for vessels using the Spanish longline system, each longline shall be at least 16 000 m in length;

- (c) for vessels using the Spanish longline system, with longlines less than 16 000 m in length, each longline shall be of the maximum length to be used by the vessel in the Convention Area;
- (d) for vessels using a longline system other than an autoline or Spanish longline system, each longline shall be of the maximum length to be used by the vessel in the Convention Area;
- (ii) randomise TDR or bottle test placement on the longline;
- (iii) calculate an individual sink rate for each TDR when returned to the vessel, or for each bottle test at the time of the test, where:
  - (a) the sink rate shall be measured as an average of the time taken for the longline to sink from the surface (0 m) to 15 m for TDRs and the time taken for the longline to sink from the surface (0 m) to 10 m for bottle tests;
  - (b) this sink rate shall be at a minimum rate of 0.2 m/s;
- (iv) if the minimum sink rate is not achieved at all eight sample points (four tests on two longlines), continue the testing until such time as a total of eight tests with a minimum sink rate of 0.2 m/s are recorded;
- (v) all equipment and fishing gear used in the tests is to be to the same specifications as that to be used in the Convention Area.
- C2. During fishing, regular longline sink rate monitoring shall be undertaken by the CCAMLR scientific observer. The vessel shall cooperate with the CCAMLR observer who shall:
  - (i) attempt to conduct a TDR or bottle test on one longline set every twenty-four hour period;
  - (ii) every seven days conduct at least four TDR or bottle tests on a single longline to determine any sink rate variation along the longline;
  - (iii) randomise TDR or bottle test placement on the longline;
  - (iv) calculate an individual longline sink rate for each TDR when returned to the vessel or each bottle test at the time of the test;
  - (v) measure the longline sink rate for bottle tests as the time taken for the longline to sink from the surface (0 m) to 10 m, or for TDRs, the average of the time taken for the longline to sink from the surface (0 m) to 15 m.
- C3. The vessel shall:
  - (i) ensure that all longlines are set so as to achieve a minimum longline sink rate of 0.2 m/s at all times while operating under this exemption;

- (ii) report daily to its national agency on the achievement of this target while operating under this exemption;
- (iii) ensure that data collected from longline sink rate tests and longline sink rate monitoring during fishing are recorded in the CCAMLR-approved format<sup>1</sup> and submitted to the relevant national agency and CCAMLR Data Manager within two months of the vessel departing a fishery to which this measure applies.
- <sup>1</sup> Included in the scientific observer electronic logbook.
- <sup>2</sup> A plastic water bottle that has a 'stopper' is needed. The stopper of the bottle is left open so that the bottle will fill with water after being pulled under water. This allows the plastic bottle to be re-used rather than being crushed by water pressure.
- <sup>3</sup> On autolines, attach to the backbone; on the Spanish longline system, attach to the hookline.
- <sup>4</sup> Binoculars will make this process easier to view, especially in foul weather.

# **CONSERVATION MEASURE 25-02 (2015)**<sup>1,2</sup> Minimisation of the incidental mortality of seabirds in the course of longline fishing or longline fishing research in the Convention Area

Species	seabirds
Area	all
Season	all
Gear	longline

The Commission,

<u>Noting</u> the need to reduce the incidental mortality of seabirds during longline fishing by minimising their attraction to fishing vessels and by preventing them from attempting to seize baited hooks, particularly during the period when the lines are set,

<u>Recognising</u> that in certain subareas and divisions of the Convention Area there is also a high risk that seabirds will be caught during line hauling,

<u>Adopts</u> the following measures to reduce the possibility of incidental mortality of seabirds during longline fishing:

- 1. Fishing operations shall be conducted in such a way that hooklines<sup>3</sup> sink beyond the reach of seabirds as soon as possible after they are put in the water.
- 2. Vessels using autoline systems should add weights to the hookline or use integrated weight (IW) hooklines while deploying longlines. IW longlines of a minimum of 50 g/m or attachment to non-IW longlines of 5 kg weights at 50 to 60 m intervals are recommended.
- 3. Vessels using the Spanish method of longline fishing should release weights before line tension occurs; traditional weights<sup>4</sup> of at least 8.5 kg mass shall be used, spaced at intervals of no more than 40 m, or traditional weights<sup>4</sup> of at least 6 kg mass shall be used, spaced at intervals of no more than 20 m, or solid steel weights<sup>5</sup> of at least 5 kg mass shall be used, spaced at intervals of no more than 40 m.
- 4. Vessels using the trotline system exclusively (not a mix of trotlines and the Spanish system within the same longline) shall deploy weights only at the distal end of the droppers in the trotline. Weights shall be traditional weights of at least 6 kg or solid steel weights of at least 5 kg. Vessels alternating between the use of the Spanish system

and trotline method shall use: (i) for the Spanish system: line weighting shall conform to the provisions in paragraph 3; (ii) for the trotline method: line weighting shall be either 8.5 kg traditional weights or 5 kg steel weights attached on the hook-end of all droppers in the trotline at no more than 80 m intervals<sup>6</sup>.

- 5. During longline fishing at night, only the minimum ship's lights necessary for safety shall be used.
- 6. The dumping of offal<sup>7</sup> and discards<sup>8</sup> is prohibited while longlines are being set. The dumping of offal during the haul shall be avoided. Any such discharge shall take place only on the opposite side of the vessel to that where longlines are hauled. For vessels or fisheries where there is not a requirement to retain offal on board the vessel, a system shall be implemented to ensure the removal of all fish hooks from offal prior to discharge.
- 7. Vessels which are so configured that they lack on-board processing facilities or adequate capacity to retain offal on board, or the ability to discharge offal on the opposite side of the vessel to that where longlines are hauled, shall not be authorised to fish in the Convention Area.
- 8. A streamer line shall be deployed during longline setting to deter birds from approaching the hookline. Specifications of the streamer line and its method of deployment are given in Annex 25-02/A.
- 9. A bird exclusion device (BED) designed to discourage birds from accessing baits during the hauling of longlines shall be employed to the extent allowed by prevailing weather conditions in those areas defined by CCAMLR as average-to-high or high (Level of Risk 4 or 5) in terms of risk of seabird by-catch. These areas are currently Statistical Subareas 48.3, 58.6 and 58.7 and Statistical Divisions 58.5.1 and 58.5.2. Guidelines for a BED are given in Annex 25-02/B. Vessels operating in low- to medium-risk areas (Level of Risk 1 to 3) are encouraged to use BEDs during the haul of longlines.
- 10. Every effort should be made to ensure that birds captured alive during longlining are released alive and that, wherever possible, hooks are removed without jeopardising the life of the bird concerned.
- 11. Other variations in the design of mitigation measures may be tested on vessels carrying two observers, at least one appointed in accordance with the CCAMLR Scheme of International Scientific Observation, providing that all other elements of this conservation measure are complied with<sup>9</sup>. Full proposals for any such testing must be notified to the Working Group on Fish Stock Assessment (WG-FSA) in advance of the fishing season in which the trials are proposed to be conducted.
  - <sup>1</sup> Except for waters adjacent to the Kerguelen and Crozet Islands
  - <sup>2</sup> Except for waters adjacent to the Prince Edward Islands
  - <sup>3</sup> Hookline is defined as the groundline or mainline to which the baited hooks are attached by snoods.
  - <sup>4</sup> Traditional weights are those made from rocks or concrete.
  - <sup>5</sup> Solid steel weights shall not be made from chain links. They should be made in a hydrodynamic shape designed to sink rapidly.
  - <sup>6</sup> Recognising that Spanish system longlines with weights at 40 m intervals are typically configured with lines at 80 m intervals that connect hauling and hook lines (see diagram Annex 25-02/C). These connecting lines form the dropper lines of the trotline method.

- <sup>7</sup> 'Offal' is defined as bait and by-products from the processing of fish and other organisms, including parts or sections of fish or organisms which are by-products of processing.
- <sup>8</sup> For the purpose of this conservation measure, 'discards' are defined as whole fish or other organisms, except elasmobranchs and invertebrates where the vessel is fishing north of 60°S, returned to the sea dead or with low expectation of survival, as described in the Observer Logbook L5 form.
- <sup>9</sup> The mitigation measures under test should be constructed and operated taking full account of the principles set out in WG-FSA-03/22 (the <u>published version</u> of which is available from the CCAMLR Secretariat and website); testing should be carried out independently of actual commercial fishing and in a manner consistent with the spirit of Conservation Measure 21-02.

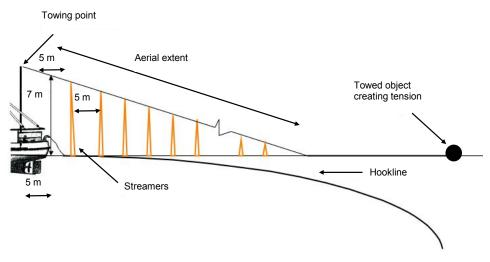
ANNEX 25-02/A

- 1. The aerial extent of the streamer line, which is the part of the line supporting the streamers, is the effective seabird deterrent component of a streamer line. Vessels are encouraged to optimise the aerial extent and ensure that it protects the hookline as far astern of the vessel as possible, even in crosswinds.
- 2. The streamer line shall be attached to the vessel such that it is suspended from a point a minimum of 7 m above the water at the stern on the windward side of the point where the hookline enters the water.
- 3. The streamer line shall be a minimum of 150 m in length and include an object towed at the seaward end to create tension to maximise aerial coverage. The object towed should be maintained directly behind the attachment point to the vessel such that in crosswinds the aerial extent of the streamer line is over the hookline.
- 4. Branched streamers, each comprising two strands of a minimum of 3 mm diameter brightly coloured plastic tubing<sup>1</sup> or cord, shall be attached no more than 5 m apart commencing 5 m from the point of attachment of the streamer line to the vessel and thereafter along the aerial extent of the line. Streamer length shall range between minimums of 6.5 m from the stern to 1 m for the seaward end. When a streamer line is fully deployed, the branched streamers shall be of sufficient length to reach the sea surface in the absence of wind and swell. Swivels or a similar device should be placed in the streamer line in such a way as to prevent streamers being twisted around the streamer line. Each branched streamer may also have a swivel or other device at its attachment point to the streamer line to prevent fouling of individual streamers.
- 5. Vessels are encouraged to deploy a second streamer line such that streamer lines are towed from the point of attachment each side of the hookline. The leeward streamer line should be of similar specifications (in order to avoid entanglement the leeward streamer line may need to be shorter) and deployed from the leeward side of the hookline.

25-02

<sup>&</sup>lt;sup>1</sup> Plastic tubing should be of a type that is manufactured to be protected from ultraviolet radiation.



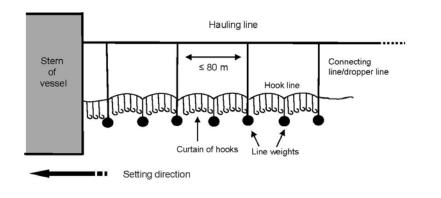


ANNEX 25-02/B

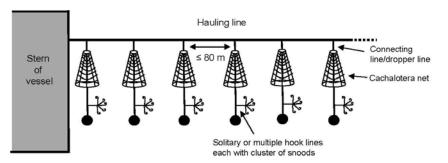
- 1. Effective BEDs have been demonstrated to have two main operational characteristics<sup>1</sup>:
  - (i) deterrence of birds from flying directly into the area where the line is being hauled;
  - (ii) prevention of birds that are sitting on the surface from swimming into the hauling bay area.
- 2. Thus, vessels are encouraged to use BEDs that demonstrate these two characteristics.
  - <sup>1</sup> Examples of BEDs, that have been shown to have the characteristics described in paragraph 1 are available from the CCAMLR Secretariat and the <u>CCAMLR website</u>.

#### ANNEX 25-02/C





Typical configuration of trotline method



# **CONSERVATION MEASURE 25-03 (2011)**<sup>1</sup> Minimisation of the incidental mortality of seabirds and marine mammals in the course of trawl fishing in the Convention Area

Species	seabirds,
	marine mammals
Area	all
Season	all
Gear	trawl

The Commission,

- Noting the need to reduce the incidental mortality of, or injury to, seabirds and marine mammals from fishing operations,
- <u>Adopts</u> the following measures to reduce the incidental mortality of, or injury to, seabirds and marine mammals during trawl fishing.
- 1. The use of net monitor cables on vessels in the CAMLR Convention Area is prohibited.
- 2. Vessels operating within the Convention Area should at all times arrange the location and level of lighting so as to minimise illumination directed out from the vessel, consistent with the safe operation of the vessel.
- 3. The discharge of  $offal^{2,3}$  and  $discards^4$  shall be prohibited during the shooting and hauling of trawl gear.
- 4. Nets should be cleaned prior to shooting to remove items that might attract birds.

- 5. Vessels should adopt shooting and hauling procedures that minimise the time that the net is lying on the surface of the water with the meshes slack. Net maintenance should, to the extent possible, not be carried out with the net in the water.
- 6. Vessels should be encouraged to develop gear configurations that will minimise the chance of birds encountering the parts of the net to which they are most vulnerable. This could include increasing the weighting or decreasing the buoyancy of the net so that it sinks faster, or placing coloured streamers or other devices over particular areas of the net where the mesh sizes create a particular danger to birds.
  - <sup>1</sup> Except for waters adjacent to the Kerguelen and Crozet Islands
  - <sup>2</sup> 'Offal' is defined as bait and by-products from the processing of fish and other organisms, including parts or sections of fish or organisms which are by-products of processing.
  - <sup>3</sup> 'Stick water' is a liquid discharge produced as a by-product of processing of krill and fish. As stick water does not contain a source of food for birds, it is not considered as offal (see footnote 2).
  - <sup>4</sup> For the purpose of this conservation measure, 'discards' are defined as whole fish or other organisms, except elasmobranchs and invertebrates where the vessel is fishing north of 60°S, returned to the sea dead or with low expectation of survival, as described in the Observer Logbook L5 form.

### **CONSERVATION MEASURE 26-01 (2015)**<sup>1,2</sup> General environmental protection during fishing

Species	all
Area	all
Season	all
Gear	all

The Commission,

- <u>Concerned</u> that certain activities associated with fishing may affect the Antarctic marine environment and that these activities have played a notable role in CCAMLR's efforts to minimise incidental mortality of non-target species such as seabirds and seals,
- <u>Noting</u> that previous CCAMLR recommendations, and the provisions of the MARPOL 73/78 Convention and its annexes, prohibit the disposal of all plastics at sea in the CAMLR Convention Area,
- <u>Noting</u> various provisions of the Protocol on Environmental Protection to the Antarctic Treaty, in particular its annexes as well as related Recommendations and Measures of the Antarctic Treaty Consultative Meetings,
- <u>Recollecting</u> that for many years advice from the Scientific Committee has indicated that significant numbers of Antarctic fur seals have been entangled and killed in plastic packaging bands in the Convention Area,
- <u>Noting</u> the recommendations of CCAMLR and the provisions of the MARPOL Convention and its annexes which prohibit the jettisoning of all plastics at sea, and that entanglement of fur seals is still continuing,
- <u>Recognising</u> that the bait boxes used on fishing vessels in particular, and other packages in general, need not be secured by plastic packaging bands because suitable alternatives exist,

<u>Adopts</u> the following conservation measure to minimise possible effects on the marine environment arising from fishing-related activities in the context of mitigating incidental mortality of non-target species and protecting the marine environment in accordance with Article IX of the Convention.

Disposal of Plastic Packaging Bands

- 1. The use on fishing vessels of plastic packaging bands to secure bait boxes shall be prohibited.
- 2. The use of other plastic packaging bands for other purposes on fishing vessels which do not use on-board incinerators (closed systems) shall be prohibited.
- 3. Any packaging bands, once removed from packages, shall be cut into approximately 30 cm sections, so that they do not form a continuous loop and at the earliest opportunity burned in the on-board incinerator.
- 4. Any plastic residue shall be stored on board the vessel until reaching port and in no case discarded at sea.

Prohibition of Discharge in High-Latitude Fisheries

- 5. Vessels fishing south of 60°S shall be prohibited from dumping or discharging:
  - (i) oil or fuel products or oily residues into the sea, except as permitted under Annex I of MARPOL 73/78;
  - (ii) garbage;
  - (iii) food wastes not capable of passing through a screen with openings no greater than 25 mm;
  - (iv) poultry or parts (including egg shells);
  - (v) sewage within 12 n miles of land or ice shelves, or sewage while the ship is travelling at a speed of less than 4 knots;
  - (vi) incineration ash.
- 6. Vessels fishing south of 60°S also shall be prohibited from dumping or discharging:
  - (i)  $offal^3$
  - (ii) discards<sup>4</sup>.
- 7. Fish or other organisms taken during fishing operations with high expectation of survival<sup>5</sup>, and other benthic organisms<sup>6</sup> may be returned to the sea, only after fulfilling the relevant requirements of Conservation Measure 22-07; paragraph 7 of Conservation Measure 41-01; and the relevant reporting requirements of other conservation measures.

#### Translocation of Poultry

- 8. Live poultry or other living birds shall not be brought into areas south of 60°S, and any dressed poultry not consumed shall be removed from those areas.
  - <sup>1</sup> Except for waters adjacent to the Kerguelen and Crozet Islands
  - <sup>2</sup> Except for waters adjacent to the Prince Edward Islands
  - <sup>3</sup> 'Offal' is defined as bait and by-products from the processing of fish and other organisms, including parts or sections of fish or organisms which are by-products of processing.
  - <sup>4</sup> 'Discards' are defined as whole fish or other organisms returned to the sea dead or with low expectation of survival, as described in Observer Logbook L5 form.
  - <sup>5</sup> As described in Observer Logbook L5 form.
  - <sup>6</sup> For the purposes of this conservation measure, 'other benthic organisms' refers to benthic organisms as defined in the CCAMLR VME Taxa Classification Guide and other habitat forming taxa, which are not included in the definitions of offal and discards in footnotes 3 and 4 respectively.

CONSERVATION MEASURE 31-01 (1986)	Species	target
Regulation of fishing around South Georgia	Area	48.3
(Statistical Subarea 48.3)	Season	all
(Statistical Subarca 40.5)	Gear	all

Without prejudice to other conservation measures adopted by the Commission, for species upon which fisheries are permitted around South Georgia (Statistical Subarea 48.3), the Commission shall, at its 1987 Meeting, adopt limitations on catch, or equivalent measures, binding for the 1987/88 season.

Such limitations of catch or equivalent measures shall be based upon the advice of the Scientific Committee, taking into account any data resulting from fishery surveys around South Georgia.

For each fishing season after 1987/88, the Commission shall establish such limitations or other measures, as necessary, around South Georgia on a similar basis at the meeting of the Commission immediately preceding that season.

<b>CONSERVATION MEASURE 31-02 (2007)</b> <sup>1,2</sup>	Species	all
General measure for the closure of all fisheries	Area	all
General measure for the closure of an insheries	Season	all
	Gear	all

This conservation measure governs the closure of all fisheries and is adopted in accordance with Article IX of the Convention.

General 1. Following notification by the Secretariat of the closure of a fishery (Conservation Measures 23-01, 23-02, 23-03 and 41-01 refer), all vessels in the area, management area, subarea, division, small-scale research unit or other management unit subject to the closure notice, shall remove all their fishing gear from the water by the notified closure date and time.

- On receipt of such notification by the vessel, no further longlines may be 2. set within 24 hours of the notified closure date and time. If such notification is received less than 24 hours before the closure date and time, no further longlines may be set following receipt of that notification.
- 3. All vessels should depart the closed fishery as soon as all fishing gear has been removed from the water.
- 4. Notwithstanding paragraph 1, should it appear likely that a vessel will be unable to remove all its fishing gear from the water by the notified closure date and time because of:
  - (i) consideration of the safety of the vessel and crew;
  - the limitations which may arise from adverse weather conditions; (ii)
  - (iii) sea-ice cover: or
  - (iv) the need to protect the Antarctic marine environment,

the vessel shall notify the Flag State concerned of the situation. The Flag State or vessel shall also notify the Secretariat. The vessel shall nonetheless make all reasonable efforts to remove all its fishing gear from the water as soon as possible.

Other 5. In the event the vessel is unable to remove all of its fishing gear from the water by the notified closure date and time, the Flag State shall promptly inform the Secretariat. On receipt of such information the Secretariat erations shall promptly inform Members.

- 6 If paragraph 5 applies, the Flag State shall carry out an investigation of the vessel's actions and, according to its domestic procedures, report on its findings, including all relevant matters, to the Commission no later than the next meeting of the Commission. The final report should assess whether the vessel made all reasonable efforts to remove all its fishing gear from the water:
  - by the notified closure date and time; and (i)
  - as soon as possible after the notification referred to in paragraph 4. (ii)
- 7. In the event that a vessel does not depart the closed fishery as soon as all fishing gear has been removed from the water, the Flag State or vessel should inform the Secretariat. On receipt of such information the Secretariat shall promptly inform Members.
  - Except for waters adjacent to the Kerguelen and Crozet Islands 2
  - Except for waters adjacent to the Prince Edward Islands

# CONSERVATION MEASURE 32-01 (2001) Fishing seasons

Species	all
Area	all
Season	all
Gear	all

The Commission hereby adopts the following conservation measure in accordance with Article IX of the Convention:

The fishing season for all Convention Area species is 1 December to 30 November of the following year, unless otherwise set in specific conservation measures.

# CONSERVATION MEASURE 32-02 (2012)SpeciesvariousProhibition of directed fishingAreavariousSeasonallGearall

This conservation measure is adopted in accordance with Article IX of the Convention:

Directed fishing on taxa in areas specified in Annex 32-02/A is prohibited, subject to the conditions listed in that annex.

T All other species of finfish

1,2

Area	Taxon	Chaenocephalus aceratus	Dissostichus eleginoides	Dissostichus spp.	Electrona carlsbergi	Gobionotothen gibberifrons	Lepidonotothen squamifrons	Notothenia rossii	Patagonotothen guntheri	Pseudochaenichthys georgianus	
Subarea 48.1		1,2	1,2	1,2	1,2	1,2	1,2	1,2,4	1,2	1,2	
Subarea 48.2		1,2	1,2	1,2	1,2	1,2	1,2	1,2,4	1,2	1,2	
Subarea 48.3		3			1,2	3	3	4	3	3	
Division 58.4.4a				1,2,5			1,2,5				
Division 58.4.4b				1,2			1,2				
Division 58.5.1			1,2,6								
Division 58.5.2 east	of										

#### **PROHIBITION OF DIRECTED FISHING**

Prohibition of directed fishing, subject to conditions as indicated:

1,2

1,2,5,6

1,2,5

<sup>1</sup> The prohibition shall not apply to the taking of specified taxa for the purpose of scientific research in accordance with Conservation Measure 24-01.

1,2

1.2

- <sup>2</sup> The prohibition shall apply until at least such time that a survey of stock biomass is carried out in the specified area, its results reported to, and analysed by, the Working Group on Fish Stock Assessment and a decision that the area be reopened to directed fishing for that taxon is made by the Commission based on the advice of the Scientific Committee.
- <sup>3</sup> The prohibition shall apply until a decision that the area be reopened to directed fishing for that taxon is made by the Commission based on the advice of the Scientific Committee.
- <sup>4</sup> By-catches of *Notothenia rossii* in fisheries directed to other taxa shall be kept to the level allowing the optimum recruitment to the stock.
- <sup>5</sup> Except for waters adjacent to the Prince Edward Islands
- <sup>6</sup> Except for waters adjacent to the Kerguelen and Crozet Islands

No prohibition of directed fishing

79°20'E and outside the EEZ to the west of 79°20'E

Subarea 88.2 north of 65°S

Subarea 58.6

Subarea 58.7

Subarea 88.3

CONSERVATION MEASURE 32-09 (2015)	Species	toothfish
Prohibition of directed fishing for <i>Dissostichus</i> spp. except	Area	48.5
in accordance with specific conservation measures	Season	2015/16
in the 2015/16 season	Gear	all

The Commission hereby adopts the following conservation measure in accordance with Article IX of the Convention:

Directed fishing for *Dissostichus* spp. in Statistical Subarea 48.5 is prohibited from 1 December 2015 to 30 November 2016.

#### CONSERVATION MEASURE 32-18 (2006) Conservation of sharks

Species	sharks
Area	all
Season	all
Gear	all

The Commission,

Recalling the aims of the Convention, and particularly its Article IX,

- <u>Recognising</u> that the Food and Agriculture Organization of the United Nations (FAO), in its International Plan of Action for the Conservation and Management of Sharks, requests that States, within the framework of their respective competencies and consistent with international law, should strive to cooperate through regional fisheries management organisations with a view to ensuring the sustainability of shark stocks,
- <u>Mindful</u> of the fact that a large number of sharks are caught in fisheries operating within the Convention Area and that such catch may be unsustainable,
- <u>Bearing</u> in mind, furthermore, that, pending the collection of information on the status of shark stocks, it would be appropriate to restrict and, if possible, to reduce removals from these stocks,
- <u>Recognising</u> the need to collect data on catches, discards and trade in order to manage and conserve sharks,

hereby adopts the following conservation measure, in accordance with Article IX of the Convention:

- 1. Directed fishing on shark species in the Convention Area, for purposes other than scientific research, is prohibited. This prohibition shall apply until such time as the Scientific Committee has investigated and reported on the potential impacts of this fishing activity and the Commission has agreed on the basis of advice from the Scientific Committee that such fishing may occur in the Convention Area.
- 2. Any by-catch of shark, especially juveniles and gravid females, taken accidentally in other fisheries, shall, as far as possible, be released alive.

#### CONSERVATION MEASURE 33-01 (1995) Limitation of the by-catch of *Gobionotothen gibberifrons*, *Chaenocephalus aceratus*, *Pseudochaenichthys georgianus*, *Notothenia rossii* and *Lepidonotothen squamifrons* in Statistical Subarea 48.3

Species	by-catch
Area	48.3
Season	all
Gear	all

This conservation measure is adopted in accordance with Conservation Measure 31-01:

In any directed fishery in Statistical Subarea 48.3 in any fishing season, the by-catch of *Gobionotothen gibberifrons* shall not exceed 1 470 tonnes; the by-catch of *Chaenocephalus aceratus* shall not exceed 2 200 tonnes; and the by-catch of *Pseudochaenichthys georgianus*, *Notothenia rossii* and *Lepidonotothen squamifrons* shall not exceed 300 tonnes each.

These limits shall be kept under review by the Commission taking into account the advice of the Scientific Committee.

CONSERVATION MEASURE 33-02 (2015)	Species	by-catch
Limitation of by-catch in Statistical Division 58.5.2	Area	58.5.2
	Season	2015/16
in the 2015/16 season	Gear	all

- 1. There shall be no directed fishing for any species other than *Dissostichus eleginoides* and *Champsocephalus gunnari* in Statistical Division 58.5.2 in the 2015/16 fishing season.
- 2. In directed fisheries in Statistical Division 58.5.2 in the 2015/16 season, the by-catch of *Channichthys rhinoceratus* shall not exceed 1 663 tonnes, the by-catch of *Lepidonotothen squamifrons* shall not exceed 80 tonnes, the by-catch of *Macrourus caml* and *Macrourus whitsoni* combined shall not exceed 409 tonnes, the by-catch of *Macrourus holotrachys* and *Macrourus carinatus* combined shall not exceed 360 tonnes, and the by-catch of skates and rays shall not exceed 120 tonnes. For the purposes of this measure 'skates and rays' should be counted as a single species.
- 3. The by-catch of any fish species not mentioned in paragraph 2, and for which there is no other catch limit in force, shall not exceed 50 tonnes in Statistical Division 58.5.2.
- 4. If, in the course of a directed fishery, the by-catch in any one haul<sup>1</sup> is equal to, or greater than, 5 tonnes for *Channichthys rhinoceratus*, 3 tonnes for all *Macrourus* spp. combined, or 2 tonnes for *Lepidonotothen squamifrons*, or 2 tonnes of *Somniosus* spp., or 2 tonnes of skates and rays, then the fishing vessel shall not fish using that method of fishing at any point within 5 n miles<sup>2</sup> of the location where the by-catch limit is exceeded for a period of at least five days<sup>3</sup>. The location where the by-catch limit is exceeded is defined as the path<sup>4</sup> followed by the fishing vessel.
- 5. If, in the course of a directed fishery, the by-catch in any one haul<sup>1</sup> of any other by-catch species for which by-catch limitations apply under this conservation measure is equal to, or greater than, 1 tonne, then the fishing vessel shall not fish using that

method of fishing at any point within 5 n miles<sup>2</sup> of the location where the by-catch exceeded 1 tonne for a period of at least five days<sup>3</sup>. The location where the by-catch exceeded 1 tonne is defined as the path<sup>4</sup> followed by the fishing vessel.

<sup>1</sup> For the purposes of this conservation measure, for a longline, each haul applies to a single longline regardless of how contiguous sections of gear are connected.

- <sup>2</sup> This provision concerning the minimum distance separating fishing locations is adopted pending the adoption of a more appropriate definition of a fishing location by the Commission.
- <sup>3</sup> The specified period is adopted in accordance with the reporting period specified in Conservation Measure 23-01, pending the adoption of a more appropriate period by the Commission.
- <sup>4</sup> For a trawl, the path is defined from the point at which the fishing gear was first deployed from the fishing vessel to the point at which the fishing gear was retrieved by the fishing vessel. For a longline or a pot line, the path is defined from the point at which the first anchor of a set was deployed to the point at which the last anchor of that set was deployed.

# **CONSERVATION MEASURE 33-03 (2015)**<sup>1,2</sup> Limitation of by-catch in new and exploratory fisheries in the 2015/16 season

Species	by-catch
Area	various
Season	2015/16
Gear	all

- 1. This conservation measure applies to new and exploratory fisheries in all areas containing small-scale research units (SSRUs) in the 2015/16 season, except where specific by-catch limits apply.
- 2. The catch limits for all by-catch species are set out in Annex 33-03/A. Within these catch limits, the total catch<sup>3</sup> of by-catch species in any SSRU or combination of SSRUs, as defined in relevant conservation measures, shall not exceed the following limits:
  - skates and rays: 5% of the catch limit of *Dissostichus* spp. or 50 tonnes, whichever is greater;
  - *Macrourus* spp.: 16% of the catch limit for *Dissostichus* spp. or 20 tonnes, whichever is greater;
  - all other species combined: 20 tonnes.
- 3. For the purposes of this measure '*Macrourus* spp.' and 'skates and rays' should each be counted as a single species.
- 4. On all vessels, all skates and rays must be brought on board or alongside the hauler to be checked for tags and for their condition to be assessed. Recaptured tagged skates and rays, as per Conservation Measure 41-01, Annex 41-01/C, paragraphs 2(vii) and (ix), should not be re-released. Unless otherwise specified by scientific observers, all other skates and rays caught alive and with a high probability of survival should be released alive, by vessels, by cutting snoods, and when practical, removing the hooks, and the number should be recorded and reported to the Secretariat.
- 5. If the by-catch of any one species is equal to, or greater than, 1 tonne in any one haul or set, then the fishing vessel shall move to another location at least 5 n miles<sup>4</sup> distant. The fishing vessel shall not return to any point within 5 n miles of the location where the by-catch exceeded 1 tonne for a period of at least five days<sup>5</sup>. The location where the by-catch exceeded 1 tonne is defined as the path<sup>6</sup> followed by the fishing vessel.

#### 33-03

- 6. If the catch of *Macrourus* spp. taken by a single vessel in any two 10-day periods<sup>7</sup> in a single SSRU exceeds 1 500 kg in each 10-day period and exceeds 16% of the catch of *Dissostichus* spp. by that vessel in that SSRU in those periods, the vessel shall cease fishing in that SSRU for the remainder of the season.
  - <sup>1</sup> Except for waters adjacent to the Kerguelen and Crozet Islands
  - <sup>2</sup> Except for waters adjacent to the Prince Edward Islands
  - <sup>3</sup> Total green weight caught, excluding individuals released alive.
  - <sup>4</sup> This provision concerning the minimum distance separating fishing locations is adopted pending the adoption of a more appropriate definition of a fishing location by the Commission.
  - <sup>5</sup> The specified period is adopted in accordance with the reporting period specified in Conservation Measure 23-01, pending the adoption of a more appropriate period by the Commission.
  - <sup>6</sup> For a trawl, the path is defined from the point at which the fishing gear was first deployed from the fishing vessel to the point at which the fishing gear was retrieved by the fishing vessel. For a longline, the path is defined from the point at which the first anchor of a set was deployed to the point at which the last anchor of that set was deployed.
  - <sup>7</sup> A 10-day period is defined as day 1 to day 10, day 11 to day 20, or day 21 to the last day of the month.

### ANNEX 33-03/A

Subarea/	Region	Dissostichus spp.		By-catch catch lim	it
division		catch limit (tonnes per region)	Skates and rays (tonnes per region)	Macrourus spp. (tonnes per region)	Other species (tonnes per SSRU)
48.6	North of 60°S	198	50	32	20
	South of 60°S	340	50	54	20
58.4.1	Whole division	660	50	105	20
58.4.2	Whole division	35	50	20	20
58.4.3a	Whole division	32	50	26	20
58.4.3b	Whole division	0	-	-	-
88.1	Whole subarea	2 870	143	430	20
88.2	Whole subarea	619	50	99	20

Table 1: By-catch catch limits for new and exploratory fisheries in 2015/16.

Region: As defined in column 2 of this table.

Rules for catch limits for by-catch species:

Skates and rays: 5% of the catch limit for *Dissostichus* spp. or 50 tonnes, whichever is greater (SC-CAMLR-XXI, paragraph 5.76).

Macrourus spp.: 16% of the catch limit for Dissostichus spp. or 20 tonnes, whichever is greater, except in Statistical Division 58.4.3a (SC-CAMLR-XXII, paragraph 4.207), and Statistical Subarea 88.1 (SC-CAMLR-XXVII, paragraph 4.162).

Other species: 20 tonnes per SSRU.

CONSERVATION MEASURE 41-01 (2015) <sup>1,2</sup>	Species	toothfish
General measures for exploratory fisheries for <i>Dissostichus</i> spp.	Area	various
in the Convention Area in the 2015/16 season	Season	2015/16
in the Convention Area in the 2015/10 season	Gear	longline, trawl

The Commission hereby adopts the following conservation measure:

- 1. This conservation measure applies to exploratory fisheries using the trawl or longline methods, except for such fisheries where the Commission has given specific exemptions to the extent of those exemptions. In trawl fisheries, a haul comprises a single deployment of the trawl net. In longline fisheries, a haul comprises the setting of one or more lines in a single location.
- 2. Fishing should take place over as large a geographical and bathymetric range as possible to obtain the information necessary to determine fishery potential and to avoid over-concentration of catch and effort. To this end, fishing in any small-scale research unit (SSRU) shall cease when the reported catch reaches the specified catch limit and that SSRU shall be closed to fishing for the remainder of the season.
- 3. In order to give effect to paragraph 2, above:
  - (i) the precise geographic position of a haul in trawl fisheries will be determined by the midpoint of the path between the start point and end point of the haul for the purposes of catch and effort reporting;
  - (ii) the precise geographic position of a haul/set in longline fisheries will be determined by the centre point of the line or lines deployed for the purposes of catch and effort reporting;
  - (iii) the vessel will be deemed to be fishing in any SSRU from the beginning of the setting process until the completion of the hauling of all lines;
  - (iv) catch and effort information for each species by SSRU shall be reported to the Executive Secretary each day using the Daily Catch and Effort Reporting System set out in Conservation Measure 23-07;
  - (v) the Secretariat shall notify Contracting Parties participating in these fisheries when the total catch for *Dissostichus eleginoides* and *Dissostichus mawsoni* combined in any SSRU is likely to reach the specified catch limit, and of the closure of that SSRU when that limit is reached<sup>3</sup>. No part of a trawl path may lie within a closed SSRU and no part of a longline may be set within a closed SSRU.
- 4. The by-catch in each exploratory fishery shall be regulated as in Conservation Measure 33-03.
- 5. The total number and weight of *Dissostichus eleginoides* and *Dissostichus mawsoni* discarded, including those with the 'jellymeat' condition, shall be reported.
- 6. Each vessel participating in the exploratory fisheries for *Dissostichus* spp. during the 2015/16 season shall have one scientific observer appointed in accordance with the

CCAMLR Scheme of International Scientific Observation and, where possible, one additional scientific observer, on board throughout all fishing activities within the fishing season.

- 7. The Data Collection Plan (Annex 41-01/A), Research Plan (Annex 41-01/B) and Tagging Program (Annex 41-01/C) shall be implemented. Data collected pursuant to the Data Collection and Research Plans for the period up to 31 August 2016 shall be reported to CCAMLR by 30 September 2016 so that the data will be available to the meeting of the Working Group on Fish Stock Assessment (WG-FSA) in 2016. Such data taken after 31 August 2016 shall be reported to CCAMLR not later than three months after the closure of the fishery, but, where possible, submitted in time for the consideration of WG-FSA.
- 8. Members who choose not to participate in the fishery prior to the commencement of the fishery shall inform the Secretariat of changes in their plans no later than one month before the start of the fishery. If, for whatever reason, Members are unable to participate in the fishery, they shall inform the Secretariat no later than one week after finding that they cannot participate. The Secretariat will inform all Contracting Parties immediately after such notification is received.
  - <sup>1</sup> Except for waters adjacent to the Kerguelen and Crozet Islands
  - <sup>2</sup> Except for waters adjacent to the Prince Edward Islands
  - <sup>3</sup> The closure of fisheries is governed by Conservation Measure 31-02.

ANNEX 41-01/A

# DATA COLLECTION PLAN FOR EXPLORATORY FISHERIES

- 1. All vessels will comply with the Daily Catch and Effort Reporting Systems (Conservation Measure 23-07) and Monthly Fine-scale Catch, Effort and Biological Data Reporting Systems (Conservation Measures 23-04 and 23-05).
- The vessel shall ensure that sufficient samples are made available to the on-board observers to enable collection of all data required by the <u>Observer Sampling</u> <u>Requirements<sup>1</sup></u> and those specified for the current season, and as described in the <u>CCAMLR Scientific Observers Manual<sup>1</sup></u> for finfish fisheries.
- 3. Data specific to longline fisheries will be collected. These include:
  - (i) position and sea depth at each end of every line in a haul;
  - (ii) setting, soak and hauling times;
  - (iii) number and species of fish lost at surface;
  - (iv) number of hooks set;
  - (v) bait type;
  - (vi) baiting success (%);
  - (vii) hook type.
  - <sup>1</sup> Available from the CCAMLR website.

#### 41-01

#### ANNEX 41-01/B

#### **RESEARCH PLAN FOR EXPLORATORY FISHERIES**

- 1. Activities under this Research Plan shall not be exempted from any conservation measure in force.
- 2. This plan applies to all small-scale research units (SSRUs) as defined in Table 1 and Figure 1.
- 3. Except when fishing in Statistical Subareas 88.1 and 88.2, any vessel must operate in accordance with the research activities agreed by the Scientific Committee for 2015/16. Only research hauls shall be deployed during these activities<sup>1</sup>.
- 4. To be designated as a research haul:
  - (i) each research haul must be separated<sup>2</sup> by not less than 3 n miles from any other research haul, distance to be measured from the geographical midpoint of each research haul;
  - (ii) each haul shall comprise: for longlines, at least 3 500 hooks and no more than 5 000 hooks; this may comprise a number of separate lines set in the same location; for trawls, at least 30 minutes effective fishing time as defined in the *Draft Manual for Bottom Trawl Surveys in the Convention Area*<sup>3</sup> (SC-CAMLR-XI, Annex 5, Appendix H, Attachment E, paragraph 4);
  - (iii) each haul of a longline shall have a soak time of not less than six hours, measured from the time of completion of the setting process to the beginning of the hauling process.
- 5. In the exploratory fisheries, all data specified in the Data Collection Plan (Annex 41-01/A) of this conservation measure shall be collected for every haul.
- 6. The vessel shall ensure that the observer has access to sufficient samples to enable collection of all data required by the <u>Observer Sampling Requirements</u><sup>3</sup> and those specified in the Data Collection Plan (Annex 41-01/A) for the current season, and as described in the <u>CCAMLR Scientific Observers Manual</u><sup>3</sup> for finfish fisheries.
  - Vessels shall prioritise conducting research sets within the designated research blocks. However, in research blocks where access is reduced due to sea-ice, the following procedure shall be applied:
    - (i) in the event that a vessel attempts research fishing in a research block and finds that insufficient area is accessible to conduct research sets, the vessel shall notify the Secretariat, and may attempt to set research sets in a buffer zone up to one fine-scale rectangle wide around the research block, or move to another research block;
    - (ii) if this buffer zone is also inaccessible due to sea-ice, the vessel shall notify the Secretariat, and then the vessel may attempt to set research lines in an extended buffer zone up to two fine-scale rectangles wide around the research block, or move to another research block;
    - (iii) if, during the course of fishing in the buffer zone or the extended buffer zone, sea-ice conditions change such that sufficient area to conduct research sets in the original research block become accessible, then the vessel shall prioritise further research hauls within the original research block;

#### 41-01

- (iv) if the research block, buffer zone and/or extended buffer zone are all inaccessible, the vessel may move to any other designated research block where the catch limit has not been reached.
- <sup>2</sup> In the research activities conducted in 2015/16, 50% of research lines could be set with less than 3 n miles separation. Once the depletion phase was commenced in the research activities conducted by Spain in 2015/16, research lines would be set with less than 3 n miles separation.
- <sup>3</sup> Available from the CCAMLR website.

Region	SSRU	Boundary line
48.6	の と り い の を を	From 50°S 20°W, due east to 1°30'E, due south to 60°S, due west to 20°W, due north to 50°S. From 60°S 20°W, due east to 10°W, due south to coast, westward along coast to 20°W, due north to 60°S. From 60°S 10°W, due east to 0° longitude, due south to coast, westward along coast to 10°W, due north to 60°S. From 60°S 0° longitude, due east to 10°E, due south to coast, westward along coast to 10°E, due north to 60°S. From 60°S 10°E, due east to 20°E, due south to coast, westward along coast to 10°E, due north to 60°S. From 60°S 10°E, due east to 20°E, due south to coast, westward along coast to 10°E, due north to 60°S. From 60°S 10°E, due east to 20°E, due south to coast, westward along coast to 20°E, due north to 60°S. From 50°S 1°30'E, due east to 30°E, due south to 60°S, due west to 1°30'E, due north to 60°S.
58.4.1	H G F E D C B A	From 55°S 86°E, due east to 150°E, due south to 60°S, due west to 86°E, due north to 55°S. From 60°S 86°E, due east to 90°E, due south to coast, westward along coast to 80°E, due north to 64°S, due east to 86°E, due north to 60°S. From 60°S 90°E, due east to 100°E, due south to coast, westward along coast to 90°E, due north to 60°S. From 60°S 100°E, due east to 110°E, due south to coast, westward along coast to 100°E, due north to 60°S. From 60°S 110°E, due east to 110°E, due south to coast, westward along coast to 110°E, due north to 60°S. From 60°S 110°E, due east to 120°E, due south to coast, westward along coast to 110°E, due north to 60°S. From 60°S 110°E, due east to 130°E, due south to coast, westward along coast to 120°E, due north to 60°S. From 60°S 120°E, due east to 130°E, due south to coast, westward along coast to 130°E, due north to 60°S. From 60°S 140°E, due east to 150°E, due south to coast, westward along coast to 130°E, due north to 60°S.
58.4.2	ШDCBY	From $62^{\circ}S$ 30°E, due east to 40°E, due south to coast, westward along coast to 30°E, due north to $62^{\circ}S$ . From $62^{\circ}S$ 40°E, due east to 50°E, due south to coast, westward along coast to 40°E, due north to $62^{\circ}S$ . From $62^{\circ}S$ 50°E, due east to 60°E, due south to coast, westward along coast to 50°E, due north to $62^{\circ}S$ . From $62^{\circ}S$ 60°E, due east to 70°E, due south to coast, westward along coast to 60°E, due north to $62^{\circ}S$ . From $62^{\circ}S$ 60°E, due east to 70°E, due south to coast, westward along coast to 60°E, due north to $62^{\circ}S$ .
58.4.3a	Α	Whole division, from 56°S 60°E, due east to 73°10′E, due south to 62°S, due west to 60°E, due north to 56°S.
58.4.3b	ШDCBY	From $56^{\circ}S$ 73°10'E, due east to 79°E, south to 59°S, due west to 73°10'E, due north to $56^{\circ}S$ . From $60^{\circ}S$ 73°10'E, due east to 86°E, south to 64°S, due west to 73°10'E, due north to 60°S. From 59°S 73°10'E, due east to 79°E, south to 60°S, due west to 73°10'E, due north to 59°S. From 59°S 79°E, due east to 86°E, south to 60°S, due west to 79°E, due north to 59°S. From 56°S 79°E, due east to 80°E, south to 55°S, due east to 86°E, south to 59°S, due west to 79°E, due north to 56°S.
58.4.4	D C B A	From $51^{\circ}S$ 40°E, due east to 42°E, due south to 54°S, due west to 40°E, due north to $51^{\circ}S$ . From $51^{\circ}S$ 42°E, due east to 46°E, due south to 54°S, due west to 42°E, due north to $51^{\circ}S$ . From $51^{\circ}S$ 46°E, due east to 50°E, due south to 54°S, due west to 46°E, due north to $51^{\circ}S$ . Whole division excluding SSRUs A, B, C, and with outer boundary from $50^{\circ}S$ 30°E, due east to $60^{\circ}E$ , due south to $62^{\circ}S$ , due west to $30^{\circ}E$ , due north to $51^{\circ}S$ .

Table 1:Description of small-scale research units (SSRUs) (see also Figure 1).

Region	SSRU	Boundary line
58.6	D C B A	From $45^{\circ}S$ 40°E, due east to $44^{\circ}E$ , due south to $48^{\circ}S$ , due west to $40^{\circ}E$ , due north to $45^{\circ}S$ . From $45^{\circ}S$ 44°E, due east to $48^{\circ}E$ , due south to $48^{\circ}S$ , due west to $44^{\circ}E$ , due north to $45^{\circ}S$ . From $45^{\circ}S$ 48°E, due east to $51^{\circ}E$ , due south to $48^{\circ}S$ , due west to $48^{\circ}E$ , due north to $45^{\circ}S$ . From $45^{\circ}S$ $51^{\circ}E$ , due east to $54^{\circ}E$ , due south to $48^{\circ}S$ , due west to $51^{\circ}E$ , due north to $45^{\circ}S$ .
58.7	Α	From $45^{\circ}S$ $37^{\circ}E$ , due east to $40^{\circ}E$ , due south to $48^{\circ}S$ , due west to $37^{\circ}E$ , due north to $45^{\circ}S$ .
88.1	ABCDEFGHIIXIM	From $60^{\circ}S$ 150°E, due east to 170°E, due south to $65^{\circ}S$ , due west to 150°E, due north to $60^{\circ}S$ . From $60^{\circ}S$ 170°E, due east to 170°W, due south to $66^{\circ}40'S$ , due west to 170°E, due north to $66^{\circ}S$ . From $60^{\circ}S$ 170°E, due east to 170°W, due south to 70^{\circ}S, due west to 178°W, due north to $65^{\circ}S$ . From $65^{\circ}S$ 150°E, due east to 170°W, due south to 70°S, due west to 158°W, due north to $65^{\circ}S$ . From $65^{\circ}S$ 150°E, due east to 170°W, due south to 70°S, due west to 160°E, due north to $65^{\circ}S$ . From $65^{\circ}S$ 160°E, due east to 170°E, due south to 70°S, due west to 160°E, due north to $65^{\circ}S$ . From $65^{\circ}S$ 150°E, due east to 170°E, due south to 70°S, due west to 160°E, due north to $65^{\circ}S$ . From $68^{\circ}30'S$ 160°E, due east to 170°E, due south to 70°S, due west to 160°E, due north to $65^{\circ}S$ . From $66^{\circ}40'S$ 170°E, due east to 170°E, due south to 70°S, due west to 170°E, due north to $65^{\circ}S$ . From $70^{\circ}50S$ 170°E, due east to 170°E, due south to 70°S, due west to 170°E, due north to $68^{\circ}30'S$ . From $70^{\circ}50S$ 170°E, due east to 170°E, due south to 70°S, due west to 170°E, due north to $70^{\circ}50'S$ . From $70^{\circ}50S$ 178°50E, due east to 170°W, due south to 73°S, due west to 170°E, northward along coast to 73°S. From $70^{\circ}50S$ tu east to 170°W, due south to 70°S, due west to 170°E, northward along coast to 73°S. From $70^{\circ}50E$ , due east to 170°W, due south to 70°S, due west to 170°E, due north to 70°S.
88.2	- HGFCB	From 60°S 170°W, due east to 160°W, due south to coast, westward along coast to 170°W, due north to 60°S. From 70°50'S 150°W, due east to 150°W, due south to coast, westward along coast to 160°W, due north to 60°S. From 70°50'S 150°W, due east to 140°W, due south to coast, westward along coast to 150°W, due north to 70°50'S. From 70°50'S 140°W, due east to 130°W, due south to coast, westward along coast to 130°W, due north to 70°50'S. From 70°50'S 130°W, due east to 130°W, due south to coast, westward along coast to 130°W, due north to 70°50'S. From 70°50'S 130°W, due east to 110°W, due south to coast, westward along coast to 130°W, due north to 70°50'S. From 70°50'S 120°W, due east to 110°W, due south to coast, westward along coast to 120°W, due north to 70°50'S. From 70°50'S 150°W, due east to 100°W, due south to coast, westward along coast to 110°W, due north to 70°50'S. From 70°50'S 150°W, due east to 105°W, due south to coast, westward along coast to 120°W, due north to 70°50'S. From 60°S 150°W, due east to 105°W, due south to 60°S, due west to 150°W, due north to 60°S.
88.3	D C B A	From 60°S 105°W, due east to 95°W, due south to coast, westward along coast to 105°W, due north to 60°S. From 60°S 95°W, due east to 85°W, due south to coast, westward along coast to 95°W, due north to 60°S. From 60°S 85°W, due east to 75°W, due south to coast, westward along coast to 85°W, due north to 60°S. From 60°S 75°W, due east to 70°W, due south to coast, westward along coast to 75°W, due north to 60°S.

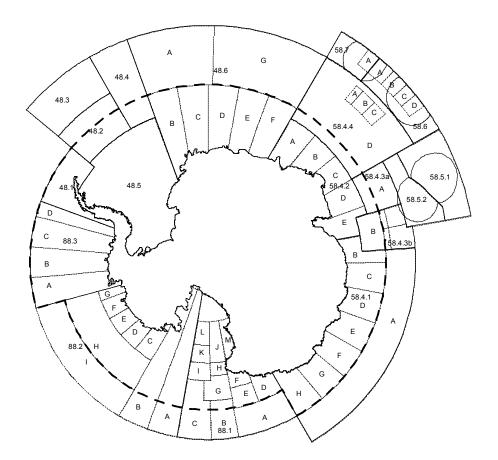


Figure 1: Small-scale research units for new and exploratory fisheries. The boundaries of these units are listed in Table 1. EEZ boundaries for Australia, France and South Africa are marked in order to address notifications for new and exploratory fisheries in waters adjacent to these zones. Dashed line – approximate delineation between *Dissostichus eleginoides* and *Dissostichus mawsoni*.

ANNEX 41-01/C

#### TAGGING PROGRAM FOR *DISSOSTICHUS* SPP. AND SKATES IN EXPLORATORY FISHERIES

- 1. The responsibility for ensuring tagging, tag recovery and correct reporting shall lie with the Flag State of the fishing vessel. The fishing vessel shall cooperate with the CCAMLR scientific observer in undertaking the tagging program.
- 2. This program shall apply in each exploratory longline fishery, and any vessel that participates in more than one exploratory fishery shall apply the following in each exploratory fishery in which that vessel fishes:
  - (i) Each longline vessel shall tag and release *Dissostichus* spp., continuously while fishing, at a rate specified in the conservation measure for that fishery according to the <u>CCAMLR Tagging Protocol</u><sup>1</sup>.

- (ii) The program shall target toothfish of all sizes in order to meet the tagging requirements. Only fish suitable to tag using the suitability criteria in the CCAMLR Tagging Protocol shall be tagged and released. The availability of these fish shall be reported by the observer. All released toothfish must be double-tagged. All toothfish that are not tagged must be retained.
- (iii) The length frequency of tagged toothfish shall reflect the length frequency of the catch<sup>2</sup>. Each vessel shall achieve a minimum tag-overlap statistic<sup>3</sup> of 60% for each species of *Dissostichus*. However, for any vessel fishing for *Dissostichus* spp. which meets the required tagging rate, the minimum tag overlap statistic of 60% shall not apply for a species of *Dissostichus* for which less than 30 fish have been tagged.
- (iv) Releases should cover as broad a geographical area as possible. In regions where both species occur, the tagging rate shall be in proportion to the species and lengths of each *Dissostichus* spp. present in the catch.
- (v) Members wishing to tag skates are advised to follow the protocols developed during the Year-of-the-Skate.
- (vi) All toothfish and skate tags for use in exploratory fisheries shall be sourced from the Secretariat.
- (vii) All toothfish shall be examined for the presence of tags. All skates shall be brought on board or alongside the hauler to be checked for tags and for their condition to be assessed. Recaptured tagged fish (i.e. fish caught that have a previously inserted tag) shall not be re-released, even if at liberty for only a short period.
- (viii) Recaptured tagged toothfish should be biologically sampled (length, weight, sex, gonad stage) and an electronic time-stamped photograph taken of the tag together with recovered otoliths, detailing the number and colour of the tag.
- (ix) Recaptured tagged skates should be identified to the lowest possible taxonomic level and biologically sampled (length, weight, sex, gonad stage), two electronic time-stamped photographs should be taken, one of the whole skate with tag attached and one close-up of the tag detailing the number and colour of the tag.
- 3. Toothfish that are tagged and released shall not be counted against the catch limits.
- 4. All relevant tag data, and any data recording tag recaptures, shall be reported electronically in the CCAMLR format<sup>4</sup> to the Executive Secretary (i) by the vessel every month along with its monthly fine-scale catch and effort (C2) data, and (ii) by the observer as part of the data reporting requirements for observer data<sup>4</sup>.
- 5. All relevant tag data, any data recording tag recaptures, and specimens (tags and otoliths) from recaptures shall also be reported electronically in the CCAMLR format<sup>4</sup> to the relevant regional tag data repository as detailed in the <u>CCAMLR Tagging</u> <u>Protocol</u><sup>1,4</sup>.
  - <sup>1</sup> Available from the CCAMLR website.

- <sup>2</sup> Vessels may implement this requirement by tagging fish at an appropriate rate per number of fish brought alongside the hauler. See the CCAMLR Tagging Protocol for further guidance.
- <sup>3</sup> The tag overlap statistic ( $\theta$ ) shall be calculated as follows:

$$\theta = \left(1 - \frac{\sum_{i=1}^{n} |P_i - P_c|}{2}\right) \times 100$$

where  $P_t$  is the proportion of all fish tagged in length bin *i*,  $P_c$  is the proportion of all fish caught (i.e. the sum of all fish caught and either landed or tagged and released), for 10 cm length bins. In accordance with the CCAMLR Tagging Protocol for exploratory fisheries.

#### CONSERVATION MEASURE 41-02 (2015) Limits on the fishery for *Dissostichus eleginoides* in Statistical Subarea 48.3 in the 2015/16 and 2016/17 seasons

Species	toothfish
Area	48.3
Season	2015/16,
	2016/17
Gear	longline, pot

The Commission hereby adopts the following conservation measure in accordance with Conservation Measure 31-01:

Access

- 1. The fishery for *Dissostichus eleginoides* in Statistical Subarea 48.3 shall be conducted by vessels using longlines or pots only.
- 2. For the purpose of this fishery, the area open to the fishery is defined as that portion of Statistical Subarea 48.3 that lies within the area bounded by latitudes 52°30'S and 56°0'S and by longitudes 33°30'W and 48°0'W.
- 3. A map illustrating the area defined by paragraph 2 is appended to this conservation measure (Annex 41-02/A). The portion of Statistical Subarea 48.3 outside that defined above shall be closed to directed fishing for *Dissostichus eleginoides* in the 2015/16 and 2016/17 seasons.
- Catch limit 4. The total catch of *Dissostichus eleginoides* in Statistical Subarea 48.3 in the 2015/16 and 2016/17 seasons shall be limited to 2 750 tonnes in each season. The catch limit shall be further subdivided between the Management Areas shown in Annex 41-02/A as follows:

Management Area A: 0 tonnes Management Area B: 825 tonnes in each season Management Area C: 1 925 tonnes in each season.

Season 5. For the purpose of the longline fishery for *Dissostichus eleginoides* in Statistical Subarea 48.3, the 2015/16 and 2016/17 seasons are defined as the period from 16 April to 14 September in each season, or until the catch limit is reached, whichever is sooner. For the purpose of the pot fishery for *Dissostichus eleginoides* in Statistical Subarea 48.3, the 2015/16 and 2016/17 seasons are defined as the period from 1 December to 30 November in each season, or until the catch limit is reached, whichever is sooner.

41-02

#### By-catch 6.

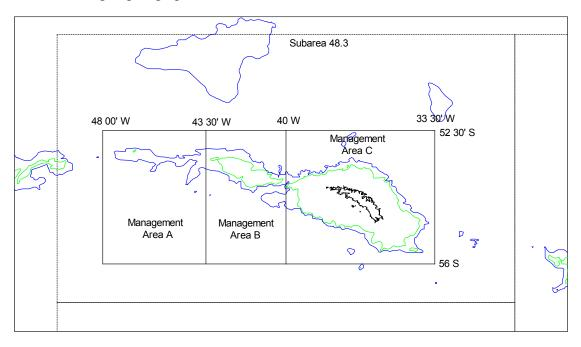
- 6. Any by-catch of crab shall, as far as possible, be released alive.
- 7. The by-catch of finfish in the fishery for *Dissostichus eleginoides* in Statistical Subarea 48.3 in the 2015/16 and 2016/17 seasons shall not exceed 138 tonnes for skates and rays and 138 tonnes for *Macrourus* spp. in each season. For the purpose of these by-catch limits, '*Macrourus* spp.' and 'skates and rays' shall each be counted as a single species.
- 8. If the by-catch of any one species is equal to, or greater than, 1 tonne in any one haul or set, then the fishing vessel shall move to another location at least 5 n miles<sup>1</sup> distant. The fishing vessel shall not return to any point within 5 n miles of the location where the by-catch exceeded 1 tonne for a period of at least five days<sup>2</sup>. The location where the by-catch exceeded 1 tonne is defined as the path<sup>3</sup> followed by the fishing vessel.
- Mitigation 9. The operation of this fishery shall be carried out in accordance with Conservation Measure 25-02 so as to minimise the incidental mortality of seabirds in the course of fishing.
  - 10. Longlines shall be set at night only (i.e. during the hours of darkness between the times of nautical twilight<sup>4</sup>)<sup>5</sup>.
- Observers 11. Each vessel participating in this fishery shall have at least one scientific observer appointed in accordance with the CCAMLR Scheme of International Scientific Observation and, where possible, one additional scientific observer on board throughout all fishing activities within the fishing period.
- Data:12.For the purpose of implementing this conservation measure, the following<br/>shall apply:
  - (i) the Five-day Catch and Effort Reporting System set out in Conservation Measure 23-01;
  - (ii) the Monthly Fine-scale Catch and Effort Reporting System set out in Conservation Measure 23-04. Fine-scale data shall be submitted on a haul-by-haul basis.
  - 13. For the purpose of Conservation Measures 23-01 and 23-04, the target species is *Dissostichus eleginoides* and 'by-catch species' are defined as any species other than *Dissostichus eleginoides*.
  - 14. The total number and weight of *Dissostichus eleginoides* discarded, including those with the 'jellymeat' condition, shall be reported. These fish will count towards the total allowable catch.
- Data:15.Fine-scale biological data, as required under Conservation Measure 23-05,<br/>shall be collected and recorded. Such data shall be reported in accordance<br/>with the CCAMLR Scheme of International Scientific Observation.

Research 16. Catches of Dissostichus eleginoides taken under the provisions of Conservation Measure 24-01 in the area of the fishery defined in this fishing conservation measure shall be considered as part of the catch limit. Environ-Conservation Measure 26-01 applies. 17 mental protection This provision concerning the minimum distance separating fishing locations is adopted pending the adoption of a more appropriate definition of a fishing location by the Commission. 2 The specified period is adopted in accordance with the reporting period specified in Conservation Measure 23-01, pending the adoption of a more appropriate period by the Commission. 3 For a longline or a pot, the path is defined from the point at which the first anchor of a set was deployed to the point at which the last anchor of that set was deployed. 4 The exact times of nautical twilight are set forth in the Nautical Almanac tables for the relevant latitude, local time and date. A copy of the algorithm for calculating these times is available from the CCAMLR Secretariat. All times, whether for ship operations or observer reporting, shall be referenced to Coordinated Universal Time (UTC). 5

Wherever possible, setting of lines should be completed at least three hours before sunrise (to reduce loss of bait to/catches of white-chinned petrels).

ANNEX 41-02/A

Statistical Subarea 48.3 – the area of the fishery and the three management areas for catch allocation according to paragraph 4. 1 000 and 2 000 m contours are shown.



CONSERVATION MEASURE 41-03 (2015)	Species	toothfish
Limits on the fishery for <i>Dissostichus</i> spp. in Statistical	Area	48.4
Subarea 48.4 in the 2015/16 season	Season	2015/16
Subarea 40.4 In the 2015/10 season	Gear	longline

- Access 1. Directed fishing shall be by longlines only. The use of all other methods of directed fishing for *Dissostichus* spp. in Statistical Subarea 48.4 shall be prohibited.
  - 2. For the purpose of this fishery, the area open to fishing is defined as that portion of Statistical Subarea 48.4 that lies within the area bounded by latitudes  $55^{\circ}30$ 'S and  $57^{\circ}20$ 'S and by longitudes  $25^{\circ}30$ 'W and  $29^{\circ}30$ 'W, and by latitudes  $57^{\circ}20$ 'S and  $60^{\circ}00$ 'S and by longitudes  $24^{\circ}30$ 'W and  $29^{\circ}00$ 'W.
  - 3. A map illustrating the areas defined by paragraph 2 is appended to this conservation measure (Annex 41-03/A). The portion of Statistical Subarea 48.4 outside that defined above shall be closed to directed fishing for *Dissostichus* spp. in the 2015/16 season.
- Catch limit 4. The total catch of *Dissostichus eleginoides* shall be limited to 47 tonnes.
  - 5. The total catch of *Dissostichus mawsoni* shall be limited to 39 tonnes.
- Season
  6. For the purposes of the fishery for *Dissostichus* spp. in Statistical Subarea 48.4, the fishing season shall be 1 December 2015 to 30 November 2016, or until the catch limits for both species are reached, whichever is sooner. If the catch limit for *Dissostichus mawsoni* is reached prior to the closure of the fishery, the area south of latitude 57°20'S shall be closed. If the catch limit for *Dissostichus eleginoides* is reached prior to the closure of the fishery, the area north of 58°00'S shall be closed.
- By-catch 7. The by-catch of finfish shall not exceed 4.3 tonnes for skates and rays and 13.8 tonnes for *Macrourus* spp.
  - 8. The by-catch of finfish shall trigger a move-on rule if the catch of skates and rays exceeds 5% of the catch of *Dissostichus* spp. in any one haul or set, or if the catch of *Macrourus* spp. reaches 150 kg and exceeds 16% of the catch of *Dissostichus* spp. in any one haul or set. If the move-on rule is triggered, then the fishing vessel shall move to another location at least 5 n miles<sup>1</sup> distant. The fishing vessel shall not return to any point within 5 n miles of the location where the move-on rule was triggered for a period of at least five days<sup>2</sup>. The location where the move-on rule was triggered is defined as the path<sup>3</sup> followed by the fishing vessel.
  - 9. For the purpose of these by-catch limits, '*Macrourus* spp.' and 'skates and rays' shall each be counted as a single species.
- Mitigation 10. Fishing in Statistical Subarea 48.4 shall be carried out in accordance with the provisions of Conservation Measure 25-02.

- 11. Any vessel catching a total of three (3) seabirds shall immediately be required to set longlines at night only (i.e. during the hours of darkness between the times of nautical twilight<sup>4</sup>)<sup>5</sup>.
- Observers 12. Each vessel participating in the fishery for *Dissostichus* spp. in Statistical Subarea 48.4 shall have at least one scientific observer, appointed in accordance with the CCAMLR Scheme of International Scientific Observation, on board throughout all fishing activities within the fishing period.
- Data:13.For the purpose of implementing this conservation measure, the following<br/>shall apply:
  - (i) the Five-day Catch and Effort Reporting System set out in Conservation Measure 23-01;
  - (ii) the Monthly Fine-scale Catch and Effort Data Reporting System set out in Conservation Measure 23-04. Data shall be reported on a haul-by-haul basis. For the purposes of Conservation Measure 23-04, the target species are *Dissostichus eleginoides* and *Dissostichus mawsoni*, and 'by-catch species' are defined as any species other than *Dissostichus* spp.
- Data:14.Fine-scale biological data, as required under Conservation Measure 23-05,<br/>shall be collected and recorded. Such data shall be reported in accordance<br/>with the CCAMLR Scheme of International Scientific Observation.
- Tagging<br/>program15.Each vessel taking part in the fishery for *Dissostichus* spp. in Statistical<br/>Subarea 48.4 shall undertake a tagging program in accordance with the<br/>CCAMLR Tagging Protocol. The following additional provisions shall<br/>apply:
  - (i) fish should be tagged at an average rate of five fish per tonne of green weight catch throughout the season;
  - (ii) fish should be tagged that have been caught across as broad a range of depths within the designated area as practicable;
  - (iii) fish of a range of total lengths should be tagged.

16. Conservation Measure 26-01 applies.

mental protection

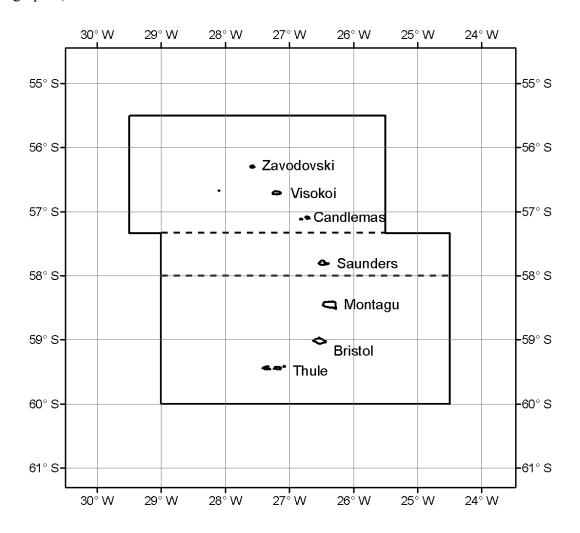
Environ-

- <sup>1</sup> This provision concerning the minimum distance separating fishing locations is adopted pending the adoption of a more appropriate definition of a fishing location by the Commission.
- <sup>2</sup> The specified period is adopted in accordance with the reporting period specified in Conservation Measure 23-01, pending the adoption of a more appropriate period by the Commission.
- <sup>3</sup> For a longline or a pot, the path is defined from the point at which the first anchor of a set was deployed to the point at which the last anchor of that set was deployed.

- <sup>4</sup> The exact times of nautical twilight are set forth in the Nautical Almanac tables for the relevant latitude, local time and date. A copy of the algorithm for calculating these times is available from the CCAMLR Secretariat. All times, whether for ship operations or observer reporting, shall be referenced to Coordinated Universal Time (UTC).
- <sup>5</sup> Wherever possible, setting of lines should be completed at least three hours before sunrise (to reduce loss of bait to/catches of white-chinned petrels).

ANNEX 41-03/A

Statistical Subarea 48.4 – The fishery as defined in paragraph 2. Latitudes and longitudes are given in degrees, and the dashed lines indicate latitudes  $57^{\circ}20$ 'S and  $58^{\circ}00$ 'S (refer paragraph 6).



CONSERVATION MEASURE 41-04 (2015)	Species	toothfish
Limits on the exploratory fishery for <i>Dissostichus</i> spp.	Area	48.6
in Statistical Subarea 48.6 in the 2015/16 season	Season	2015/16
in Statistical Subarea 40.0 in the 2015/10 season		longline

The Commission hereby adopts the following conservation measure in accordance with Conservation Measure 21-02:

- Access 1. Fishing for *Dissostichus* spp. in Statistical Subarea 48.6 shall be limited to the exploratory longline fishery by Japan and South Africa. The fishery shall be conducted by Japanese and South African flagged vessels using longlines only. No more than one vessel per country shall fish at any one time.
  - 2. This fishery shall be subject to the conditions in Conservation Measure 41-01, Annex 41-01/B. For the purpose of this fishery, the area open to fishing is defined by the research blocks in Annex 41-04/A.
- Catch limit 3. The total catch of *Dissostichus* spp. in Statistical Subarea 48.6 in the 2015/16 season shall not exceed a precautionary catch limit of 538 tonnes applied as follows:

Research blocks 48.6_1 and 48.6_2	Dissostichus eleginoides	28 tonnes
Research block 48.6_2	Dissostichus mawsoni	170 tonnes
Research block 48.6_3	Dissostichus spp.	50 tonnes
Research block 48.6_4	Dissostichus spp.	100 tonnes
Research block 48.6_5	Dissostichus spp.	190 tonnes.

- Season
   4. For the purpose of the exploratory longline fishery for *Dissostichus* spp. in Statistical Subarea 48.6, the 2015/16 season is defined as the period from 1 December 2015 to 30 November 2016.
- By-catch 5. The by-catch in this fishery shall be regulated as set out in Conservation Measure 33-03.
- Mitigation 6. The exploratory longline fishery for *Dissostichus* spp. in Statistical Subarea 48.6 shall be carried out in accordance with the provisions of Conservation Measure 25-02.
  - 7. Any vessel catching a total of three (3) seabirds shall immediately change to night setting only (i.e. setting only during the hours of darkness between the times of nautical twilight<sup>1</sup>)<sup>2</sup>.
- Observers 8. Each vessel participating in the fishery shall have at least two scientific observers, one of whom shall be an observer appointed in accordance with the CCAMLR Scheme of International Scientific Observation, on board throughout all fishing activities within the fishing period.

# Data:9.For the purpose of implementing this conservation measure in the 2015/16catch/effortseason, the following shall apply:

- (i) the Daily Catch and Effort Reporting System set out in Conservation Measure 23-07;
- (ii) the Monthly Fine-scale Catch and Effort Reporting System set out in Conservation Measure 23-04. Fine-scale data shall be submitted on a haul-by-haul basis.
- 10. For the purpose of Conservation Measures 23-07 and 23-04, the target species is *Dissostichus* spp. and 'by-catch species' are defined as any species other than *Dissostichus* spp.
- Data: 11. Fine-scale biological data, as required under Conservation biological Measure 23-05, shall be collected and recorded. Such data shall be reported in accordance with the CCAMLR Scheme of International Scientific Observation.
- Research 12. Each vessel participating in this exploratory fishery shall conduct fishery-based research in accordance with the Research Plan and Tagging Program described in Conservation Measure 41-01, Annex 41-01/B and Annex 41-01/C respectively.
  - 13. Toothfish shall be tagged at a rate of at least five fish per tonne green weight caught.

Environmental protection 15. There shall be no offal<sup>3</sup> discharge in this fishery.

Conservation Measures 22-06, 22-07 and 22-08 apply.

- <sup>1</sup> The exact times of nautical twilight are set forth in the Nautical Almanac tables for the relevant latitude, local time and date. A copy of the algorithm for calculating these times is available from the CCAMLR Secretariat. All times, whether for ship operations or observer reporting, shall be referenced to Coordinated Universal Time (UTC).
- <sup>2</sup> Wherever possible, when night setting, setting of lines should be completed at least three hours before sunrise (to reduce loss of bait to/catches of white-chinned petrels).
- <sup>3</sup> 'Offal' is defined as bait and by-products from the processing of fish and other organisms, including parts or sections of fish or organisms which are by-products of processing.

ANNEX 41-04/A

#### **RESEARCH BLOCKS**

Research block 48.	6_1 coordinates
50°30'S	01°00'E
51°30'S	01°00'E
51°30'S	03°00'E
52°00'S	03°00'E
52°00'S	05°00'E

Research block 48.6_1	coordinates (continued)
51°30'S	05°00'E
51°30'S	06°00'E
50°00'S	06°00'E
50°00'S	02°00'E
50°30'S	02°00'E
Decembril 11-11-40 ( )	
Research block 48.6_2	
54°00'S 55°00'S	01°00'E 01°00'E
55°00'S	01 00 E 02°00'E
	02°00'E
55°30'S 55°30'S	02 00 E 04°00'E
	04°00'E
56°30'S	
56°30'S	07°00'E
56°00'S	07°00'E
56°00'S	08°00'E
54°00'S	08°00'E
54°00'S	09°00'E
53°00'S	09°00'E
53°00'S	03°00'E
53°30'S	03°00'E
53°30'S	02°00'E
54°00'S	02°00'E
Research block 48.6 3	coordinates
64°30'S	01°00'E
66°00'S	01°00'E
66°00'S	04°00'E
65°00'S	04°00'E
65°00'S	07°00'E
64°30'S	07°00'E
Research block 48.6_4	
68°20'S	10°00'E
68°20'S	13°00'E
69°30'S	13°00'E
69°30'S	10°00'E
69°45'S	10°00'E
69°45'S	06°00'E
69°00'S	06°00'E
69°00'S	10°00'E
Research block 48.6 5	coordinates
71°00'S	15°00'W
71°00'S	13°00'W
70°30'S	13°00'W
70°30'S	11°00'W
70°30'S	10°00'W

Research block 48.6_	5 coordinates (continued)
69°30'S	10°00'W
69°30'S	09°00'W
70°00'S	09°00'W
70°00'S	08°00'W
69°30'S	08°00'W
69°30'S	07°00'W
70°30'S	07°00'W
70°30'S	10°00'W
71°00'S	10°00'W
71°00'S	11°00'W
71°30'S	11°00'W
71°30'S	15°00'W.

CONSERVATION MEASURE 41-05 (2015)	Species	toothfish
Limits on the exploratory fishery for <i>Dissostichus</i> spp.	Area	58.4.2
in Statistical Division 58.4.2 in the 2015/16 season	Season	2015/16
III Statistical Division 50.4.2 In the 2015/10 season	Gear	longline

The Commission hereby adopts the following conservation measure in accordance with Conservation Measure 21-02, and notes that this measure would be for one year and that data arising from these activities would be reviewed by the Scientific Committee:

- Access
   1. Fishing for *Dissostichus* spp. in Statistical Division 58.4.2 shall be limited to the exploratory longline fishery by Australia, France, Japan, Republic of Korea and Spain. The fishery shall be conducted by one (1) Australian, one (1) French, one (1) Japanese, one (1) Korean and one (1) Spanish flagged vessel using longlines only.
  - 2. This fishery shall be subject to the conditions in Conservation Measure 41-01, Annex 41-01/B. For the purpose of this fishery, the area open to fishing is defined by the research block in Annex 41-05/A.
- Catch limit 3. The total catch of *Dissostichus* spp. in Statistical Division 58.4.2 in the 2015/16 season shall not exceed a precautionary catch limit of 35 tonnes applied as follows:

SSRU A - 30 tonnes<sup>1</sup> SSRU B - 0 tonnes SSRU C - 0 tonnes SSRU D - 0 tonnes SSRU E - 35 tonnes.

Season 4. For the purpose of the exploratory longline fishery for *Dissostichus* spp. in Statistical Division 58.4.2, the 2015/16 season is defined as the period from 1 December 2015 to 30 November 2016.

- Fishing 5. The exploratory longline fishery for *Dissostichus* spp. in Statistical Division 58.4.2 shall be carried out in accordance with the provisions of Conservation Measure 41-01, except paragraph 6.
- By-catch 6. The by-catch in this fishery shall be regulated as set out in Conservation Measure 33-03.
- Mitigation 7. The exploratory longline fishery for *Dissostichus* spp. in Statistical Division 58.4.2 shall be carried out in accordance with the provisions of Conservation Measure 25-02.
  - 8. Any vessel catching a total of three (3) seabirds shall immediately change to night setting only (i.e. setting only during the hours of darkness between the times of nautical twilight<sup>2</sup>)<sup>3</sup>.
- Observers 9. Each vessel participating in the fishery shall have at least two scientific observers, one of whom shall be an observer appointed in accordance with the CCAMLR Scheme of International Scientific Observation, on board throughout all fishing activities within the fishing period.
- Research 10. Each vessel participating in this exploratory fishery shall conduct fishery-based research in accordance with the Research Plan and Tagging Program described in Conservation Measure 41-01, Annex 41-01/B and Annex 41-01/C respectively.
  - 11. Toothfish shall be tagged at a rate of at least five fish per tonne green weight caught.
- Data:12.For the purpose of implementing this conservation measure in the 2015/16catch/effortseason, the following shall apply:
  - (i) the Daily Catch and Effort Reporting System set out in Conservation Measure 23-07;
  - (ii) the Monthly Fine-scale Catch and Effort Reporting System set out in Conservation Measure 23-04. Fine-scale data shall be submitted on a haul-by-haul basis;
  - (iii) fishing vessels undertaking research in accordance with Conservation Measure 24-01 shall report data in accordance with the requirements (i) and (ii) above.
  - 13. For the purpose of Conservation Measures 23-07 and 23-04, the target species is *Dissostichus* spp. and 'by-catch species' are defined as any species other than *Dissostichus* spp.

Data:14.Fine-scale biological data, as required under Conservation Measure 23-05,<br/>shall be collected and recorded. Such data shall be reported in accordance<br/>with the CCAMLR Scheme of International Scientific Observation.

Environ-	15.	Conservation Measure 26-01 applies.
mental protection	16.	Conservation Measures 22-06, 22-07 and 22-08 apply.

- $\frac{1}{1}$  The Commission agreed that no fishing would take place in this SSRU in 2015/16.
  - <sup>2</sup> The exact times of nautical twilight are set forth in the Nautical Almanac tables for the relevant latitude, local time and date. A copy of the algorithm for calculating these times is available from the CCAMLR Secretariat. All times, whether for ship operations or observer reporting, shall be referenced to Coordinated Universal Time (UTC).
  - <sup>3</sup> Wherever possible, when night setting, setting of lines should be completed at least three hours before sunrise (to reduce loss of bait to/catches of white-chinned petrels).

ANNEX 41-05/A

#### **RESEARCH BLOCKS**

Research block 58.4.2	_1 coordinates
66°00'S	70°00'E
67°30'S	70°00'E
67°30'S	76°00'E
66°00'S	76°00'E.

#### CONSERVATION MEASURE 41-06 (2015) Limits on the exploratory fishery for *Dissostichus* spp. on Elan Bank (Statistical Division 58.4.3a) outside areas of national jurisdiction in the 2015/16 season

Species	toothfish
Area	58.4.3a
Season	2015/16
Gear	longline

The Commission hereby adopts the following conservation measure in accordance with Conservation Measure 21-02:

- Access 1. Fishing for *Dissostichus* spp. on Elan Bank (Statistical Division 58.4.3a) outside areas of national jurisdiction shall be limited to the exploratory fishery by France and Japan. The fishery shall be conducted by one (1) French and one (1) Japanese flagged vessel using longlines only.
  - 2. This fishery shall be subject to the conditions in Conservation Measure 41-01, Annex 41-01/B. The area open to fishing is defined by the research block in Annex 41-06/A.
- Catch limit 3. The total catch of *Dissostichus* spp. on Elan Bank (Statistical Division 58.4.3a) outside areas of national jurisdiction in the 2015/16 season shall not exceed a precautionary catch limit of 32 tonnes applied as follows:

Research block  $58.4.3a_1 - 32$  tonnes.

- Season
   4. For the purpose of the exploratory longline fishery for *Dissostichus* spp. on Elan Bank (Statistical Division 58.4.3a) outside areas of national jurisdiction, the 2015/16 season is defined as the period from 1 December 2015 to 30 November 2016, or until the catch limit is reached, whichever is sooner.
- By-catch 5. The by-catch in this fishery shall be regulated as set out in Conservation Measure 33-03.
- Mitigation 6. The operation of this fishery shall be carried out in accordance with Conservation Measure 25-02 so as to minimise the incidental mortality of seabirds in the course of fishing.
  - 7. Any vessel catching a total of three (3) seabirds shall immediately change to night setting only (i.e. setting only during the hours of darkness between the times of nautical twilight<sup>1</sup>)<sup>2</sup>.
- Observers 8. Each vessel participating in this fishery shall have at least one scientific observer appointed in accordance with the CCAMLR Scheme of International Scientific Observation and, where possible, one additional scientific observer, on board throughout all fishing activities within the fishing period.
- Data:9.For the purpose of implementing this conservation measure in the 2015/16catch/effortseason, the following shall apply:
  - (i) the Daily Catch and Effort Reporting System set out in Conservation Measure 23-07;
  - (ii) the Monthly Fine-scale Catch and Effort Reporting System set out in Conservation Measure 23-04. Fine-scale data shall be submitted on a haul-by-haul basis.
  - 10. For the purpose of Conservation Measures 23-07 and 23-04, the target species is *Dissostichus* spp. and 'by-catch species' are defined as any species other than *Dissostichus* spp.
- Data:11.Fine-scale biological data, as required under Conservation Measure 23-05,<br/>shall be collected and recorded. Such data shall be reported in accordance<br/>with the CCAMLR Scheme of International Scientific Observation.
- Research 12. Each vessel participating in this exploratory fishery shall conduct fishery-based research in accordance with the Research Plan and Tagging Program described in Conservation Measure 41-01, Annex 41-01/B and Annex 41-01/C respectively.
  - 13. Toothfish shall be tagged at a rate of at least five fish per tonne green weight caught.

Environ-	14.	Conservation Measure 26-01 applies.
mental protection	15.	Conservation Measures 22-06, 22-07 and 22-08 apply.

- <sup>1</sup> The exact times of nautical twilight are set forth in the Nautical Almanac tables for the relevant latitude, local time and date. A copy of the algorithm for calculating these times is available from the CCAMLR Secretariat. All times, whether for ship operations or observer reporting, shall be referenced to Coordinated Universal Time (UTC).
- <sup>2</sup> Wherever possible, when night setting, setting of lines should be completed at least three hours before sunrise (to reduce loss of bait to/catches of white-chinned petrels).

ANNEX 41-06/A

#### **RESEARCH BLOCKS**

Research block 58.4.3a	_1 coordinates
56°00'S	65°00'E
57°30'S	65°00'E
57°30'S	73°00'E
56°00'S	73°00'E.

#### CONSERVATION MEASURE 41-07 (2015) Limits on the exploratory fishery for *Dissostichus* spp. on BANZARE Bank (Statistical Division 58.4.3b) outside areas of national jurisdiction in the 2015/16 season

Species	toothfish
Area	58.4.3b
Season	2015/16
Gear	longline

The Commission hereby adopts the following conservation measure in accordance with Conservation Measure 21-02:

- Access 1. Fishing for *Dissostichus* spp. on BANZARE Bank (Statistical Division 58.4.3b) outside areas of national jurisdiction shall be limited to longlines only.
- Catch limit 2. The total catch of *Dissostichus* spp. on BANZARE Bank (Statistical Division 58.4.3b) outside areas of national jurisdiction in the 2015/16 season shall not exceed a precautionary catch limit of 0 tonnes applied as follows:

SSRU A –	0 tonnes
SSRU B –	0 tonnes
SSRU C –	0 tonnes
SSRU D –	0 tonnes
SSRU E –	0 tonnes.

- Season
   For the purpose of the exploratory longline fishery for *Dissostichus* spp. on BANZARE Bank (Statistical Division 58.4.3b) outside areas of national jurisdiction, the 2015/16 season is defined as the period from 1 December 2015 to 30 November 2016, or until the catch limit is reached, whichever is sooner.
- By-catch 4. The by-catch in this fishery shall be regulated as set out in Conservation Measure 33-03.
- Mitigation 5. The operation of this fishery shall be carried out in accordance with Conservation Measure 25-02 so as to minimise the incidental mortality of seabirds in the course of fishing.
  - 6. Any vessel catching a total of three (3) seabirds shall immediately change to night setting only (i.e. setting only during the hours of darkness between the times of nautical twilight<sup>1</sup>)<sup>2</sup>.
- Observers 7. Each vessel participating in this fishery shall have at least one scientific observer appointed in accordance with the CCAMLR Scheme of International Scientific Observation and, where possible, one additional scientific observer, on board throughout all fishing activities within the fishing period.
- Data:8.For the purpose of implementing this conservation measure in the 2015/16catch/effortseason, the following shall apply:
  - (i) the Daily Catch and Effort Reporting System set out in Conservation Measure 23-07;
  - (ii) the Monthly Fine-scale Catch and Effort Reporting System set out in Conservation Measure 23-04. Fine-scale data shall be submitted on a haul-by-haul basis.
  - 9. For the purpose of Conservation Measures 23-07 and 23-04, the target species is *Dissostichus* spp. and 'by-catch species' are defined as any species other than *Dissostichus* spp.
- Data:10.Fine-scale biological data, as required under Conservation Measure 23-05,<br/>shall be collected and recorded. Such data shall be reported in accordance<br/>with the CCAMLR Scheme of International Scientific Observation.
- Research 11. Each vessel participating in this exploratory fishery shall conduct fishery-based research in accordance with the Research Plan and Tagging Program described in Conservation Measure 41-01, Annex 41-01/B and Annex 41-01/C respectively.
  - 12. Research shall be conducted in accordance with Conservation Measure 24-01.
  - 13. Toothfish shall be tagged at a rate of at least five fish per tonne green weight caught.

Environ-	14.	Conservation Measure 26-01 applies.
mental protection	15.	Conservation Measures 22-06, 22-07 and 22-08 apply.

- <sup>1</sup> The exact times of nautical twilight are set forth in the Nautical Almanac tables for the relevant latitude, local time and date. A copy of the algorithm for calculating these times is available from the CCAMLR Secretariat. All times, whether for ship operations or observer reporting, shall be referenced to Coordinated Universal Time (UTC).
- <sup>2</sup> Wherever possible, when night setting, setting of lines should be completed at least three hours before sunrise (to reduce loss of bait to/catches of white-chinned petrels).

# CONSERVATION MEASURE 41-08 (2015) Limits on the fishery for *Dissostichus eleginoides* in Statistical Division 58.5.2 in the 2015/16 and 2016/17 seasons

Species	toothfish
Area	58.5.2
Season	2015/16,
	2016/17
Gear	various

- Access 1. The fishery for *Dissostichus eleginoides* in Statistical Division 58.5.2 shall be conducted by vessels using trawls, pots or longlines only.
- Catch limit 2. The total catch of *Dissostichus eleginoides* in Statistical Division 58.5.2 in the 2015/16 and 2016/17 seasons shall be limited to 3 405 tonnes in each season west of 79°20'E.
- Season 3. For the purpose of the trawl and pot fisheries for Dissostichus eleginoides in Statistical Division 58.5.2, the 2015/16 and 2016/17 seasons are defined as the period from 1 December to 30 November in each season, or until the catch limit is reached, whichever is sooner. For the purpose of the longline fishery for *Dissostichus eleginoides* in Statistical Division 58.5.2, the 2015/16 and 2016/17 seasons are defined as the period from 1 May to 14 September in each season, or until the catch limit is reached, whichever is sooner. The season for longline fishing operations may be extended from 1 April to 30 April and 15 September to 30 November for any vessel which has demonstrated full compliance with Conservation Measure 25-02 in the previous season<sup>1</sup>. These extensions to the season will also be subject to a total catch limit of three (3) seabirds per vessel. If three (3) seabirds are caught during the season extension, fishing throughout the season extensions shall cease immediately for that vessel for the remainder of that fishing season.
- By-catch 4. Fishing shall cease if the by-catch of any species reaches its by-catch limit as set out in Conservation Measure 33-02.
- Mitigation 5. The operation of the trawl fishery shall be carried out in accordance with Conservation Measure 25-03 so as to minimise the incidental mortality of seabirds and mammals through the course of fishing. The operation of the longline fishery shall be carried out in accordance with Conservation Measure 25-02.

During the periods 1 April to 30 April in the 2015/16 and 2016/17 seasons, vessels shall use IWL gear in conjunction with paired streamer lines.

- Observers 6. Each vessel participating in this fishery shall have at least one scientific observer, and may include one appointed in accordance with the CCAMLR Scheme of International Scientific Observation, on board throughout all fishing activities within the fishing period, with the exception of the period 1 April to 30 April when two scientific observers shall be carried.
- Data:7.For the purpose of implementing this conservation measure, the following<br/>shall apply:
  - (i) the Ten-day Catch and Effort Reporting System set out in Annex 41-08/A;
  - (ii) the Monthly Fine-scale Catch and Effort Reporting System set out in Annex 41-08/A. Fine-scale data shall be submitted on a haul-by-haul basis.
  - 8. For the purpose of Annex 41-08/A, the target species is *Dissostichus eleginoides* and by-catch species are defined as any species other than *Dissostichus eleginoides*.
  - 9. The total number and weight of *Dissostichus eleginoides* discarded, including those with the 'jellymeat' condition, shall be reported. These fish will count towards the total allowable catch.
- Data:10.Fine-scale biological data, as required under Annex 41-08/A, shall be<br/>collected and recorded. Such data shall be reported in accordance with the<br/>CCAMLR Scheme of International Scientific Observation.
  - 11. Conservation Measure 26-01 applies.

mental protection

Environ-

Longline fishing during the period 15 to 30 November 2016 and 15 to 30 November 2017 would be conditional on the cumulative total number of hooks set in the period between 1 and 14 November 2014 and 1 and 14 November 2015 exceeding 500 000 hooks; and the cumulative total seabird by-catch being no more than three (3) seabirds over 1 to 14 November 2014 and no more than three (3) seabirds over 1 to 14 November 2015.

#### DATA REPORTING SYSTEM

A ten-day catch and effort reporting system shall be implemented:

- (i) for the purpose of implementing this system, the calendar month shall be divided into three reporting periods, viz: day 1 to day 10, day 11 to day 20 and day 21 to the last day of the month. The reporting periods are hereafter referred to as periods A, B and C;
- (ii) at the end of each reporting period, each Contracting Party participating in the fishery shall obtain from each of its vessels information on total catch and total days and hours fished for that period and shall, by electronic transmission, transmit the aggregated catch and days and hours fished for its vessels so as to reach the Executive Secretary no later than the end of the next reporting period;
- (iii) a report must be submitted by every Contracting Party taking part in the fishery for each reporting period for the duration of the fishery, even if no catches are taken;
- (iv) the catch of *Dissostichus eleginoides* and of all by-catch species must be reported;
- (v) such reports shall specify the month and reporting period (A, B and C) to which each report refers;
- (vi) immediately after the deadline has passed for receipt of the reports for each period, the Executive Secretary shall notify all Contracting Parties engaged in fishing activities in the division of the total catch taken during the reporting period and the total aggregate catch for the season to date;
- (vii) at the end of every three reporting periods, the Executive Secretary shall inform all Contracting Parties of the total catch taken during the three most recent reporting periods and the total aggregate catch for the season to date.

A fine-scale catch, effort and biological data reporting system shall be implemented:

- (i) the scientific observer(s) on board each vessel shall collect the data required to complete the CCAMLR fine-scale catch and effort data form C1 for trawl fishing, form C2 for longline fishing, or form C5 for pot fishing, latest versions. These data shall be submitted to the CCAMLR Secretariat not later than one month after the vessel returns to port;
- (ii) the catch of *Dissostichus eleginoides* and of all by-catch species must be reported;
- (iii) the numbers of seabirds and marine mammals of each species caught and released or killed must be reported;
- (iv) the scientific observer(s) on board each vessel shall collect data on the length composition from representative samples of *Dissostichus eleginoides* and by-catch species:

- (a) length measurements shall be to the nearest centimetre below;
- (b) representative samples of length composition shall be taken from each fine-scale grid rectangle (0.5° latitude by 1° longitude) fished in each calendar month;
- (v) the above data shall be submitted to the CCAMLR Secretariat not later than one month after the vessel returns to port.

CONSERVATION MEASURE 41-09 (2015)	Species	toothfish
Limits on the exploratory fishery for Dissostichus spp.	Area	88.1
in Statistical Subarea 88.1 in the 2015/16 season	Season	2015/16
in Staustical Subarta 00.1 in the 2015/10 season	Gear	longline

The Commission hereby adopts the following conservation measure in accordance with Conservation Measure 21-02:

- Access
  1. Fishing for *Dissostichus* spp. in Statistical Subarea 88.1 shall be limited to the exploratory longline fishery by Australia, Japan, Republic of Korea, New Zealand, Russia, Spain, Ukraine and the UK. The fishery shall be conducted by a maximum in the season of one (1) Australian, one (1) Japanese, two (2) Korean, three (3) New Zealand, three (3) Russian, two (2) Spanish, two (2) Ukrainian and two (2) UK flagged vessels using longlines only.
- Catch limit 2. The total catch of *Dissostichus* spp. in Statistical Subarea 88.1 in the 2015/16 season shall not exceed a precautionary catch limit of 2 870 tonnes applied as follows:

SSRU A – 0 tonnes SSRUs B, C and G – 360 tonnes total SSRU D – 0 tonnes SSRU E – 0 tonnes SSRU F – 0 tonnes SSRUs H, I and K – 2 050 tonnes total SSRUs J and L – 320 tonnes total SSRU M – 0 tonnes.

A research catch limit of 0 tonnes is set aside for the 2015/16 season for the research survey in Statistical Subarea 88.2 SSRUs A and B as set out in Conservation Measure 41-10.

- 3. Discrete research catch limits totalling 140 tonnes have been set aside in the 2015/16 season as follows:
  - for the Ross Sea shelf survey notified by New Zealand under Conservation Measure 24-01, to be undertaken by the vessel San Aotea II – 40 tonnes

		<ul> <li>for the Ross Sea winter survey notified by New Zealand under Conservation Measure 24-01, to be undertaken by the vessel <i>Janas</i> – 100 tonnes.</li> </ul>
		These research catch limits are fixed and shall not be modified by any overrun of the individual or combined SSRU catch limits for target or by-catch species in Statistical Subarea 88.1.
Season	4.	For the purpose of the exploratory longline fishery for <i>Dissostichus</i> spp. in Statistical Subarea 88.1, the 2015/16 season is defined as the period from 1 December 2015 to 31 August 2016.
Fishing operations	5.	The exploratory longline fishery for <i>Dissostichus</i> spp. in Statistical Subarea 88.1 shall be carried out in accordance with the provisions of Conservation Measure 41-01, except paragraph 6.
By-catch	6.	The total by-catch in Statistical Subarea 88.1 in the 2015/16 season shall not exceed a precautionary catch limit of 143 tonnes of skates and rays, and 430 tonnes of <i>Macrourus</i> spp. Within these total by-catch limits, individual limits will apply as follows:
		<ul> <li>SSRU A – 0 tonnes of any species</li> <li>SSRUs B, C and G total – 50 tonnes of skates and rays, 40 tonnes of <i>Macrourus</i> spp., 60 tonnes of other species</li> <li>SSRU D – 0 tonnes of any species</li> <li>SSRU E – 0 tonnes of any species</li> <li>SSRUS H, I and K total – 105 tonnes of skates and rays, 320 tonnes of <i>Macrourus</i> spp., 60 tonnes of other species</li> <li>SSRUs J and L – 50 tonnes of skates and rays, 70 tonnes of <i>Macrourus</i> spp., 40 tonnes of other species.</li> </ul>
		The by-catch in this fishery shall be regulated as set out in Conservation Measure 33-03.
Mitigation	7.	The exploratory longline fishery for <i>Dissostichus</i> spp. in Statistical Subarea 88.1 shall be carried out in accordance with the provisions of Conservation Measure 25-02.
	8.	Any vessel catching a total of three (3) seabirds shall immediately change to night setting only (i.e. setting only during the hours of darkness between the times of nautical twilight <sup>1</sup> ) <sup>2</sup> .
Observers	9.	Each vessel participating in the fishery shall have at least two scientific observers, one of whom shall be an observer appointed in accordance with the CCAMLR Scheme of International Scientific Observation, on board throughout all fishing activities within the fishing period.

- VMS 10. Each vessel participating in this exploratory longline fishery shall be required to operate a VMS at all times, in accordance with Conservation Measure 10-04.
- CDS 11. Each vessel participating in this exploratory longline fishery shall be required to participate in the Catch Documentation Scheme for *Dissostichus* spp., in accordance with Conservation Measure 10-05.
- Research 12. Each vessel participating in this exploratory fishery shall conduct fishery-based research in accordance with the Research Plan and Tagging Program described in Conservation Measure 41-01, Annex 41-01/B and Annex 41-01/C respectively. The setting of research hauls (Conservation Measure 41-01, Annex 41-01/B, paragraphs 3 and 4) is not required.
  - 13. Toothfish shall be tagged at a rate of at least one fish per tonne green weight caught in each SSRU.

Data:14.For the purpose of implementing this conservation measure in the 2015/16catch/effortseason, the following shall apply:

- (i) the Daily Catch and Effort Reporting System set out in Conservation Measure 23-07;
- (ii) the Monthly Fine-scale Catch and Effort Reporting System set out in Conservation Measure 23-04. Fine-scale data shall be submitted on a haul-by-haul basis.
- 15. For the purpose of Conservation Measures 23-07 and 23-04, the target species is *Dissostichus* spp. and 'by-catch species' are defined as any species other than *Dissostichus* spp.
- Data:16.Fine-scale biological data, as required under Conservation Measure 23-05,<br/>shall be collected and recorded. Such data shall be reported in accordance<br/>with the CCAMLR Scheme of International Scientific Observation.
- Environ- 17. Conservation Measure 26-01 applies.

mental

- protection 18. Conservation Measures 22-06, 22-07, 22-08 and 22-09 apply.
- Additional 19. Fishing for *Dissostichus* spp. in Statistical Subarea 88.1 shall be prohibited within 10 n miles of the coast of the Balleny Islands.
  - <sup>1</sup> The exact times of nautical twilight are set forth in the Nautical Almanac tables for the relevant latitude, local time and date. A copy of the algorithm for calculating these times is available from the CCAMLR Secretariat. All times, whether for ship operations or observer reporting, shall be referenced to Coordinated Universal Time (UTC).
  - <sup>2</sup> Wherever possible, when night setting, setting of lines should be completed at least three hours before sunrise (to reduce loss of bait to/catches of white-chinned petrels).

# CONSERVATION MEASURE 41-10 (2015) Limits on the exploratory fishery for *Dissostichus* spp. in Statistical Subarea 88.2 in the 2014/15 and 2015/16 seasons

Species	toothfish
Area	88.2
Season	2014/15,
	2015/16
Gear	longline

The Commission hereby adopts the following conservation measure in accordance with Conservation Measure 21-02:

- Access
  1. Fishing for *Dissostichus* spp. in Statistical Subarea 88.2 shall be limited in the 2015/16 season to the exploratory longline fishery by Australia, the Republic of Korea, New Zealand, Russia, Spain, Ukraine and the UK. The fishery in SSRUs C, D, E, F, G, H and I shall be conducted by a maximum in the season of one (1) Australian, two (2) Korean, three (3) New Zealand, three (3) Russian, two (2) Spanish, two (2) Ukrainian and two (2) UK flagged vessels using longlines only.
  - 2. The research pursuant to paragraph 4 to be conducted in SSRUs A and B shall be undertaken by four vessels (one vessel each from New Zealand, Norway, Russia and the UK) in the 2014/15 season, but will not proceed in the 2015/16 season.
- Catch limit 3. The total catch of *Dissostichus* spp. in Statistical Subarea 88.2 in each of the 2014/15 and 2015/16 seasons shall not exceed a precautionary catch limit of 619 tonnes applied as follows:

SSRU A – 0 tonnes
SSRU B – 0 tonnes
SSRUs C, D, E, F and G – 419 tonnes total only in the research blocks as defined in Annex 41-10/A
SSRU H – 200 tonnes
SSRU I – 0 tonnes.

Within SSRUs C, D, E, F and G no more than 200 tonnes shall be taken in any one research block (defined in Annex 41-10/A).

- 4. Notwithstanding the above, a discrete research catch limit of 200 tonnes (50 tonnes per vessel) is required to be set aside from the catch limit established in Conservation Measure 41-09 for the research survey in Statistical Subarea 88.2 SSRUs A and B as set out in Annex 41-10/B. This research catch limit would be required to be deducted from the total catch limit for Statistical Subarea 88.1 and would be required to be fixed and should not be modified.
- Season 5. For the purpose of the exploratory longline fishery for *Dissostichus* spp. in Statistical Subarea 88.2, the 2015/16 season is defined as the period from 1 December 2015 to 31 August 2016.

- 6. The exploratory longline fishery for *Dissostichus* spp. in Statistical Subarea 88.2 shall be carried out in accordance with the provisions of Conservation Measure 41-01, except paragraph 8.
- By-catch 7. The total by-catch in Statistical Subarea 88.2 in each of the 2014/15 and 2015/16 seasons shall not exceed a precautionary catch limit of 50 tonnes of skates and rays, and 99 tonnes of *Macrourus* spp. Within these total by-catch limits, individual limits will apply as follows:

SSRU A – 0 tonnes of any species
SSRU B – 0 tonnes of any species
SSRUs C, D, E, F, G – 50 tonnes of skates and rays, 67 tonnes of *Macrourus* spp., 100 tonnes of other species
SSRU H – 50 tonnes of skates and rays, 32 tonnes of *Macrourus* spp., 20 tonnes of other species
SSRU I – 0 tonnes of any species.

Notwithstanding the above, for the research undertaken in SSRUs A and B under paragraph 4, the by-catch limits shall be 50 tonnes of skates and rays, 32 tonnes of *Macrourus* spp., 20 tonnes of other species.

The by-catch in this fishery shall be regulated as set out in Conservation Measure 33-03.

- Mitigation 8. The exploratory longline fishery for *Dissostichus* spp. in Statistical Subarea 88.2 shall be carried out in accordance with the provisions of Conservation Measure 25-02.
  - 9. Any vessel catching a total of three (3) seabirds shall immediately change to night setting only (i.e. setting only during the hours of darkness between the times of nautical twilight<sup>1</sup>)<sup>2</sup>.
- Observers 10. Each vessel participating in the fishery shall have at least two scientific observers, one of whom shall be an observer appointed in accordance with the CCAMLR Scheme of International Scientific Observation, on board throughout all fishing activities within the fishing period.
- VMS 11. Each vessel participating in this exploratory longline fishery shall be required to operate a VMS at all times, in accordance with Conservation Measure 10-04.
- CDS 12. Each vessel participating in this exploratory longline fishery shall be required to participate in the Catch Documentation Scheme for *Dissostichus* spp., in accordance with Conservation Measure 10-05.
- Research 13. The activities in SSRUs C, D, E, F, G and H will be conducted under the two-year data collection plan<sup>3</sup>.

	14.	Each vessel participating in this exploratory fishery shall conduct fishery-based research in accordance with the Research Plan and Tagging Program described in Conservation Measure 41-01, Annex 41-01/B and Annex 41-01/C respectively. The setting of research hauls (Conservation Measure 41-01, Annex 41-01/B, paragraphs 3 and 4) is not required.
	15.	Toothfish shall be tagged at a rate of at least one fish per tonne green weight caught in SSRU H and at a rate of at least three fish per tonne green weight in each of the research blocks in SSRUs C–G. Toothfish caught during the course of the research in SSRUs A and B described in paragraph 4 shall be tagged at a rate of at least three fish per tonne green weight. Tag-overlap statistics shall be calculated separately for: SSRUs A and B combined; SSRU H; and SSRUs C, D, E, F and G combined.
Data: catch/effort	16.	For the purpose of implementing this conservation measure in the 2014/15 and 2015/16 seasons, the following shall apply:
		(i) the Daily Catch and Effort Reporting System set out in Conservation Measure 23-07;
		<ul> <li>(ii) the Monthly Fine-scale Catch and Effort Reporting System set out in Conservation Measure 23-04. Fine-scale data shall be submitted on a haul-by-haul basis.</li> </ul>
	17.	For the purpose of Conservation Measures 23-07 and 23-04, the target species is <i>Dissostichus</i> spp. and 'by-catch species' are defined as any species other than <i>Dissostichus</i> spp.
Data: biological	18.	Fine-scale biological data, as required under Conservation Measure 23-05, shall be collected and recorded. Such data shall be reported in accordance with the CCAMLR Scheme of International Scientific Observation.
Environ-	19.	Conservation Measure 26-01 applies.
mental protection	20.	Conservation Measures 22-06, 22-07 and 22-08 apply.
		<ul> <li><sup>1</sup> The exact times of nautical twilight are set forth in the Nautical Almanac tables for the relevant latitude, local time and date. A copy of the algorithm for calculating these times is available from the CCAMLR Secretariat. All times, whether for ship operations or observer reporting, shall be referenced to Coordinated Universal Time (UTC).</li> <li><sup>2</sup> Wherever possible, when night setting, setting of lines should be completed at least</li> </ul>
		three hours before sunrise (to reduce loss of bait to/catches of white-chinned petrels).
		<sup>3</sup> As set out in SC-CAMLR-XXXIII, paragraph 3.173 (2014).

#### ANNEX 41-10/A

#### **RESEARCH BLOCKS**

Research block 88.2_	1 coordinates
73°48'S	108°00'W
73°48'S	105°00'W
75°00'S	105°00'W
75°00'S	108°00'W
Research block 88.2_	2 coordinates
73°18'S	119°00'W
73°18'S	111°30'W
74°12'S	111°30'W
74°12'S	119°00'W
Research block 88.2_	_3 coordinates
72°12'S	122°00'W
70°50'S	115°00'W
71°42'S	115°00'W
73°12'S	122°00'W
Research block 88.2_	4 coordinates
72°36'S	140°00'W
72°36'S	128°00'W
74°42'S	128°00'W
74°42'S	140°00'W.

ANNEX 41-10/B

#### BACKGROUND

New Zealand, Norway, Russia and the UK will undertake a research plan using standardised longline gear to sample the toothfish populations in the northern areas (61°S–66°S) of SSRUs 882A–B. The purpose of the research as requested by the Scientific Committee (SC-CAMLR-XXXII, paragraph 3.76) is to characterise the local toothfish populations found there to better understand stock structure, movement patterns and improve estimation of population characteristics by Ross Sea spatial population models. Additional outcomes of the research relate to mapping the bathymetry of the fishable area, documenting relative abundance of *Dissostichus eleginoides* and *Dissostichus mawsoni*, tagging toothfish for biomass estimation and for stock linkage studies, and collecting information on distribution, relative abundance, and life history of by-catch species.

# **SPECIFIC OBJECTIVES**

- 1. To utilise the expertise and experience of crew aboard Member vessels to explore, locate fishable habitat and sample toothfish in the northern region of SSRUs 882A–B.
- 2. To collect information on bathymetry in the northern region of SSRUs 882A–B to characterise the spatial extent of fishable habitat.
- 3. To document the spatial distribution of toothfish species in the northern area of SSRUs 882A–B, thus providing catch and biological observations to test and improve the functionality of spatial population models (SPMs) of the Ross Sea region.
- 4. To tag toothfish and collect biological samples to further understand toothfish movement, migration, spawning and stock linkages within Statistical Area 88.

# SCIENTIFIC COMMITTEE ADVICE

SC-CAMLR-XXXIII, paragraph 3.221: The Scientific Committee recommended the bathymetry mapping and survey go ahead as an effort-limited 'prospecting' phase research design with a maximum of 6 900 hooks per set and 17 250 hooks per cluster of stations, a minimum cluster separation of 10 n miles and a total effort limit of 244 950 hooks set per vessel and a tagging rate of 3 fish per tonne of catch. The Scientific Committee agreed that an upper catch limit of 50 tonnes per vessel deducted from the catch limit from the Ross Sea region was appropriate for the scope of the research and recommended that the Commission consider appropriate options to account for the survey catches, noting that a proposal for this purpose was submitted by New Zealand (SC-CAMLR-XXXIII/09).

#### **RESEARCH LOCATIONS**

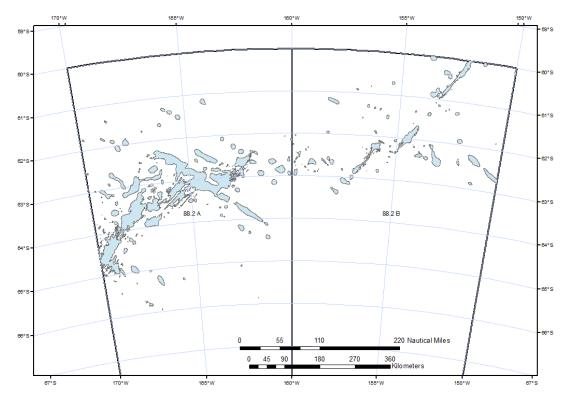


Figure 1: Polygons indicating the areas where depth may be less than 2 500 m in the northern regions of SSRUs 882A–B based on GEBCO (2008) data.

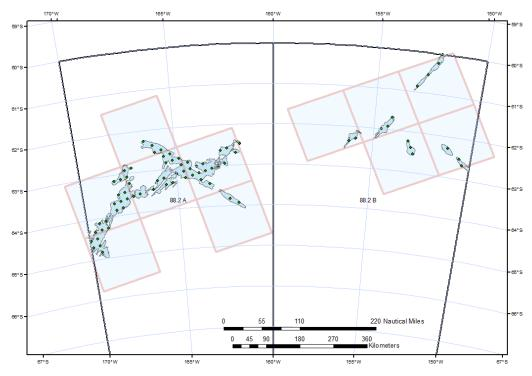


Figure 2: The six largest features in SSRU 882A and five largest areas in SSRU 882B with depth shallower than 2 500 m based on GEBCO bathymetry, and an 18 520 m (10 n miles) grid of points to show spatial scale. Rectangular polygons indicate the research blocks, each approximately 23 500 km<sup>2</sup> (153 km × 153 km).

#### VESSELS

Table 1:Four vessels will participate in the first year of the survey: one vessel per Member, selected from the<br/>following five vessels that have notified to fish in Statistical Subarea 88.2.

Member	New Zealand	New Zealand	United Kingdom	Norway	Russia
Vessel name	San Aspiring	Janas	Argos Froyanes	Seljevær	Mys Marii
Vessel owner	Sanford Ltd	Talleys Group Ltd.	Froyanes AS	Stadt Havfiske AS	LLC 'Transit DV
Vessel type	Commercial	Commercial	Commercial	Commercial	Commercial
Port of registration	Auckland, New Zealand	Nelson, New Zealand	Jamestown, St Helena Island	Måløy, Norway	Sovetskaya Gavan, Russia
Registration number	900522	63634	708451	SF-35-S	SG-0165
Radio call sign	ZMGO	ZMTW	ZHHL	LKYA	UIBA
Overall length (m)	51.2	46.5	52.6	54.6	54.6
Overall tonnage (t)	1 508	1 079	1 352	1 155	743
Positioning equipment	GPS (4 units)	GPS	GPS	JRC GPS	ARGOS MARGE V2
Fishing capacity	20 000 hooks/ day	20 000 hooks/ day	30 000 hooks/ day	30 000 hooks/ day	20 000 hooks/ day
Fishing processing and storage capacity	30 tonnes/day; 250 tonnes	25 tonnes/day; 250 tonnes	20 tonnes/day; 385 tonnes	20 tonnes/day; 320 tonnes	20 tonnes/day, 493 tonnes
Echosounder model	Simrad ES-60	Simrad ES-60	Simrad ES-60/ JMC V-108 A	Simrad ES-70	Furuno FCV-1500 (2 units)
Echosounder frequency	38 kHz	38 kHz	38 kHz	38 kHz	28 and 50 kHz

#### CONSERVATION MEASURE 41-11 (2015) Limits on the exploratory fishery for *Dissostichus* spp. in Statistical Division 58.4.1 in the 2015/16 season

Species	toothfish
Area	58.4.1
Season	2015/16
Gear	longline

The Commission hereby adopts the following conservation measure in accordance with Conservation Measure 21-02 and notes that this measure would be for one year and that data arising from these activities would be reviewed by the Scientific Committee:

- Access 1. Fishing for *Dissostichus* spp. in Statistical Division 58.4.1 shall be limited to the exploratory longline fishery by Australia, France, Japan, Republic of Korea and Spain. The fishery shall be conducted by one (1) Australian, one (1) French, one (1) Japanese, one (1) Korean and one (1) Spanish flagged vessel using longlines only.
  - 2. This fishery shall be subject to the conditions in Conservation Measure 41-01, Annex 41-01/B. Australia, France, Japan and the Republic of Korea shall conduct research fishing in the research blocks defined in Annex 41-11/A, and Spain shall conduct depletion experiments in SSRUs C, D, G and H.

Catch limit 3. The total catch of *Dissostichus* spp. in Statistical Division 58.4.1 in the 2015/16 season shall not exceed a precautionary catch limit of 660 tonnes applied as follows:

- Season 4. For the purpose of the exploratory longline fishery for *Dissostichus* spp. in Statistical Division 58.4.1, the 2015/16 season is defined as the period from 1 December 2015 to 30 November 2016.
- Fishing 5. The exploratory longline fishery for *Dissostichus* spp. in Statistical Division 58.4.1 shall be carried out in accordance with the provisions of Conservation Measure 41-01, except paragraph 6.
- By-catch 6. The by-catch in this fishery shall be regulated as set out in Conservation Measure 33-03.
- Mitigation 7. The exploratory longline fishery for *Dissostichus* spp. in Statistical Division 58.4.1 shall be carried out in accordance with the provisions of Conservation Measure 25-02.
  - 8. Any vessel catching a total of three (3) seabirds shall immediately change to night setting only (i.e. setting only during the hours of darkness between the times of nautical twilight<sup>4</sup>)<sup>5</sup>.
- Observers 9. Each vessel participating in the fishery shall have at least two scientific observers, one of whom shall be an observer appointed in accordance with the CCAMLR Scheme of International Scientific Observation, on board throughout all fishing activities within the fishing period.
- Research 10. Each vessel participating in this exploratory fishery shall conduct fishery-based research in accordance with the Research Plan and Tagging Program described in Conservation Measure 41-01, Annex 41-01/B and Annex 41-01/C respectively.
  - 11. Toothfish shall be tagged at a rate of at least five fish per tonne green weight caught.
- Data:12.For the purpose of implementing this conservation measure in the 2015/16catch/effortseason, the following shall apply:
  - (i) the Daily Catch and Effort Reporting System set out in Conservation Measure 23-07;

- (ii) the Monthly Fine-scale Catch and Effort Reporting System set out in Conservation Measure 23-04. Fine-scale data shall be submitted on a haul-by-haul basis;
  - (iii) fishing vessels undertaking research in accordance with Conservation Measure 24-01 shall report data in accordance with the requirements (i) to (ii) above.
- 13. For the purpose of Conservation Measures 23-07 and 23-04, the target species is *Dissostichus* spp. and 'by-catch species' are defined as any species other than *Dissostichus* spp.

Data:14.Fine-scale biological data, as required under Conservation Measure 23-05,<br/>shall be collected and recorded. Such data shall be reported in accordance<br/>with the CCAMLR Scheme of International Scientific Observation.

Environmental

protection

15.

16. There shall be no offal<sup>6</sup> discharge in this fishery.

Conservation Measure 26-01 applies.

- 17. Conservation Measures 22-06, 22-07, 22-08 and 22-09 apply.
  - <sup>1</sup> Includes a catch limit of 42 tonnes to permit Spain to undertake a depletion experiment in 2015/16.
  - <sup>2</sup> Includes a catch limit of 40 tonnes to permit Australia to undertake a stratified survey in 2015/16.
  - <sup>3</sup> Includes a catch limit of 50 tonnes to permit Australia to undertake a stratified survey in 2015/16.
  - <sup>4</sup> The exact times of nautical twilight are set forth in the Nautical Almanac tables for the relevant latitude, local time and date. A copy of the algorithm for calculating these times is available from the CCAMLR Secretariat. All times, whether for ship operations or observer reporting, shall be referenced to Coordinated Universal Time (UTC).
  - <sup>5</sup> Wherever possible, when night setting, setting of lines should be completed at least three hours before sunrise (to reduce loss of bait to/catches of white-chinned petrels).
  - <sup>6</sup> 'Offal' is defined as bait and by-products from the processing of fish and other organisms, including parts or sections of fish or organisms which are by-products of processing.

ANNEX 41-11/A

#### **RESEARCH BLOCKS**

Research block 58.4.	.1_1 coordinates
64°30'S	90°00'E
66°00'S	90°00'E
66°00'S	94°00'E
65°30'S	94°00'E
65°30'S	95°00'E
64°00'S	95°00'E
64°00'S	92°00'E
64°30'S	92°00'E

Research DIOCK 38 4 1 Z	coordinates
62°30'S	96°00'E
64°00'S	96°00'E
64°00'S	97°00'E
65°00'S	97°00'E
65°00'S	100°00'E
62°30'S	100°00'E
02 50 5	100 00 E
Research block 58.4.1 3	coordinates
64°00'S	112°00'E
66°00'S	112°00'E
66°00'S	115°00'E
64°00'S	115°00'E
Research block 58.4.1 4	coordinates
64°30'S	118°00'E
66°00'S	118°00'E
	110 UUE
6600010	120000/E
66°00'S	120°00'E
66°00'S 64°30'S	120°00'E 120°00'E
64°30'S	120°00'E
	120°00'E coordinates
64°30'S Research block 58.4.1_5 64°30'S	120°00'E coordinates 137°00'E
64°30'S Research block 58.4.1_5	120°00'E coordinates
64°30'S Research block 58.4.1_5 64°30'S 66°00'S 66°00'S	120°00'E coordinates 137°00'E 137°00'E 138°00'E
64°30'S Research block 58.4.1_5 64°30'S 66°00'S 66°00'S 66°00'S 66°30'S	120°00'E coordinates 137°00'E 137°00'E 138°00'E 138°00'E
64°30'S Research block 58.4.1_5 64°30'S 66°00'S 66°00'S	120°00'E coordinates 137°00'E 137°00'E 138°00'E

CONSERVATION MEASURE 42-01 (2015)
Limits on the fishery for Champsocephalus gunnari
in Statistical Subarea 48.3 in the 2015/16 and 2016/17 seasons

Species	icefish
Area	48.3
Season	2015/16,
	2016/17
Gear	trawl

The Commission hereby adopts the following conservation measure in accordance with Conservation Measure 31-01:

- Access 1. The fishery for *Champsocephalus gunnari* in Statistical Subarea 48.3 shall be conducted by vessels using trawls only. The use of bottom trawls in the directed fishery for *Champsocephalus gunnari* in Statistical Subarea 48.3 is prohibited.
  - 2. Fishing for *Champsocephalus gunnari* shall be prohibited within 12 n miles of the coast of South Georgia during the period 1 March to 31 May.

- 42-01
- Catch limit 3. The total catch of *Champsocephalus gunnari* in Statistical Subarea 48.3 in the 2015/16 season shall be limited to 3 461 tonnes and in the 2016/17 season shall be limited to 2 074 tonnes.
  - 4. Where any haul contains more than 100 kg of *Champsocephalus gunnari*, and more than 10% of *Champsocephalus gunnari* by number are smaller than 240 mm total length, the fishing vessel shall move to another fishing location at least 5 n miles distant<sup>1</sup>. The fishing vessel shall not return to any point within 5 n miles of the location where the catch of small *Champsocephalus gunnari* exceeded 10% for a period of at least five days<sup>2</sup>. The location where the catch of small *Champsocephalus gunnari* exceeded 10% is defined as the path followed by the fishing vessel from the point at which the fishing gear was first deployed from the fishing vessel.
- Season 5. For the purpose of the trawl fishery for *Champsocephalus gunnari* in Statistical Subarea 48.3, the 2015/16 and 2016/17 seasons are defined as the period from 1 December to 30 November in each season, or until the catch limit is reached, whichever is sooner.
- By-catch 6. The by-catch in this fishery shall be regulated as set out in Conservation Measure 33-01. If, in the course of the directed fishery for *Champsocephalus gunnari*, the by-catch in any one haul of any of the species named in Conservation Measure 33-01 is greater than 100 kg and exceeds 5% of the total catch of all fish by weight, or is equal to, or greater than, 2 tonnes, then the fishing vessel shall move to another location at least 5 n miles distant<sup>1</sup>. The fishing vessel shall not return to any point within 5 n miles of the location where the by-catch of species named in Conservation Measure 33-01 exceeded 5% for a period of at least five days<sup>2</sup>. The location where the by-catch exceeded 5% is defined as the path followed by the fishing vessel from the point at which the fishing gear was first deployed from the fishing vessel.
- Mitigation 7. The operation of this fishery shall be carried out in accordance with Conservation Measure 25-03 so as to minimise the incidental mortality of seabirds in the course of the fishery. Vessels shall use net binding<sup>3</sup> and consider adding weight to the codend to reduce seabird captures during shooting operations.
  - 8. Should any vessel catch a total of 20 seabirds, it shall cease fishing and shall be excluded from further participation in the fishery in the 2015/16 and 2016/17 seasons.
- Observers 9. Each vessel participating in this fishery shall have at least one scientific observer appointed in accordance with the CCAMLR Scheme of International Scientific Observation and, where possible, one additional scientific observer, on board throughout all fishing activities within the fishing period.

Data:10.For the purpose of implementing this conservation measure in the<br/>2015/16 and 2016/17 seasons, the following shall apply:

- (i) the Five-day Catch and Effort Reporting System set out in Conservation Measure 23-01;
- (ii) the Monthly Fine-scale Catch and Effort Reporting System set out in Conservation Measure 23-04. Fine-scale data shall be submitted on a haul-by-haul basis.
- 11. For the purpose of Conservation Measures 23-01 and 23-04, the target species is *Champsocephalus gunnari* and 'by-catch species' are defined as any species other than *Champsocephalus gunnari*.

Data: 12. Fine-scale biological data, as required under Conservation biological Measure 23-05, shall be collected and recorded. Such data shall be reported in accordance with the CCAMLR Scheme of International Scientific Observation.

Environ- 13. Conservation Measure 26-01 applies.

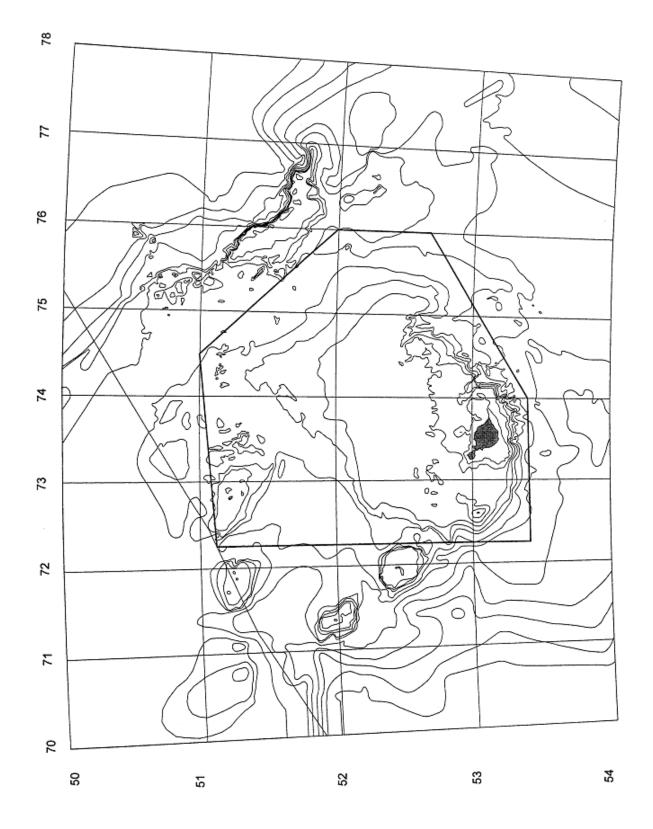
mental protection

- <sup>1</sup> This provision concerning the minimum distance separating fishing locations is adopted pending the adoption of a more appropriate definition of a fishing location by the Commission.
- <sup>2</sup> The specified period is adopted in accordance with the reporting period specified in Conservation Measure 23-01, pending the adoption of a more appropriate period by the Commission.
- <sup>3</sup> The following guidelines are provided to assist in the uptake of best-practice mitigation measures:
  - (i) When the net is on the deck, prior to shooting, the application of 3-ply sisal string (which typically has a breaking strength of around 110 kg), or a similar organic/biodegradable material, at intervals of 5 m or less prevents the net from spreading and lofting at the surface. Net binding should be applied to mesh ranging from 120 to 800 mm. These mesh sizes have been shown to cause the majority of entanglements of white-chinned petrels and black-browed albatrosses, which are the species most vulnerable to this form of mortality in Statistical Subarea 48.3.
  - (ii) When applying the 'string', tie an end to the net to prevent the string from slipping down the net and ensure that it can be removed when the net is hauled.
  - (iii) Since 2003, weights of 200–1 250 kg have been added to the codend, belly, mouth and groundrope of the net to increase the sink rate and increase the angle of the net's ascent during hauling, thus minimising surface net time. Evidence suggests that this has been effective in reducing bird entanglements during the haul. Vessels are encouraged to further experiment with appropriate net weighting.
  - (iv) Net cleaning should be used in conjunction with added weight and net binding to reduce seabird captures during shooting operations.
  - (v) Other additional steps should be taken to minimise the time that the net is on the water's surface during shooting and hauling.

CONSERVATION MEASURE 42-02 (2015)	Species	icefish
Limits on the fishery for Champsocephalus gunnari	Area	58.5.2
in Statistical Division 58.5.2 in the 2015/16 season	Season	2015/16
III Statistical Division 50.5.2 In the 2015/10 season	Gear	trawl

- Access 1. The fishery for *Champsocephalus gunnari* in Statistical Division 58.5.2 shall be conducted by vessels using trawls only.
  - 2. For the purpose of this fishery for *Champsocephalus gunnari*, the area open to the fishery is defined as that portion of Statistical Division 58.5.2 that lies within the area enclosed by a line:
    - starting at the point where the meridian of longitude 72°15'E intersects the Australia–France Maritime Delimitation Agreement Boundary then south along the meridian to its intersection with the parallel of latitude 53°25'S;
    - (ii) then east along that parallel to its intersection with the meridian of longitude 74°E;
    - (iii) then northeasterly along the geodesic to the intersection of the parallel of latitude 52°40'S and the meridian of longitude 76°E;
    - (iv) then north along the meridian to its intersection with the parallel of latitude 52°S;
    - (v) then northwesterly along the geodesic to the intersection of the parallel of latitude 51°S with the meridian of longitude 74°30'E;
    - (vi) then southwesterly along the geodesic to the point of commencement.
  - 3. A chart illustrating the above definition is appended to this conservation measure (Annex 42-02/A). Areas in Statistical Division 58.5.2 outside that defined above shall be closed to directed fishing for *Champsocephalus gunnari*.
- Catch limit 4. The total catch of *Champsocephalus gunnari* in Statistical Division 58.5.2 in the 2015/16 season shall be limited to 482 tonnes.
  - 5. Where any haul contains more than 100 kg of *Champsocephalus gunnari*, and more than 10% of *Champsocephalus gunnari* by number are smaller than the specified minimum legal total length, the fishing vessel shall move to another fishing location at least 5 n miles distant<sup>1</sup>. The fishing vessel shall not return to any point within 5 n miles of the location where the catch of small *Champsocephalus gunnari* exceeded 10% for a period of at least five days<sup>2</sup>. The location where the catch of small *Champsocephalus gunnari* exceeded 10% is defined as the path followed by the fishing vessel from the point at which the fishing gear was first deployed from the fishing vessel. The minimum legal total length shall be 240 mm.

Season	6.	For the purpose of the trawl fishery for <i>Champsocephalus gunnari</i> in Statistical Division 58.5.2, the 2015/16 season is defined as the period from 1 December 2015 to 30 November 2016, or until the catch limit is reached, whichever is sooner.
By-catch	7.	Fishing shall cease if the by-catch of any species reaches its by-catch limit as set out in Conservation Measure 33-02.
Mitigation	8.	The operation of this fishery shall be carried out in accordance with Conservation Measure 25-03 so as to minimise the incidental mortality of seabirds in the course of fishing.
Observers	9.	Each vessel participating in this fishery shall have at least one scientific observer, and may include one appointed in accordance with the CCAMLR Scheme of International Scientific Observation, on board throughout all fishing activities within the fishing period.
Data: catch/effort	10.	For the purpose of implementing this conservation measure in the 2015/16 season, the following shall apply:
		(i) the Ten-day Catch and Effort Reporting System set out in Annex 42-02/B;
		<ul> <li>(ii) the Monthly Fine-scale Catch and Effort Reporting System set out in Annex 42-02/B. Fine-scale data shall be submitted on a haul-by- haul basis.</li> </ul>
	11.	For the purpose of Annex 42-02/B, the target species is <i>Champsocephalus</i> gunnari and 'by-catch species' are defined as any species other than <i>Champsocephalus</i> gunnari.
Data: biological	12.	Fine-scale biological data, as required under Annex 42-02/B, shall be collected and recorded. Such data shall be reported in accordance with the CCAMLR Scheme of International Scientific Observation.
Environ- mental protection	13.	<ul> <li>Conservation Measure 26-01 applies.</li> <li><sup>1</sup> This provision concerning the minimum distance separating fishing locations is adopted pending the adoption of a more appropriate definition of a fishing location by the Commission.</li> <li><sup>2</sup> The specified period is adopted in accordance with the reporting period specified in Conservation Measure 23-01, pending the adoption of a more appropriate period by the Commission.</li> </ul>



# CHART OF THE HEARD ISLAND PLATEAU

#### DATA REPORTING SYSTEM

A ten-day catch and effort reporting system shall be implemented:

- (i) for the purpose of implementing this system, the calendar month shall be divided into three reporting periods, viz: day 1 to day 10, day 11 to day 20 and day 21 to the last day of the month. The reporting periods are hereafter referred to as periods A, B and C;
- (ii) at the end of each reporting period, each Contracting Party participating in the fishery shall obtain from each of its vessels information on total catch and total days and hours fished for that period and shall, by electronic transmission, transmit the aggregated catch and days and hours fished for its vessels so as to reach the Executive Secretary no later than the end of the next reporting period;
- (iii) a report must be submitted by every Contracting Party taking part in the fishery for each reporting period for the duration of the fishery, even if no catches are taken;
- (iv) the catch of *Champsocephalus gunnari* and of all by-catch species must be reported;
- (v) such reports shall specify the month and reporting period (A, B and C) to which each report refers;
- (vi) immediately after the deadline has passed for receipt of the reports for each period, the Executive Secretary shall notify all Contracting Parties engaged in fishing activities in the division of the total catch taken during the reporting period and the total aggregate catch for the season to date;
- (vii) at the end of every three reporting periods, the Executive Secretary shall inform all Contracting Parties of the total catch taken during the three most recent reporting periods and the total aggregate catch for the season to date.

A fine-scale catch, effort and biological data reporting system shall be implemented:

- (i) the scientific observer(s) on board each vessel shall collect the data required to complete the CCAMLR fine-scale catch and effort data form C1, latest version. These data shall be submitted to the CCAMLR Secretariat not later than one month after the vessel returns to port;
- (ii) the catch of *Champsocephalus gunnari* and of all by-catch species must be reported;

- (iii) the numbers of seabirds and marine mammals of each species caught and released or killed must be reported;
- (iv) the scientific observer(s) on board each vessel shall collect data on the length composition from representative samples of *Champsocephalus gunnari* and by-catch species:
  - (a) length measurements shall be to the nearest centimetre below;
  - (b) representative samples of length composition shall be taken from each fine-scale grid rectangle (0.5° latitude by 1° longitude) fished in each calendar month;
- (v) the above data shall be submitted to the CCAMLR Secretariat not later than one month after the vessel returns to port.

CONSERVATION MEASURE 51-01 (2010) Precautionary catch limitations on <i>Euphausia superba</i> in Statistical Subareas 48.1, 48.2, 48.3 and 48.4	Species Area	krill 48.1, 48.2, 48.3, 48.4
iii Stausultai Suvai tas 40.1, 40.2, 40.3 aliu 40.4	Season	all
	Gear	all

The Commission,

Noting that it has agreed (CCAMLR-XIX, paragraph 10.11) that the krill catches in Statistical Subareas 48.1, 48.2, 48.3 and 48.4 shall not exceed a set level, defined herein as a trigger level, until a procedure for division of the overall catch limit into smaller management units has been established, and that the Scientific Committee has been directed to provide advice on such a subdivision,

Recognising that the Scientific Committee agreed a trigger level of 620 000 tonnes,

adopts the following measure in accordance with Article IX of its Convention:

Access	1.	The fishery for <i>Euphausia superba</i> in Statistical Subareas 48.1, 48.2, 48.3 and 48.4 shall be conducted by vessels using fishing methods listed in Conservation Measure 21-03, Annex A only.
Catch limit	2.	The total combined catch of <i>Euphausia superba</i> in Statistical Subareas 48.1, 48.2, 48.3 and 48.4 shall be limited to 5.61 million tonnes in any fishing season.
Trigger level	3.	Until the Commission has defined an allocation of this total catch limit between smaller management units <sup>1</sup> , based on the advice from the Scientific Committee, the total combined catch in Statistical Subareas 48.1, 48.2, 48.3 and 48.4 shall be further limited to 620 000 tonnes in any fishing season.
	4.	This measure shall be kept under review by the Commission, taking into account the advice of the Scientific Committee.

Season	5.	A fishing season begins on 1 December and finishes on 30 November of the following year.
Mitigation	6.	The operation of this fishery shall be carried out in accordance with Conservation Measure 25-03 so as to minimise the incidental mortality of seabirds in the course of fishing.
	7.	The use of marine mammal exclusion devices on trawls is mandatory.
Data	8.	For the purpose of implementing this conservation measure, the data requirements set out in Conservation Measure 23-06 shall apply.
Environ- mental	9.	Conservation Measure 26-01 applies.
protection		<sup>1</sup> Defined in CCAMLR-XXI, paragraph 4.5.

CONSERVATION MEASURE 51-02 (2008)	Species	krill
Precautionary catch limitation on <i>Euphausia superba</i>	Area	58.4.1
in Statistical Division 58.4.1	Season	all
III Statistical Division 50.4.1	Gear	trawl

- Access 1. The fishery for *Euphausia superba* in Statistical Division 58.4.1 shall be conducted by vessels using fishing methods listed in Conservation Measure 21-03, Annex A only.
- Catch limit 2. The total catch of *Euphausia superba* in Statistical Division 58.4.1 shall be limited to 440 000 tonnes in any fishing season.
  - 3. The total catch shall be further subdivided into two subdivisions within Statistical Division 58.4.1 as follows: west of 115°E, 277 000 tonnes; and east of 115°E, 163 000 tonnes.
  - 4. This measure shall be kept under review by the Commission, taking into account the advice of the Scientific Committee.
- Season 5. A fishing season begins on 1 December and finishes on 30 November the following year.
- Mitigation 6. The operation of this fishery shall be carried out in accordance with Conservation Measure 25-03 so as to minimise the incidental mortality of seabirds in the course of fishing.
  - 7. The use of marine mammal exclusion devices on trawls is mandatory.
- Data 8. For the purposes of implementing this conservation measure, the data requirements set out in Conservation Measure 23-06 shall apply.

Environ- 9. Conservation Measure 26-01 applies. mental protection

CONSERVATION MEASURE 51-03 (2008)	
Precautionary catch limitation on Euphausia superba	
in Statistical Division 58.4.2	

Species	krill
Area	58.4.2
Season	all
Gear	trawl

- Access 1. The fishery for *Euphausia superba* in Statistical Division 58.4.2 shall be conducted by vessels using fishing methods listed in Conservation Measure 21-03, Annex A only.
- Catch limit 2. The total catch of *Euphausia superba* in Statistical Division 58.4.2 shall be limited to 2.645 million tonnes in any fishing season.
  - 3. The total catch limit shall be further subdivided into two subdivisions within Statistical Division 58.4.2 as follows: west of 55°E, 1.448 million tonnes; and east of 55°E, 1.080 million tonnes.
- Trigger4.Until the Commission has defined an allocation of this total catch limit<br/>between smaller management units, as the Scientific Committee may<br/>advise, the total catch in Division 58.4.2 shall be limited to<br/>260 000 tonnes west of 55°E and 192 000 tonnes east of 55°E in any<br/>fishing season.
  - 5. This measure shall be kept under review by the Commission, taking into account the advice of the Scientific Committee.
- Season 6. A fishing season begins on 1 December and finishes on 30 November of the following year.
- Mitigation 7. The operation of this fishery shall be carried out in accordance with Conservation Measure 25-03 so as to minimise the incidental mortality of seabirds in the course of fishing.
  - 8. The use of marine mammal exclusion devices on trawls is mandatory.
- Observers 9. Each vessel participating in the fishery shall have at least one scientific observer in accordance with the CCAMLR Scheme of International Scientific Observation or a domestic scientific observer fulfilling the requests in the scheme, and where possible one additional scientific observer, on board throughout all fishing activities within the fishing period<sup>2</sup>.
- Data 10. For the purposes of implementing this conservation measure, the data requirements set out in Conservation Measure 23-06 shall apply.

Environ-	11.	Conservation Measure 26-01 applies.
mental		
protection		
		$^{-1}$ A trigger level is a set level that the catch

- <sup>1</sup> A trigger level is a set level that the catch shall not exceed until a procedure for the division of the overall catch limit into smaller management units, upon which the Scientific Committee has been directed to provide advice, has been established.
- <sup>2</sup> Bearing in mind the limited ecological information from research and fisheries observers in Statistical Division 58.4.2 compared to Statistical Area 48, the Commission recognised the need to collect scientific data from the fishery. This paragraph applies only to the krill fishery in Statistical Division 58.4.2 and shall be revised depending on the advice of the Scientific Committee on a systematic scheme for scientific observation in the krill fishery or reviewed within three years, whichever comes earlier.

### **CONSERVATION MEASURE 51-04 (2015)** General measure for exploratory fisheries for *Euphausia superba* in the Convention Area in the 2015/16 season

Species	krill
Area	various
Season	2015/16
Gear	various

The Commission hereby adopts the following conservation measure:

- 1. This conservation measure applies to exploratory fisheries for Antarctic krill (*Euphausia superba*), except for such fisheries where the Commission has given specific exemptions, and only to the extent of those exemptions.
- 2. Fishing in any statistical subarea or division shall cease when the reported catch reaches the specified catch limit<sup>1</sup> and that subarea or division shall be closed to fishing for the remainder of the season. No more than 75% of the catch limit shall be taken within 60 n miles of known breeding colonies of land-based krill-dependent predators.
- 3. In order to give effect to paragraph 2 above:
  - (i) the precise geographic position of a trawl haul will be determined by the midpoint of the path between the start point and end point of the haul for the purposes of catch and effort reporting;
  - (ii) for the purposes of this conservation measure, fishing is defined as any time that fishing gear, conventional trawls, pumped codends and continuous pumping gear are in the water;
  - (iii) the Secretariat shall notify Contracting Parties participating in these fisheries when the total catch of *Euphausia superba* combined in any statistical subarea or division is likely to reach the specified catch limit, and of the closure of that subarea or division when that limit is reached<sup>2</sup>. No part of a trawl path may lie within a closed subarea or division.
- 4. The total green weight of krill caught and lost shall be reported.
- 5. Each vessel participating in the exploratory fisheries for krill during the 2015/16 season shall have one observer appointed in accordance with the CCAMLR Scheme of International Scientific Observation and, where possible, one additional scientific observer, on board throughout all fishing activities within the fishing season.

- 6. The Data Collection Plan (Annex 51-04/A) and Research Plan (Annex 51-04/B) shall be implemented. Data collected pursuant to the Data Collection and Research Plans for the period up to 1 May 2016 shall be reported to CCAMLR by 1 June 2016 so that the data will be available to the meeting of the Working Group on Ecosystem Monitoring and Management (WG-EMM) in 2016. Such data taken after 1 June 2016 shall be reported to CCAMLR not later than three months after the closure of the fishery, but, where possible, submitted in time for the consideration of the Scientific Committee.
- 7. Contracting Parties choosing not to participate in the fishery prior to the commencement of the fishery shall inform CCAMLR of changes in their plans no later than one month before the start of the fishery. If, for whatever reason, Contracting Parties are unable to participate in the fishery, they shall inform CCAMLR no later than one week after finding that they cannot participate. The Secretariat will inform all Contracting Parties immediately after such notification is received.
  - <sup>1</sup> Unless otherwise specified, the catch limit for krill shall be 15 000 tonnes in any statistical subarea or division.
  - <sup>2</sup> The closure of fisheries is governed by Conservation Measure 31-02.

ANNEX 51-04/A

## DATA COLLECTION PLANS FOR EXPLORATORY KRILL FISHERIES

- 1. During normal fishing operations, all vessels will comply with the Ten-day Catch and Effort Reporting System (Conservation Measure 23-02) and the Monthly Fine-scale Catch, Effort and Biological Data Reporting Systems (Conservation Measures 23-04 and 23-05), including requirements for the provision of haul-by-haul data.
- 2. During normal fishing operations, all data required by the CCAMLR *Scientific Observers Manual* for krill fisheries will be collected.
- 3. Detailed information on the configuration of every commercial trawl used during normal fishing operations and every research net used during required research operations will be reported to CCAMLR in accordance with Conservation Measure 21-03, Annex 21-03/A, no later than one month after the conclusion of each fishing trip.
- 4. Data collected from research net hauls shall include:
  - (i) the start and end positions and times of the haul;
  - (ii) the date on which the haul was conducted;
  - (iii) characteristics of the haul such as tow speed, the maximum amount of wire payed out during a tow, the average wire angle during the tow, and calibrated flow-meter values that can be used to provide accurate measures of volume filtered;
  - (iv) an estimate of the total catch (in numbers or weight) of krill; and

- (v) a random sample of up to 200 krill or the entire catch, whichever is less, to be taken from the haul by the observer the length, sex and maturity stage should be measured and recorded for all krill according to protocols in the CCAMLR *Scientific Observers Manual*.
- 5. At a minimum, data collected from acoustic transects shall:
  - (i) as far as possible, be recorded following protocols specified for the CCAMLR-2000 Survey;
  - (ii) be linked to position data recorded from a GPS;
  - (iii) be continuously recorded and then electronically archived every five days or whenever the vessel moves between exploratory units, whichever occurs most frequently.
- 6. Data collected during research operations conducted by fishing vessels shall be reported to CCAMLR no later than one month after the conclusion of each fishing trip.
- 7. Data collected by Contracting Parties conducting fishery-independent research operations shall, as applicable, be submitted to CCAMLR following guidelines for the submission of CEMP data and data collected during the CCAMLR-2000 Survey. These data shall be submitted in sufficient time to be considered by the next meeting of the Working Group on Ecosystem Monitoring and Management (WG-EMM).

ANNEX 51-04/B

# **RESEARCH PLANS FOR EXPLORATORY KRILL FISHERIES**

- 1. Activities under this Research Plan shall not be exempted from any conservation measure in force.
- 2. This plan applies to all subareas or divisions.
- 3. A schematic representation of the plans described herein is provided in Figure 1.
- 4. Contracting Parties intending to conduct exploratory krill fisheries shall choose one of the following four Research and Data Collection Plans and advise CCAMLR of their choice at least one month prior to initiating any fishing activities:
  - (i) predator monitoring;
  - (ii) a research survey conducted from a scientific vessel;
  - (iii) acoustic transects by fishing vessels; or
  - (iv) research trawls by fishing vessels.
- 5. Where a Contracting Party's vessel collaborates with a research institute to conduct the research plan, the Contracting Party shall identify the collaborating institute.
- 6. In cases where Contracting Parties select plan (i), predator monitoring, from the list in paragraph 4 above, those Parties shall, as far as possible, follow CEMP Standard

Methods. Monitoring shall be conducted for a period of time sufficient both to cover the entire breeding period of land-based predators and to cover the duration of any exploratory fishing that occurs during their breeding season.

- 7. In cases where Contracting Parties select plan (ii), a research survey conducted from a scientific vessel, from the list in paragraph 4 above, Contracting Parties shall, as far as possible, follow all data collection and analysis protocols specified for the CCAMLR-2000 Survey.
- 8. In cases where Contracting Parties select plans (iii), acoustic transects by fishing vessels, or (iv), research trawls by fishing vessels, from the list in paragraph 4 above, vessels participating in exploratory krill fisheries may carry out the research plan either before (preferred option) or after normal exploratory fishing operations. The research requirements must be completed within a fishing season.
- 9. For the purposes of this conservation measure, exploratory units are defined as areas of 1° latitude by 1° longitude size, and the vertices of these units shall occur at integer points of latitude and longitude within statistical subareas or divisions.
- 10. If the vessel undertakes plan (iii), acoustic transects by fishing vessels, or plan (iv), research trawls by fishing vessels, before normal exploratory fishing operations, then the research plan shall be conducted as follows:
  - (i) undertake a research plan for the exploratory units based on the area where it intends to fish;
  - (ii) during normal exploratory fishing operations, vessels can choose to fish in any exploratory unit;
  - (iii) complete additional research operations so that the number of exploratory units in which research operations are conducted by the end of fishing is greater than, or equal to, the catch obtained during normal fishing operations divided by 2 000 tonnes;
  - (iv) carry out its work so that exploratory units in which research operations are conducted surround and include the units where normal fishing operations are conducted.
- 11. If the vessel undertakes plan (iii), acoustic transects by fishing vessels, or plan (iv), research trawls by fishing vessels, after normal exploratory fishing operations, then the research plan shall be conducted as follows:
  - during normal exploratory fishing operations, vessels can choose to fish in any exploratory unit, however, one set of acoustic transects or one set of research hauls must be conducted in each exploratory unit visited during normal fishing operations;
  - (ii) upon completion (either voluntarily or if the catch limit has been reached) of normal exploratory fishing operations, the vessel will transit to the nearest previously unvisited exploratory unit and begin research operations;

- (iii) the vessel will determine how many previously unvisited exploratory units must be surveyed during research operations by dividing the catch obtained during normal exploratory fishing operations by 2 000 tonnes and rounding that number to the nearest integer;
- (iv) the vessel will then select a number of exploratory units equal to the number of units determined by the calculation in item 11(ii) above and conduct one set of acoustic transects or one set of research hauls in each of these units;
- (v) exploratory units visited during research operations must not have been visited during normal exploratory fishing operations;
- (vi) the survey will be conducted in a way that ensures the exploratory units visited during research operations will surround the units in which normal exploratory fishing operations previously occurred.
- 12. Research hauls shall be conducted with nekton trawls commonly used in scientific research (e.g. IKMT or RMT type nets) that have 4–5 mm mesh, including the codend. Every research haul shall be a randomly located oblique haul made to a depth of 200 m or 25 m above the bottom (whichever is less) with a duration of 0.5 h. A set of research hauls is defined as three research hauls separated by a minimum of 10 n miles.
- 13. Acoustic transects shall be conducted using a scientific-quality echosounder collecting information at a minimum frequency of 38 kHz with a minimum observing depth of 200 m. The echosounder should be calibrated prior to the vessel leaving port and, to the extent possible, on the actual fishing ground, and calibration data shall be reported with research transect data. If a vessel is unable to calibrate its echosounder on the fishing grounds:
  - (i) acoustic transects comparable with transects visited in previous fishing seasons should be conducted on subsequent visits;
  - (ii) vessels undertaking continuous trawling should attempt to match some acoustic observations with respective trawl catches since they may be able to trawl more or less immediately after acoustic data have been recorded.

Every acoustic transect shall be a randomly located continuous path travelled at constant speed of 10 knots or less and in a constant direction. The minimum distance between the start and end points of a transect shall be 30 n miles, and a set of acoustic transects is defined as two transects separated by at least 10 n miles.

14. All acoustic transects, both during normal exploratory fishing operations and research operations, shall be accompanied by at least one net haul. These hauls can be conducted either with commercial trawls or with research trawls. Trawls that accompany acoustic transects can be conducted during the transect or immediately after the completion of the transect. In the latter case, the trawl shall be conducted along a previous segment of the transect line. Trawls that accompany acoustic transects shall be at least 0.5 h in duration, or of sufficient time to achieve a representative sample, and the data collected from these hauls shall be the same as those required for research hauls.

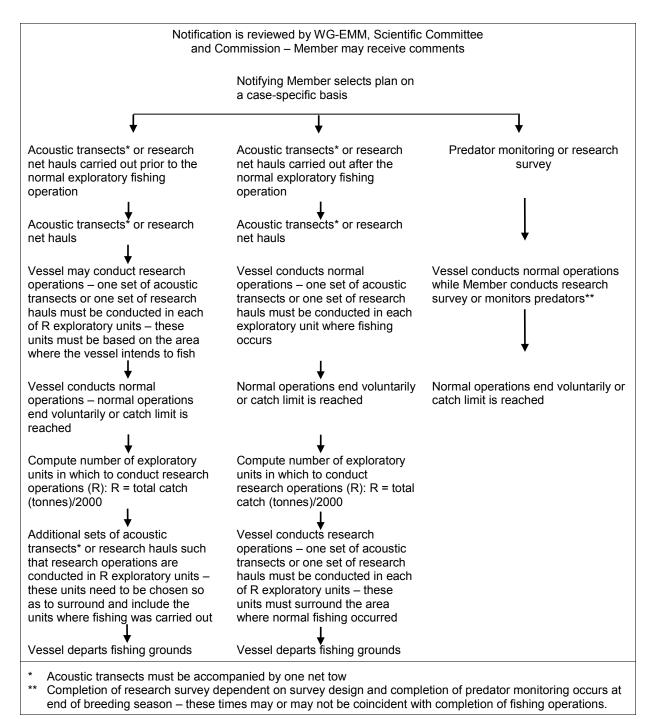


Figure 1: Schematic description of main operations to be conducted during the planning and prosecution of exploratory krill fisheries.

#### 51-06

#### **CONSERVATION MEASURE 51-06 (2014) General measure for scientific observation in fisheries for** *Euphausia superba*

Species	krill
Area	all
Season	2014/15,
	2015/16
Gear	all

The Commission,

Recognising the importance of krill within the Antarctic ecosystem,

Noting the increased demand for krill products and the expansion in krill fisheries,

Mindful of major data gaps in biological data reporting in most areas of this fishery,

<u>Reaffirming</u> the need for adequate monitoring and management of the krill fishery to ensure that it remains consistent with the objective of the Convention,

Bearing in mind the recommendation of the Scientific Committee that scientific observer coverage is required in the krill fishery, and that in order to determine an appropriate deployment scheme, which will deliver adequate data for its assessments of the impact of the krill fishery on the ecosystem, the Scientific Committee has recommended an initial comprehensive and systematic approach to observer coverage, such as a 100% observer coverage on krill vessels for a period of two fishing seasons,

hereby adopts the following conservation measure in accordance with Article IX.2(i) of the Convention:

- 1. Each Contracting Party shall make best efforts to ensure that its fishing vessels engaging in the krill fishery carry on board at least one scientific observer appointed in accordance with the CCAMLR Scheme of International Scientific Observation or any other observer appointed by the Contracting Party<sup>1</sup> and, where possible, one additional scientific observer, throughout all fishing activities in the 2014/15 and 2015/16 fishing seasons.
- 2. Unless specified in any other conservation measure, each Contracting Party shall ensure that its fishing vessels engaging in the krill fishery carry out a systematic scientific observer coverage scheme in accordance with the CCAMLR Scheme of International Scientific Observation, or by any other observer appointed by the Contracting Party<sup>1</sup>, throughout all fishing activities in the 2014/15 and 2015/16 fishing seasons.
- 3. The systematic observer coverage scheme referred to in paragraph 2 above shall entail:
  - (i) a target coverage rate of no less than 50% of vessels during the 2014/15 and 2015/16 fishing seasons;
  - (ii) vessels shall ensure that the scientific observer has access to sufficient samples to fulfil the sampling and data collection as per the requirements outlined in the *Scientific Observers Manual*<sup>2</sup>;
  - (iii) all vessels being observed at least once every two fishing seasons;

- (iv) comparable scientific observer coverage during the summers and winters<sup>3</sup>, if applicable, in which each vessel fishes during the 2014/15 and 2015/16 fishing season.
- 4. For the purpose of implementing this conservation measure, the data requirements set out in Conservation Measure 23-06 apply.
- 5. Total green weight of krill caught and brought on board shall be reported. The method used to estimate green weight shall be reported in accordance with the requirements of Conservation Measure 21-03. An estimate of the total green weight of krill caught but not brought on board is encouraged to be reported as a separate category.
- 6. The Commission shall review this conservation measure at its 2016 meeting, based on the analysis of the Working Group on Statistics, Assessments and Modelling (WG-SAM) and the Working Group on Ecosystem Monitoring and Management (WG-EMM) and findings of the Scientific Committee and shall adopt a well-designed program for systematic observer coverage in the krill fishery.
  - <sup>1</sup> The scientific data collection and sampling protocols followed by a Contracting Party appointed observer shall conform to the requirements of the CCAMLR Scheme of International Scientific Observation and the protocols found in the CCAMLR *Scientific Observers Manual*, including application of the priorities and work plan defined by the Scientific Committee. Data and observer reports shall be submitted to CCAMLR according to the requirements of the CCAMLR Scheme of International Scientific Observation for inclusion in the CCAMLR database and analysis by the Scientific Committee and its working groups.
  - <sup>2</sup> This includes three-day sampling intervals during the period November–February and five-day sampling intervals between March and October for krill length measurements, and sampling according to the instructions in the observer logbook for finfish by-catch.
  - <sup>3</sup> For the purposes of this conservation measure, summer shall be defined as the period November– February, and winter shall be defined as the period March–October.

CONSERVATION MEASURE 51-07 (2014)	Species	krill
Interim distribution of the trigger level in the fishery for	Area	48.1, 48.2, 48.3, 48.4
<i>Euphausia superba</i> in Statistical Subareas 48.1, 48.2, 48.3 and 48.4	Season	2014/15,
		2015/16
	Gear	all

- <u>Noting</u> the need to distribute the krill catch in Statistical Area 48 in such a way that predator populations, particularly land-based predators, would not be inadvertently and disproportionately affected by fishing activity,
- <u>Recognising</u> that large catches up to the trigger level from areas smaller than subareas should be avoided,
- <u>Recognising</u> that the distribution of the trigger level needs to provide for flexibility in the location of fishing in order to (i) allow for interannual variation in the distribution of krill aggregations, and (ii) alleviate the potential for adverse impacts of the fishery in coastal areas on land-based predators,

- <u>Understanding</u> that progress with feedback management could provide a mechanism to improve management of krill fisheries,
- <u>Recognising</u> that advances are urgently needed as the trigger level itself is not related to the status of the krill stock,
- Noting that the Scientific Committee is still working toward stage 2 of feedback management and an interim measure is needed to ensure CCAMLR fulfils its obligations under Article II, hereby adopts the following conservation measure:
- 1. Pending the review in paragraph 2, an interim distribution of the trigger level in paragraph 3 of Conservation Measure 51-01 will be in accordance with the following proportions, where no more than the percentage indicated can be taken from the nominated area:

Subarea 48.1	25%
Subarea 48.2	45%
Subarea 48.3	45%
Subarea 48.4	15%.

- 2. The interim distribution of the trigger level in paragraph 1 will be reviewed and revised in 2016 with the intent of ensuring the implementation of Article II of the Convention, taking into account the resource requirements of land-based predators.
- 3. This measure will expire at the end of the 2015/16 fishing season.

CONSERVATION MEASURE 91-01 (2004)	Species	all
Procedure for according protection to CEMP sites	Area	general

- <u>Bearing in mind</u> that the Scientific Committee has established a system of sites contributing data to the CCAMLR Ecosystem Monitoring Program (CEMP), and that additions may be made to this system in the future,
- <u>Recalling</u> that it is not the purpose of the protection accorded to CEMP sites to restrict fishing activity in adjacent waters,
- <u>Recognising</u> that studies being undertaken at CEMP sites may be vulnerable to accidental or wilful interference,
- <u>Concerned</u>, therefore, to provide protection for CEMP sites, scientific investigations and the Antarctic marine living resources therein, in cases where a Member or Members of the Commission conducting or planning to conduct CEMP studies believes such protection to be desirable,

hereby adopts the following conservation measure in accordance with Article IX of the Convention:

- 1. In cases where a Member or Members of the Commission conducting, or planning to conduct, CEMP studies at a CEMP site believe it desirable that protection should be accorded to the site, it, or they, shall prepare a draft management plan in accordance with Annex A to this conservation measure.
- 2. Each such draft management plan shall be sent to the Executive Secretary for transmission to all Members of the Commission for their consideration at least three months before its consideration by WG-EMM.
- 3. The draft management plan shall be considered in turn by WG-EMM, the Scientific Committee and the Commission. In consultation with the Member or Members of the Commission which drew up the draft management plan, it may be amended by any of these bodies. If a draft management plan is amended by either WG-EMM or the Scientific Committee, it shall be passed on in its amended form either to the Scientific Committee or to the Commission as the case may be.
- 4. If, following completion of the procedures outlined in paragraphs 1 to 3 above, the Commission considers it appropriate to accord the desired protection to the CEMP site, the Commission shall adopt a Resolution calling on Members to comply, on a voluntary basis, with the provisions of the draft management plan, pending the conclusion of action in accordance with paragraphs 5 to 8 below.
- 5. The Executive Secretary shall communicate such a Resolution to SCAR, the Antarctic Treaty Consultative Parties and, if appropriate, the Contracting Parties to other components of the Antarctic Treaty System which are in force.
- 6. Unless, before the opening date of the next regular meeting of the Commission, the Executive Secretary has received:
  - (i) an indication from an Antarctic Treaty Consultative Party that it desires the resolution to be considered at a Consultative Meeting; or
  - (ii) an objection from any other quarter referred to in paragraph 5 above;

the Commission may, by means of a conservation measure, confirm its adoption of the management plan for the CEMP site and shall include the management plan in Annex 91-01/A of that conservation measure.

- 7. In the event that an Antarctic Treaty Consultative Party has indicated its desire for the Resolution to be considered at a Consultative Meeting, the Commission shall await the outcome of such consideration, and may then proceed accordingly.
- 8. If objection is received in accordance with paragraphs 6(ii) or 7 above, the Commission may institute such consultations as it may deem appropriate to achieve the necessary protection and to avoid interference with the achievement of the principles and purposes of, and measures approved under, the Antarctic Treaty and other components of the Antarctic Treaty System which are in force.
- 9. The management plan of any site may be amended by decision of the Commission. In such cases full account shall be taken of the advice of the Scientific Committee.

Any amendment which increases the area of the site or adds to categories or types of activities that would jeopardise the objectives of the site shall be subject to the procedures set out in paragraphs 5 to 8 above.

- 10. Entry into a CEMP site described by a conservation measure shall be prohibited except for the purposes authorised in the relevant management plan for the site and in accordance with a permit issued under paragraph 11.
- 11. Each Contracting Party shall, as appropriate, issue permits authorising its nationals to carry out activities consistent with the provisions of the management plans for CEMP sites and shall take such other measures, within its competence, as may be necessary to ensure that its nationals comply with the management plans for such sites.
- 12. Copies of such permits shall be sent to the Executive Secretary as soon as practical after they are issued. Each year the Executive Secretary shall provide the Commission and the Scientific Committee with a brief description of the permits that have been issued by the Parties. In cases where permits are issued for purposes not directly related to the conduct of CEMP studies at the site in question, the Executive Secretary shall forward a copy of the permit to the Member or Members of the Commission conducting CEMP studies at that site.
- 13. Each management plan shall be reviewed every five years by WG-EMM and the Scientific Committee to determine whether it requires revision and whether continued protection is necessary. The Commission may then act accordingly.

ANNEX 91-01/A

### INFORMATION TO BE INCLUDED IN MANAGEMENT PLANS FOR CEMP SITES

### A. GEOGRAPHICAL INFORMATION

- 1. A description of the site, and any buffer zone within the site, including:
  - 1.1 geographical coordinates
  - 1.2 natural features, including those that define the site
  - 1.3 boundary markers
  - 1.4 access points (pedestrian, vehicular, airborne, sea-borne)
  - 1.5 pedestrian and vehicular routes
  - 1.6 preferred anchorages
  - 1.7 location of structures within the site
  - 1.8 restricted areas within the site
  - 1.9 location of nearby scientific stations or other facilities
  - 1.10 location of areas or sites, in or near the site, which have been accorded protected status in accordance with measures adopted under the Antarctic Treaty or other components of the Antarctic Treaty System that are in force.

- 2. Maps, including the following elements where appropriate:
  - 2.1 Essential features
    - 2.1.1 Title
    - 2.1.2 Latitude and longitude
    - 2.1.3 Scale bar with numerical scale
    - 2.1.4 Comprehensive legend
    - 2.1.5 Adequate and approved place names
    - 2.1.6 Map projection and spheroid modification (indicate beneath the scale bar)
    - 2.1.7 North arrow
    - 2.1.8 Contour interval
    - 2.1.9 Date of map preparation
    - 2.1.10 Map preparer
    - 2.1.11 Date of image collection (where applicable)
  - 2.2 Essential topographical features
    - 2.2.1 Coastline, rock, and ice
    - 2.2.2 Peaks and ridgelines
    - 2.2.3 Ice margins and other glacial features, clear delineation between ice/snow and ice-free ground; if glacial features are part of the boundary, date of survey should be indicated
    - 2.2.4 Contours (labelled as appropriate), survey points, and spot heights
    - 2.2.5 Bathymetric contours of marine areas, with relevant bottom features if known
  - 2.3 Natural features
    - 2.3.1 Lakes, ponds, and streams
    - 2.3.2 Moraines, screes, cliffs, beaches
    - 2.3.3 Beach areas
    - 2.3.4 Bird and seal concentrations or breeding colonies
    - 2.3.5 Extensive areas of vegetation
    - 2.3.6 Wildlife access areas to the sea
  - 2.4 Anthropogenic features
    - 2.4.1 Stations
    - 2.4.2 Field huts, refuges
    - 2.4.3 Campsites
    - 2.4.4 Roads and vehicle tracks, footpaths, feature overlaps
    - 2.4.5 Approach paths and landing areas for airplanes and helicopters
    - 2.4.6 Approach paths and access points for boats (wharfs, jetties)
    - 2.4.7 Power supplies, cables
    - 2.4.8 Antennae
    - 2.4.9 Fuel storage areas
    - 2.4.10 Water reservoirs and pipes
    - 2.4.11 Emergency caches
    - 2.4.12 Markers, signs
    - 2.4.13 Historic sites or artefacts, archaeological sites
    - 2.4.14 Scientific installations or sampling areas
    - 2.4.15 Site contamination or modification

- 2.5 Boundaries
  - 2.5.1 Boundary of area
  - 2.5.2 Boundaries of subsidiary zones and protected areas within the mapping area
  - 2.5.3 Boundary signs and markers (including cairns)
  - 2.5.4 Boat/aircraft approach routes
  - 2.5.5 Navigation markers or beacons
  - 2.5.6 Survey points and markers
- 2.6 Other mapping guidelines
  - 2.6.1 Verify all features and boundaries by GPS if possible
  - 2.6.2 Ensure visual balance among elements
  - 2.6.3 Appropriate shading (shading should be distinguishable on a photocopy of the map)
  - 2.6.4 Correct and appropriate text; no feature overlap
  - 2.6.5 Appropriate legend; use SCAR approved map symbols when possible
  - 2.6.6 Text appropriately shadowed on image data
  - 2.6.7 Photographs may be used where appropriate
  - 2.6.8 Official maps should be in black and white
  - 2.6.9 Most likely two or more maps will be needed for a management plan, one showing the site and the vicinity, and one detailed map of the site showing features essential for the management plan objectives; other maps may be useful (i.e. geological map of the area, three dimensional terrain model).

## B. BIOLOGICAL FEATURES

- 1. A description of the biological features of the site, in both space and time, which it is the purpose of the management plan to protect.
- C. CEMP STUDIES
- 1. A full description of the CEMP studies being conducted or planned to be conducted, including the species and parameters which are being or are to be studied.
- D. PROTECTION MEASURES
- 1. Statements of prohibited activities:
  - 1.1 throughout the site at all times of the year
  - 1.2 throughout the site at defined parts of the year
  - 1.3 in parts of the site at all times of the year
  - 1.4 in parts of the site at defined parts of the year.
- 2. Prohibitions regarding access to and movement within or over the site.
- 3. Prohibitions regarding:
  - 3.1 the installation, modification, and/or removal of structures
  - 3.2 the disposal of waste.

- 4. Prohibitions for the purpose of ensuring that activity in the site does not prejudice the purposes for which protection status has been accorded to areas or sites, in or near the site, under the Antarctic Treaty or other components of the Antarctic Treaty System which are in force.
- E. COMMUNICATIONS INFORMATION
- 1. The name, address, telephone and facsimile numbers, and email addresses, of:
  - 1.1 the organisation or organisations responsible for appointing national representative(s) to the Commission;
  - 1.2 the national organisation or organisations conducting CEMP studies at the site.

Notes:

- 1. A code of conduct. If it would help towards achieving the scientific objectives of the site, a code of conduct may be annexed to the management plan. Such a code should be written in hortatory rather than mandatory terms, and must be consistent with the prohibitions contained in Section D above.
- 2. Members of the Commission preparing draft management plans for submission in accordance with this conservation measure should bear in mind that the primary purpose of the management plan is to provide for the protection of CEMP studies at the site through the application of the prohibitions contained in Section D. To that end, the management plan is to be drafted in concise and unambiguous terms. Information which is intended to help scientists, or others, appreciate broader considerations regarding the site (e.g. historical and bibliographic information) should not be included in the management plan but may be annexed to it.

CONSERVATION MEASURE 91-02 (2012)	Species	all
Protection of the values of Antarctic Specially Managed	Area	all
1 1 5	Season	all
and Protected Areas	Gear	all

The Commission,

- <u>Recognising</u> that the protection of the Antarctic marine environment and of Antarctic marine living resources, including through Marine Protected Areas, has long been recognised as desirable and valuable within the agreements and bodies that make up the Antarctic Treaty System,
- <u>Recalling</u> that the commitment towards the designation of spatial protection is clearly defined both within the 1991 Protocol of Environmental Protection to the Antarctic Treaty and the 1980 CAMLR Convention,
- <u>Recalling</u> that in accordance with the Protocol, any Antarctic area, including any marine area, may be designated as an Antarctic Specially Protected Area (ASPA) or an Antarctic Specially Managed Area (ASMA),

- <u>Recognising</u> that activities in ASPAs and ASMAs may be prohibited, restricted or managed, in accordance with management plans adopted under the provisions of Annex V of the Protocol,
- Noting that the Convention (Articles V and VIII) provides for close cooperation between CCAMLR and the Antarctic Treaty,
- <u>Recalling</u> that the competences of, and relationships between the ATCM and CCAMLR have been clarified and affirmed in the Protocol itself and subsequently by Decision 4 (1998) – *Marine Protected Areas*, and Decision 9 (2005) – *Marine Protected Areas and Other Areas of Interest to CCAMLR*, respectively,
- <u>Noting</u> that the 2011 CCAMLR MPA Workshop noted that a harmonised approach in the Antarctic Treaty System to spatial protection may result in having ASPAs and ASMAs designated by the ATCM within CCAMLR MPAs,
- <u>Understanding</u> that such a multi-level hierarchical approach to area management could harmonise decisions made at the ATCM and CCAMLR, allowing for detailed consideration of activities not normally considered by CCAMLR,
- <u>Concerned</u> that potential harvesting in ASPAs and ASMAs could jeopardise the high scientific value of the long-term ecosystem studies being carried out in these areas, undermining the goals established in the management plans of these areas,
- Noting that the presence of fishing vessels in ASPAs and ASMAs might have occurred due to a lack of awareness of the existence of these designated areas among those responsible for fishing vessels,
- <u>Recognising</u> the need for more informative and timely communications between the ATCM and CCAMLR with regard to the publication and availability of management plans of ASPAs and ASMAs containing marine areas,
- <u>Recalling</u> that the Commission has previously endorsed the harmonised approach in the Antarctic Treaty System to spatial protection,

adopts the following Conservation Measure in accordance with Article III of the Convention:

1. Each Contracting Party shall ensure that their fishing vessels licensed<sup>1</sup> in accordance with Conservation Measure 10-02 are aware of the location and relevant management plan of all designated ASPAs and ASMAs which include marine areas listed in Annex 91-02/A.

<sup>1</sup> Includes permitted

## LIST OF ASPAS AND ASMAS WHICH HAVE MARINE COMPONENTS AND ARE LOCATED WITHIN THE CONVENTION AREA<sup>1</sup>

The management plans for these areas can be found on the Antarctic Protected Areas (APA) database on the Antarctic Treaty Secretariat (ATS) website.

ASPAs which are marine or partly marine:

- (1) ASPA 144, Chile Bay, Greenwich Island, South Shetland Islands (Subarea 48.1)
- (2) ASPA 145, Port Foster, Deception Island, South Shetland Islands (Subarea 48.1)
- (3) ASPA 146, South Bay, Doumer Island, Palmer Archipelago (Subarea 48.1)
- (4) ASPA 152, Western Bransfield Strait, South Shetland Islands (Subarea 48.1)
- (5) ASPA 153, Eastern Dallmann Bay, Palmer Archipelago (Subarea 48.1)
- (6) ASPA 161, Terra Nova Bay, Ross Sea (Subarea 88.1)
- (7) ASPA 121, Cape Royds, Ross Sea (Subarea 88.1)
- (8) ASPA 149, Cape Shirreff, South Shetland Islands (Subarea 48.1)
- (9) ASPA 151, Lions Rump, South Shetland Islands (Subarea 48.1)
- (10) ASPA 165, Edmonson Point, Ross Sea (Subarea 88.1).

Partly marine ASMAs:

- (11) ASMA 1, Admiralty Bay, South Shetland Islands (Subarea 48.1)
- (12) ASMA 3, Deception Island, South Shetland Islands (Subarea 48.1)
- (13) ASMA 7, Southwest Anvers Island, Palmer Archipelago (Subarea 48.1).

<sup>1</sup> The present list includes only those ASPAs and ASMAs for which management plans have previously been approved by CCAMLR in accordance with ATCM Decision 9 (2005). Additional ASPAs and ASMAs with small marine components are not included in this list, as they did not require CCAMLR approval under the ATCM Decision 9 'Criteria defining areas of interest to CCAMLR'.

CONSERVATION MEASURE 91-03 (2009)	Species	all
Protection of the South Orkney Islands southern shelf	Area	48.2
rotection of the South Orkney Islands southern shell	Season	all

The Commission,

- <u>Recalling</u> its endorsement of the work program of the Scientific Committee to develop a representative network of marine protected areas, based on scientific information and with the aim of conserving marine biodiversity (CCAMLR-XXVII, paragraphs 7.2 and 7.3),
- <u>Noting</u> the results of analyses undertaken by the Scientific Committee to identify areas of conservation importance within Subarea 48.2, which have identified the area to the south of the South Orkney Islands as being of high conservation importance, and representative of key environmental and ecosystem characteristics in the region,

<u>Conscious</u> of the need to afford additional protection to this important area in order to provide a scientific reference area, and to conserve important predator foraging areas and representative examples of pelagic and benthic bioregions,

hereby adopts the following conservation measure in accordance with Article II and Article IX of the Convention:

Protection of the South Orkney Islands southern shelf

- 1. The area defined in Annex 91-03/A (the 'defined area') shall be designated as a marine protected area, to contribute towards the conservation of marine biodiversity in Subarea 48.2, and managed under this conservation measure.
- 2. All types of fishing activities shall be prohibited within the defined area, with the exception of scientific fishing research activities agreed by the Commission for monitoring or other purposes on advice from the Scientific Committee and in accordance with Conservation Measure 24-01.
- 3. No discharges and no dumping of any type of waste by any fishing vessel<sup>1</sup> shall take place within the defined area.
- 4. No transhipment activities that involve any fishing vessel shall take place within the defined area.
- 5. For the purpose of monitoring traffic within the protected area, fishing vessels transiting the area are encouraged to inform the CCAMLR Secretariat of their intended transit prior to entering the defined area, providing details of their Flag State, size, IMO number and intended course.
- 6. In the case of an emergency relating to safety of life at sea, the prohibitions in this conservation measure shall not apply.
- 7. In accordance with Article X, the Commission shall draw this conservation measure to the attention of any State that is not a Party to the Convention, whose nationals or vessels are present in the Convention Area.
- 8. Details of the South Orkney Islands southern shelf marine protected area shall be communicated to the Antarctic Treaty Consultative Meeting.
- 9. This conservation measure will be reviewed by the Commission, based on advice from the Scientific Committee, at its regular meeting in 2014 and at subsequent five-year periods.
  - <sup>1</sup> For the purposes of this conservation measure 'fishing vessel' means any vessel of any size used for, equipped to be used for, or intended for use for the purposes of fishing or fishing-related activities, including support ships, fish processing vessels, vessels engaged in transhipment and carrier vessels equipped for the transportation of fishery products except container vessels and excluding Members' marine science research vessels.

ANNEX 91-03/A

### BOUNDARY OF THE SOUTH ORKNEY ISLANDS SOUTHERN SHELF MARINE PROTECTED AREA

The South Orkney Islands southern shelf marine protected area is bounded by a line starting at 61°30'S 41°W, thence due west to 44°W longitude, thence due south to 62°S, thence due west to 46°W, thence due north to 61°30'S, thence due west to 48°W longitude, thence due south to 64°S latitude, thence due east to 41°W longitude, thence due north to the starting point (Figure 1).

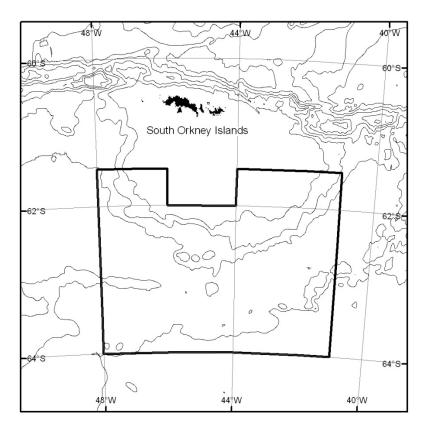


Figure 1: The boundary of the South Orkney Islands southern shelf marine protected area is shown as a heavy black line. Depth contours are at 1 000 m intervals.

CONSERVATION MEASURE 91-04 (2011)	Species	all
General framework for the establishment of	Area	various
CCAMLR Marine Protected Areas	Season	all
	Gear	all

- <u>Recalling</u> its endorsement of the work program of the Scientific Committee to develop a representative system of Antarctic Marine Protected Areas (MPAs) with the aim of conserving marine biodiversity in the Convention Area, and in accordance with the decision at the World Summit on Sustainable Development (WSSD) in 2002 to achieve a representative network of MPAs by 2012,
- <u>Desiring</u> to implement Article IX.2(f) and 2(g) of the CAMLR Convention where conservation measures, formulated on the basis of the best scientific evidence available, may designate the opening and closing of areas, regions or sub-regions for the purposes of scientific study or conservation, including special areas for protection and scientific study,
- Noting the establishment by CCAMLR of the South Orkney Islands southern shelf MPA as a first step towards a network of MPAs in the Convention Area,
- Noting the importance of MPAs in facilitating research and monitoring of Antarctic marine living resources,
- <u>Appreciating</u> that establishment of MPAs in the Convention Area (CCAMLR MPAs) may involve exchange of information between CCAMLR and the Antarctic Treaty Consultative Meeting,
- <u>Recognising</u> that CCAMLR MPAs aim to contribute to sustaining ecosystem structure and function, including in areas outside the MPAs, maintain the ability to adapt in the face of climate change, and reduce the potential for invasion by alien species, as a result of human activity,
- <u>Noting</u> the importance of establishing CCAMLR MPAs in the Convention Area in accordance with Article II of the CAMLR Convention, where conservation includes rational use,
- <u>Recognising</u> that activities and management arrangements within CCAMLR MPAs should be consistent with the objectives of those MPAs,
- <u>Noting</u> that individual MPAs alone will not be able to achieve all of the desired objectives for MPAs in the CAMLR Convention Area, but that together they should be able to do so,
- <u>Recalling</u> the Scientific Committee's advice that the whole Convention Area is equivalent to an IUCN Category IV MPA, but there are areas within the Convention Area that require further special consideration in a representative system of MPAs,

hereby adopts the following conservation measure in accordance with Article IX of the Convention to provide a framework for the establishment of CCAMLR MPAs:

- 1. This conservation measure and any other CCAMLR conservation measures relevant to CCAMLR MPAs shall be adopted and implemented consistent with international law, including as reflected in the United Nations Convention on the Law of the Sea.
- 2. CCAMLR MPAs shall be established on the basis of the best available scientific evidence, and shall contribute, taking full consideration of Article II of the CAMLR Convention where conservation includes rational use, to the achievement of the following objectives:
  - (i) the protection of representative examples of marine ecosystems, biodiversity and habitats at an appropriate scale to maintain their viability and integrity in the long term;
  - (ii) the protection of key ecosystem processes, habitats and species, including populations and life-history stages;
  - (iii) the establishment of scientific reference areas for monitoring natural variability and long-term change or for monitoring the effects of harvesting and other human activities on Antarctic marine living resources and on the ecosystems of which they form part;
  - (iv) the protection of areas vulnerable to impact by human activities, including unique, rare or highly biodiverse habitats and features;
  - (v) the protection of features critical to the function of local ecosystems;
  - (vi) the protection of areas to maintain resilience or the ability to adapt to the effects of climate change.
- 3. The Commission shall establish CCAMLR MPAs following advice from the Scientific Committee by adopting conservation measures in accordance with this measure. These conservation measures shall include:
  - (i) the specific objectives of the MPA, consistent with paragraph 2;
  - (ii) spatial boundaries of the MPA, including as needed, the geographical coordinates, boundary markers (where feasible), and natural features that delineate the area;
  - (iii) activities that are restricted, prohibited, or managed in the MPA or parts thereof, and any temporal (seasonal) or spatial limits on those activities;
  - (iv) unless otherwise agreed by the Commission, priority elements for a management plan, including administrative arrangements, and for a research and monitoring plan, and any interim management, research and monitoring arrangements required until those plans are adopted. These requirements shall include the date when plans would need to be introduced to the Commission;
  - (v) the period of designation, if any, which shall be consistent with the specific objectives of the MPA.

- 4. The management plan for an MPA, once developed and adopted by the Commission, will be annexed to the conservation measure and will include management and administrative arrangements for achieving the specific objectives of the MPA.
- 5. The Commission will, on the basis of the advice of the Scientific Committee, adopt a research and monitoring plan for an MPA.
  - (i) This plan shall specify, to the extent necessary, the scientific research to be undertaken in the MPA, including, *inter alia*:
    - (a) scientific research pursuant to the specific objectives of the MPA;
    - (b) other research consistent with the specific objectives of the MPA; and/or
    - (c) monitoring of the degree to which the specific objectives of the MPA are being met.
  - (ii) Research activities not in the research and monitoring plan shall be managed according to Conservation Measure 24-01 unless otherwise decided by the Commission.
  - (iii) All Members may undertake research and monitoring activities in accordance with this plan.
  - (iv) The data as specified in the research and monitoring plan will be submitted to the Secretariat and made available in accordance with the Rules for Access and Use of CCAMLR Data for analyses by Members pursuant to this plan.
  - (v) Unless otherwise agreed by the Commission, every five years, Members conducting activities according or related to the research and monitoring plan will compile a report on those activities, including any preliminary results for review by the Scientific Committee.
- 6. Vessels subject to CCAMLR conservation measures designating CCAMLR MPAs shall be vessels under the jurisdiction of Parties to the Convention, which are either fishing vessels<sup>1</sup> or vessels conducting scientific research activities on Antarctic marine living resources in accordance with CCAMLR conservation measures.
- 7. Notwithstanding paragraph 6, the CCAMLR conservation measures designating MPAs shall not apply to any warship, naval auxiliary or other ship owned or operated by a State and used, for the time being, only on government non-commercial service. However, each Party shall ensure by the adoption of appropriate measures not impairing the operations or operational capabilities of such ships owned or operated by it, that such ships act in a manner consistent, so far as is reasonable and practicable, with this conservation measure.
- 8. Unless otherwise provided in the relevant conservation measure to take appropriate account of specific objectives for the CCAMLR MPAs, conservation measures designating CCAMLR MPAs shall be reviewed every 10 years or as agreed by the Commission when advised by the Scientific Committee, including in order to evaluate if the specific objectives of the MPAs are still relevant or being achieved and the delivery of the research and monitoring plan.

- 91-04
- 9. In order to encourage cooperation in implementing CCAMLR MPAs, the Commission shall make available information on CCAMLR conservation measures establishing MPAs in the Convention Area, including to any relevant international or regional organisation and any State that is not a Party to the Convention, whose nationals or vessels may enter the Convention Area.
- 10. When a new CCAMLR MPA is designated, the Commission shall endeavour to identify which actions by other elements of the Antarctic Treaty System, and other organisations, such as the International Maritime Organization, should be pursued to support the specific objectives of the MPA once established.
  - <sup>1</sup> For the purposes of this conservation measure, 'fishing vessel' means any vessel of any size used for, equipped to be used for, or intended for use for fishing or fishing-related activities, including support ships, fish processing vessels, vessels engaged in transhipment and carrier vessels equipped for the transportation of fishery products except container vessels and excluding Members' marine science research vessels.

<b>RESOLUTION 7/IX</b>	Species	all
Driftnet fishing in the Convention Area	Area	all
Different fishing in the Convention Area	Season	all
	Gear	driftnet

- 1. The Commission endorsed the goals of the UN General Assembly Resolution 44/225 on large-scale pelagic driftnet fishing, which calls, *inter alia*, for a cessation of any further expansion of large-scale pelagic driftnet fishing on the high seas. Recognising the concentration of marine living resources present in Antarctic waters, it was noted that large-scale pelagic driftnet fishing can be a highly indiscriminate and wasteful fishing method that is widely considered to threaten the effective conservation of living marine resources. Although no Member is currently engaged in large-scale pelagic driftnet fishing in the Convention Area, the Commission expressed concern about the potential impact on marine living resources if large-scale pelagic driftnet fishing were to expand into the Convention Area.
- 2. To this end, the Commission agreed, in accordance with UN Resolution 44/225, that there will be no expansion of large-scale pelagic driftnet fishing into the Convention Area.
- 3. It was agreed that, in accordance with Article X, the Commission would draw this Resolution to the attention of any State that is not a Party to the Convention and whose nationals or vessels engage in large-scale pelagic driftnet fishing.

<b>RESOLUTION 10/XII</b>	Species	all
Resolution on harvesting of stocks occurring	Area	all
both within and outside the Convention Area	Season	all
buth within and outside the Convention Area	Gear	all

- <u>Recalling</u> the principles of conservation in Article II of the Convention and in particular that of the maintenance of the ecological relationships between harvested, dependent and related populations of Antarctic marine living resources,
- <u>Recalling</u> the requirement under Article XI of the Convention for the Commission to seek to cooperate with Contracting Parties which may exercise jurisdiction in marine areas adjacent to the area to which the Convention applies in respect of the conservation of any stock or stocks of associated species which occur both within those areas and the area to which the Convention applies, with a view to harmonising the conservation measures adopted in respect of such stocks,
- Emphasising the importance of further research on any stock or stocks of species which occur both within the area of the Convention and within adjacent areas,
- Noting the concerns expressed by the Scientific Committee on the substantial exploitation of such stocks inside and outside the Convention Area,

reaffirmed that Members should ensure that their flag vessels conduct harvesting of such stocks in areas adjacent to the Convention Area responsibly and with due respect for the conservation measures it has adopted under the Convention.

<b>RESOLUTION 14/XIX</b>
Catch Documentation Scheme: implementation
by Acceding States and non-Contracting Parties

Species	toothfish
Area	all
Season	all
Gear	all

- <u>Having considered</u> reports on the implementation of the Catch Documentation Scheme for *Dissostichus* spp. established by Conservation Measure 10-05 (1999),
- Being satisfied that the Scheme has been successfully launched, and <u>noting</u> the improvements to the scheme made by Conservation Measures 10-05 (2000) and 10-05 (2001),
- <u>Conscious</u> that the effectiveness of the Scheme depends also on implementation of the Scheme by those Contracting Parties which are not Members of the Commission ('Acceding States') but which fish for, or trade in, *Dissostichus* spp., as well as by non-Contracting Parties,
- <u>Concerned</u> at the evidence that several acceding States and non-Contracting Parties which continue to be engaged in fishing for, or trading in, *Dissostichus* spp. are not implementing the Scheme,
- <u>Particularly concerned</u> at the failure by such acceding States to implement the Scheme, to uphold and promote its objectives, and to meet their obligations under Article XXII to exert appropriate efforts with regard to activities contrary to the objectives of the Convention,
- <u>Determined</u> to take all necessary measures, consistent with international law, to ensure that the effectiveness and credibility of the Scheme is not harmed by non-implementation of it by acceding States and non-Contracting Parties,

Acting pursuant to Article X of the Convention,

- 1. Urges all Acceding States and non-Contracting Parties not participating in the Catch Documentation Scheme which fish for, or trade in, *Dissostichus* spp. to implement the Scheme as soon as possible.
- 2. Requests to this end that the CCAMLR Secretariat convey this resolution to such Acceding States and non-Contracting Parties and give all possible advice and assistance to them.
- 3. Recommends that Members of the Commission make appropriate representations concerning this resolution to such Acceding States and non-Contracting Parties.
- 4. Reminds Members of the Commission of their obligation under the Catch Documentation Scheme to prevent trade in *Dissostichus* spp. in their territory, or by their flag vessels, with Acceding States or non-Contracting Parties when it is not carried out in compliance with the Scheme.
- 5. Decides to consider the matter again at the Twentieth Meeting of the Commission in 2001 with a view to taking such further measures as may be necessary.

<b>RESOLUTION 15/XXII</b>	Species	toothfish
Use of ports not implementing the	Area	all
Catch Documentation Scheme for <i>Dissostichus</i> spp.	Season	all
Catch Documentation Scheme for <i>Dissosachus</i> spp.	Gear	all

- Noting that a number of Acceding States and non-Contracting Parties not participating in the Catch Documentation Scheme for Dissostichus spp., as set out in Conservation Measure 10-05, continue to trade in Dissostichus spp.,
- Recognising that these Acceding States and non-Contracting Parties thus do not participate in the landing procedures for Dissostichus spp. accompanied by Dissostichus Catch Documents.

urges Contracting Parties,

When licensing a vessel to fish for *Dissostichus* spp. either inside the Convention Area under Conservation Measure 10-02, or on the high seas, to require, as a condition of that licence<sup>1</sup>, that the vessel should land catches only in States that are fully implementing the CDS; and to attach to the licence a list of all Acceding States and non-Contracting Parties that are fully implementing the Catch Documentation Scheme.

Includes permits and authorisations

<b>RESOLUTION 16/XIX</b>	Species	toothfish
Application of VMS in the Catch Documentation Scheme	Area	all
Application of VIIIs in the Catch Documentation Scheme	Season	all
	Gear	all

The Commission agreed that, on a voluntary basis, subject to their laws and regulations, Flag States participating in the Catch Documentation Scheme for Dissostichus spp. should ensure that their flag vessels authorised to fish for or tranship Dissostichus spp. on the high seas maintain an operational VMS, as defined in Conservation Measure 10-04, throughout the whole of the calendar year.<sup>1</sup>

This requirement does not extend to vessels of less than 19 m engaged in artisanal fisheries.

RESOLUTION 17/XX	Species	toothfish
Use of VMS and other measures for the verification of	Area	north of
CDS catch data for areas outside the Convention Area,		Convention Area
	Season	all
in particular, in FAO Statistical Area 51		all

The Commission,

Recognising the need to continue to take action, using a precautionary approach, based on the best scientific information available, in order to ensure the long-term sustainability of Dissostichus spp. stocks in the Convention Area,

<u>Concerned</u> that the Catch Documentation Scheme for *Dissostichus* spp. (CDS) could be used to disguise illegal, unreported and unregulated (IUU) catches of *Dissostichus* spp. in order to gain legal access to markets,

<u>Concerned</u> that any misreporting and misuse of the CDS seriously undermines the effectiveness of CCAMLR conservation measures,

- 1. Urges States participating in the CDS to ensure that *Dissostichus* Catch Documents (DCDs) relating to landings or imports of *Dissostichus* spp., when necessary, are checked by contact with Flag States to verify that the information in the DCD is consistent with the data reports derived from an automated satellite-linked Vessel Monitoring System (VMS)<sup>1</sup>.
- 2. Urges States participating in the CDS, if necessary to that end, to consider reviewing their domestic laws and regulations, with a view to prohibiting, in a manner consistent with international law, landings/transhipments/imports of *Dissostichus* spp. declared in a DCD as having been caught in FAO Statistical Area 51 if the Flag State fails to demonstrate that it verified the DCD using automated satellite-linked VMS derived data reports.
- 3. Requests the Scientific Committee to review the data concerning the areas where *Dissostichus* spp. occur outside the Convention Area and the potential biomass of *Dissostichus* spp. in such areas, in order to assist the Commission in the conservation and management of *Dissostichus* stocks and in defining the areas and potential biomasses of *Dissostichus* spp. which could be landed/imported/exported under the CDS.
  - <sup>1</sup> In this regard, verification of the information in the relevant DCD shall not be requested for the trawlers as described in Conservation Measure 10-05, footnote 1.

<b>RESOLUTION 18/XXI</b> Harvesting of <i>Dissostichus eleginoides</i> in areas outside of	Species Area	toothfish north of Convention Area
Coastal State jurisdiction adjacent to the CCAMLR Area in FAO Statistical Areas 51 and 57	Season Gear	all all

The Commission,

<u>Affirming</u> that CCAMLR was established to conserve the marine living resources of the Antarctic marine ecosystem,

<u>Recognising</u> that CCAMLR also has the attributes of a regional fisheries management organisation as considered under the auspices of the United Nations,

<u>Recognising</u> that CCAMLR is the primary body responsible for the conservation and rational use of *Dissostichus eleginoides* in areas not under national jurisdiction,

- Noting Resolution 10/XII concerning the need to harmonise management measures within and adjacent to the CCAMLR Area taking into account Article 87 of UNCLOS and in recognition of the obligations to conserve the living resources of the high seas under Articles 117 to 119 of UNCLOS,
- Noting the role of cooperation in scientific research through collecting and exchanging data,
- <u>Recognising</u> that measures to manage harvesting of stocks of *Dissostichus eleginoides* are needed in high seas of FAO Statistical Areas 51 and 57,

Recommends that Members provide data and other information, subject to their laws and regulations, relevant to understanding the biology and estimating the status of stocks in FAO Statistical Areas 51 and 57.

Recommends that Members take steps necessary to conduct only that level of harvesting of *Dissostichus eleginoides* in FAO Statistical Areas 51 and 57, which would ensure the conservation of this species in the Convention Area.

<b>RESOLUTION 19/XXI</b>	Species	all
Flags of non-compliance*	Area	all
riags of non comphance	Season	all
	Gear	all

The Commission,

- <u>Concerned</u> that some Flag States, particularly certain non-Contracting Parties, do not comply with their obligations regarding jurisdiction and control according to international law in respect of fishing vessels entitled to fly their flag that carry out their activities in the Convention Area, and that as a result these vessels are not under the effective control of such Flag States,
- <u>Aware</u> that the lack of effective control facilitates fishing by these vessels in the Convention Area in a manner that undermines the effectiveness of CCAMLR's conservation measures, leading to illegal, unreported and unregulated (IUU) catches of fish and unacceptable levels of incidental mortality of seabirds,
- <u>Considering</u> therefore such fishing vessels to be flying Flags of Non-Compliance (FONC) in the context of CCAMLR (FONC vessels),
- Noting that the FAO Agreement to Promote Compliance with International Conservation and Management Measures by Fishing Vessels on the High Seas emphasizes that the practice of flagging or reflagging fishing vessels as a means of avoiding compliance with international conservation and management measures for living marine resources and the failure of the States to fulfil their responsibilities with respect of fishing vessels entitled to fly their flag, are among the factors that seriously undermine the effectiveness of such measures,

Noting that the International Plan of Action to Prevent, Deter and Eliminate Illegal, Unreported and Unregulated Fishing calls on States to take measures to discourage nationals subject to their jurisdiction from supporting and engaging in any activity that undermines the effectiveness of international conservation and management measures,

urges all Contracting Parties and non-Contracting Parties cooperating with CCAMLR to:

- 1. Without prejudice to the primacy of the responsibility of the Flag State, to take measures or otherwise cooperate to ensure, to the greatest extent possible, that the nationals subject to their jurisdiction do not support or engage in IUU fishing, including engagement on board FONC vessels in the CAMLR Convention Area if this is consistent with their national law.
- 2. Ensure the full cooperation of their relevant national agencies and industries in implementing the measures adopted by CCAMLR.
- 3. Develop ways to ensure that the export or transfer of fishing vessels from their State to a FONC State is prohibited.
- 4. Prohibit the landings and transhipments of fish and fish products from FONC vessels.
  - \* Many of the flags hereby called FONC are commonly referred to as 'flags of convenience'.

<b>RESOLUTION 20/XXII</b>	Species
Ice-strengthening standards in high-latitude fisheries <sup>1</sup>	Area
ice ser engenening summer as in high include institutes	Season

Species	all
Area	south of 60°S
Season	all
Gear	all

The Commission

- <u>Recognising</u> the unique circumstances in high-latitude fisheries, especially the extensive ice coverage which can pose a risk to fishing vessels operating in those fisheries,
- <u>Recognising</u> also that the safety of fishing vessels, crew and CCAMLR scientific observers is a significant concern of all Members,
- Further recognising the difficulties of search and rescue response in high-latitude fisheries,
- <u>Concerned</u> that collisions with ice could result in oil spills and other adverse consequences for Antarctic marine living resources and the pristine Antarctic environment,
- <u>Considering</u> that vessels fishing in high-latitude fisheries should be suitable for ice conditions,

urges Members to licence to fish in high-latitude fisheries only those of their flag vessels with a minimum ice classification standard of ICE- $1C^2$  which will remain current for the duration of the planned fishing activity.

<sup>&</sup>lt;sup>1</sup> Subareas and divisions south of 60°S and adjacent to the Antarctic continent

<sup>&</sup>lt;sup>2</sup> As defined in the Det Norske Veritas (DNV) Rules for Classification of Ships or an equivalent standard of certification as defined by a recognised classification authority.

<b>RESOLUTION 22/XXV</b>	Species	seabirds
International actions to reduce the incidental mortality	Area	all
of seabirds arising from fishing	Season	all
	Gear	all

- <u>Recollecting</u> that the greatest current threats to species and populations of Southern Ocean seabirds breeding in the Convention Area are fishery-related incidental mortality and the potential impact of illegal, unreported and unregulated (IUU) fishing,
- Noting the substantial reduction of incidental mortality of seabirds in the Convention Area as a result of conservation measures implemented by the Commission,
- <u>Concerned</u> that, despite such measures, many populations of albatross and petrel species breeding in the Convention Area continue to decline and that such reductions in their populations are unsustainable,
- <u>Concerned</u> at increasing evidence of fishery-related incidental mortality of seabirds that breed and forage in the Convention Area,
- Noting that the seabirds caught are almost entirely albatross and petrel species which are threatened with global extinction,
- <u>Recognising</u> that some populations of albatrosses and petrels will not stabilise until total incidental mortality levels are significantly reduced,
- <u>Recalling</u> CCAMLR's collaborations with the Agreement on the Conservation of Albatrosses and Petrels (ACAP), a multilateral agreement that provides a focus for international cooperation and exchange of information and expertise towards the conservation of the declining populations of these seabirds,

Recalling repeated attempts to communicate these concerns to RFMOs,

- 1. Invites listed RFMOs (Appendix 1), consistent with the FAO's Code of Conduct for Responsible Fisheries and the IPOA-Seabirds, to implement or develop, as appropriate, mechanisms to require the collection, reporting and dissemination of annual data on seabird incidental mortality, particularly:
  - (i) rates of incidental mortality of seabirds associated with each fishery, details of the seabird species involved, and estimates of total seabird mortality (at least at the scale of FAO area);
  - (ii) measures to reduce or eliminate incidental mortality of seabirds that are in use in each fishery and the extent to which any of these are voluntary or mandatory, together with an assessment of their effectiveness;
  - (iii) scientific observer programs that can provide comprehensive spatial and temporal coverage of fisheries to allow statistically robust estimation of incidental mortality associated with each fishery.

- 2. For high-seas areas within the range of seabirds that breed and forage in the Convention Area, where unregulated fishing takes place or where systematic data reporting has not yet been introduced by listed RFMOs, the Executive Secretary should contact Flag States which have vessels in these areas to:
  - (i) express CCAMLR's interest in such seabird species,
  - (ii) indicate the need to require such fishing vessels to collect and report the data specified in paragraph 1 above, and
  - (iii) forward these data to the CCAMLR Secretariat to be made available to ad hoc WG-IMAF.
- 3. Encourages Contracting Parties to:
  - request that the topic of seabird incidental mortality be included on the agenda of meetings of pertinent RFMOs and, where possible and appropriate, to send relevant experts to these meetings;
  - (ii) identify those areas and circumstances where incidental mortality of seabirds that breed and forage in the Convention Area occurs;
  - (iii) identify and continue to develop those mitigation measures which would be most effective at reducing or eliminating such mortality and to require such measures to be implemented in the relevant fisheries.
- 4. Encourages Contracting Parties involved with new and developing RFMOs to request that incidental mortality of seabirds is adequately addressed and mitigated. Appropriate initiatives might include:
  - (i) establishment or expansion of existing observer programs and adoption of appropriate data collection protocols on seabird incidental mortality;
  - (ii) establishment of by-catch working groups that will address incidental mortality issues and make recommendations for practicable and effective mitigation measures, including evaluation of established and innovative technologies and techniques;
  - (iii) evaluations of fishery impacts on the affected seabird populations;
  - (iv) collaborations (e.g. on data exchange) with listed RFMOs.
- 5. Encourages Contracting Parties to:
  - (i) implement, as appropriate, measures to reduce or eliminate seabird incidental mortality;
  - (ii) require their flagged vessels to collect and report the data specified in paragraph 1 above;

- (iii) report to the CCAMLR Secretariat annually on the implementation of such measures, including their effectiveness in reducing seabird incidental mortality.
- 6. Requests ad hoc WG-IMAF, at its annual meeting, to collate and analyse reports relating to paragraphs 1, 2 and 5 above and advise the Commission, through the Scientific Committee, on the implementation and effectiveness of this resolution.
- 7. Further requests the Secretariat to bring this resolution to the attention of the RFMOs listed in Appendix 1 and seek their cooperation on its implementation.

APPENDIX 1

## REGIONAL FISHERIES MANAGEMENT ORGANISATIONS IDENTIFIED FOR CONTACT WITH RESPECT TO COLLABORATIONS ON THE MITIGATION OF BY-CATCH OF SOUTHERN OCEAN SEABIRDS

Inter-American Tropical Tuna Commission (IATTC)

International Commission for the Conservation of Atlantic Tunas (ICCAT)

South East Atlantic Fisheries Organisation (SEAFO)

Indian Ocean Tuna Commission (IOTC)

Commission for the Conservation of Southern Bluefin Tuna (CCSBT)

Agreement on the Organization of the Permanent Commission on the Exploitation and Conservation of the Marine Resources of the South Pacific, 1952 (CPPS)

Southwest Indian Ocean Fisheries Commission (SWIOFC)

Commission for Conservation and Management of Highly Migratory Fish Stocks in the Western and Central Pacific (WCPFC)

Western Indian Ocean Tuna Organization Convention (WIOTO) The organization does not have regulatory power.

Southern Indian Ocean Fisheries Agreement (SIOFA)

#### **RESOLUTION 23/XXIII** Safety on board vessels fishing in the Convention Area

Species	all
Area	all
Season	all
Gear	all

The Commission,

<u>Recognising</u> the difficult and dangerous conditions experienced in high-latitude fisheries in the Convention Area,

- <u>Further considering</u> the remoteness of those waters and in consequence the difficulties of search and rescue response,
- <u>Desiring to</u> ensure that the safety of fishing crews and CCAMLR scientific observers remains a priority concern of all Members,

Urges Members to take particular measures through, *inter alia*, appropriate survival training and the provision and maintenance of appropriate equipment and clothing to promote the safety of all those on board vessels fishing in the Convention Area.

## **RESOLUTION 25/XXV** Combating illegal, unreported and unregulated fishing in the Convention Area by the flag vessels of non-Contracting Parties

Species	all
Area	all
Season	all
Gear	all

The Commission,

- <u>Concerned</u> about the increasing number of vessels repeatedly fishing in the Convention Area in an illegal, unreported or unregulated (IUU) manner,
- <u>Recognising</u> that such fishing is causing potentially irreversible damage to fish stocks and other marine species and preventing the Commission from achieving its objective of conservation of Antarctic marine living resources in the Convention Area,
- <u>Concerned</u> that many of these vessels are flagged to non-Contracting Parties that have failed to respond to correspondence from the Commission and diplomatic and other representations by Commission Members, seeking that they cooperate with the Commission,
- <u>Acknowledging</u> that many of the above non-Contracting Parties are Parties to the United Nations Convention on the Law of the Sea (UNCLOS),
- <u>Desiring</u> to promote recognition that CCAMLR conservation measures constitute relevant standards needed to achieve conservation and rational use of Antarctic marine living resources,
- Noting that the International Plan of Action to prevent, deter and eliminate IUU fishing (IPOA-IUU) urges States to ensure that fishing vessels entitled to fly their flag do not engage in or support IUU fishing and requires that a Flag State be in a position to exercise its responsibility to control any vessel it registers and ensure such vessels do not engage in or support IUU fishing,
- <u>Determined</u> to pursue diplomatic and other action, in accordance with international law, with non-Contracting Parties that fail to cooperate with CCAMLR, including by failing to direct their flag vessels to cease IUU fishing and failing to take legal and other action against their flag vessels that disobey such directions,
- <u>Recognising</u> the value of cooperation and joint diplomatic approaches by CCAMLR Contracting Parties in undertaking such action and exerting influence,

urges all Contracting Parties to individually and collectively, including in other relevant international fora such as the United Nations Food and Agriculture Organization and regional fisheries management organisations, to the extent possible in accordance with their applicable laws and regulations:

- 1. Pursue diplomatic and other action, in accordance with international law, with non-Contracting Party Flag States, seeking, as appropriate, that they:
  - (i) recognise that CCAMLR conservation measures constitute relevant standards needed to achieve conservation and rational use of Antarctic marine living resources;
  - (ii) investigate the activities of vessels fishing under their flag in the Convention Area, in accordance with Article 94 of UNCLOS, and report findings of such investigations to the Commission;
  - (iii) accede to the Convention and cooperate with the Commission and, until such time as they do, direct their flag vessels not to fish in the Convention Area and take legal and other action against those vessels that disobey this directive;
  - (iv) grant permission for boarding and inspection by designated CCAMLR inspectors of their flag vessels suspected of, or found to be, fishing in an IUU manner in the Convention Area.
- 2. Seek the cooperation of non-Contracting Party Port States when IUU fishing vessels seek to use the ports of non-Contracting Parties, urging them to take the steps in accordance with Conservation Measure 10-07.

<b>RESOLUTION 27/XXVII</b>	Species	krill
Use of a specific tariff classification for Antarctic krill	Area	all
	Season	all
	Gear	all

The Commission,

Recognising the importance of krill within the Antarctic ecosystem,

<u>Mindful</u> of the continuing increase in krill notifications received by the CCAMLR Secretariat and the potential for krill catch rates in the CAMLR Convention Area to also increase,

Noting the increased demand for krill products on the final destination markets,

<u>Reaffirming</u> the importance of continuing the orderly development of the Antarctic krill fishery to ensure that the expanding fishery remains consistent with the objectives of the Convention,

urges the Contracting Parties,

To introduce into their domestic law, and use accordingly, an appropriate tariff classification in order to improve knowledge of the volume and trade of Antarctic krill.

## **RESOLUTION 28/XXVII** Ballast water exchange in the Convention Area

Species	all
Area	all
Season	all
Gear	all

The Commission,

- <u>Affirming</u> that CCAMLR was established to conserve the marine living resources of the Antarctic marine ecosystem,
- <u>Aware</u> of the potential for invasive marine organisms to be transported into or moved between biologically distinct regions within the Convention Area by ships in their ballast water,
- <u>Recalling</u> the requirements of Annex II to the Protocol on Environmental Protection to the Antarctic Treaty regarding conservation of Antarctic fauna and flora and in particular of the precautions taken to prevent the introduction of non-native species,
- <u>Conscious</u> that the International Convention for the Control and Management of Ships' Ballast Waters and Sediments, 2004 (IMO Ballast Water Management Convention), has yet to enter into force, but <u>noting</u> in particular its Article 13, which provides that in order to further the objectives of the Convention, Parties with common interests to protect the environment...in a given geographical area...shall endeavour...to enhance regional cooperation, including through the conclusion of regional agreements consistent with the Ballast Water Management Convention,
- <u>Recalling also</u> Resolution 3(2006) adopted by the Antarctic Treaty Consultative Meeting, and Resolution MEPC.163(56) adopted by the International Maritime Organisation, which adopted *Guidelines for Ballast Water Exchange in the Antarctic Treaty Area*,

<u>Desiring</u> to extend the application of the above mentioned guidelines to the whole of the CAMLR Convention Area,

- 1. Urges all Contracting Parties and non-Contracting Parties cooperating with CCAMLR to take particular measures to apply the existing IMO *Guidelines for Ballast Water Exchange in the Antarctic Treaty Area*, and also the *Guidelines for Ballast Water Exchange in the CAMLR Convention Area north of 60°S*, as set out in the annex to this resolution, as an interim measure to all ships engaged in harvesting and associated activities in the CAMLR Convention Area, before the Ballast Water Management Convention comes into force.
- 2. Furthermore, urges all Contracting Parties and non-Contracting Parties cooperating with CCAMLR to take action to develop effective treatment for ballast water.

#### GUIDELINES FOR BALLAST WATER EXCHANGE IN THE CAMLR CONVENTION AREA NORTH OF 60°S<sup>1</sup>

- 1. The application of these Guidelines should apply to those vessels covered by Article 3 of the IMO's International Convention for the Control and Management of Ships' Ballast Water and Sediments (the Ballast Water Management Convention), taking into account the exceptions in Regulation A-3 of the Convention, which are engaged in harvesting and associated activities in the CAMLR Convention Area (as set out in Article II.3 of the Convention). These Guidelines do not replace the requirements of the Ballast Water Management Convention, but supplement the interim Ballast Water Regional Management Plan for Antarctica under Article 13(3), which has been adopted in ATCM Resolution 3(2006) and IMO Resolution MEPC.163(56).
- 2. If the safety of the ship is in any way jeopardised by a ballast exchange, it shall not take place. Additionally these guidelines shall not apply to the uptake or discharge of ballast water and sediments for ensuring the safety of the ship in emergency situations or saving life at sea in the CAMLR Convention Area.
- 3. A Ballast Water Management Plan should be prepared for each vessel with ballast tanks entering the Convention Area, specifically taking into account the problems of ballast water exchange in cold environments and in Antarctic conditions.
- 4. Each vessel entering the Convention Area should keep a record of ballast water operations.
- 5. Vessels are strongly encouraged to not discharge any ballast water in the Convention Area.
- 6. For vessels intending to discharge ballast water within the Convention Area, ballast water should first be exchanged before arrival in the Convention Area (preferably north of either the Antarctic Polar Frontal Zone or 60°S, whichever is the furthest north) and at least 200 n miles from the nearest land in water 200 m deep. (If this is not possible for operational reasons then such exchange should be undertaken in waters 50 n miles from the nearest land in waters of 200 m depth.)
- 7. Only those tanks that will be discharged in the Convention Area would need to undergo ballast water exchange following the procedure in paragraph 6. Ballast Water Exchange of all tanks is encouraged for all vessels that have the potential/capacity to load cargo in the Convention Area, as Antarctic voyages are renowned for their changes to planned routes and activities.
- 8. If a vessel has taken on ballast water in the Convention Area and is intending to discharge ballast water in Arctic, sub-Arctic, or sub-Antarctic waters, it is recommended that ballast water should be exchanged north of the Antarctic Polar Frontal Zone, and at least 200 n miles from the nearest land in water at least 200 m deep. (If this is not possible for operational reasons then such exchange should be undertaken in waters 50 n miles from the nearest land in waters of 200 m depth).

- 9. Release of sediments during the cleaning of ballast tanks should not take place in the Convention Area.
- 10. For vessels that have spent significant time in the Arctic, ballast water sediment should preferably be discharged and tanks cleaned before entering the Convention Area. If this cannot be done then sediment accumulation in ballast tanks should be monitored and sediment should be disposed of in accordance with the ship's Ballast Water Management Plan. If sediments are disposed of at sea, then they should be disposed of in waters greater than 200 n miles from the shoreline in waters 200 m deep.
- 11. CCAMLR Members are invited to exchange information on invasive marine species or anything that will change the perceived risk associated with ballast waters.
  - <sup>1</sup> ATCM Resolution 3(2006) and IMO Resolution MEPC.163(56) set out identical practical guidelines for all vessels operating in the Antarctic Treaty Area (i.e. south of 60°S).

RESOLUTION 29/XXVIII	Species	all
Ratification of the Salvage Convention by Members of CCAMLR	Area	all
Radification of the Survage Convention by Members of Convention	Season	all

- <u>Recognising</u> the difficult and dangerous conditions experienced in high-latitude fisheries in the Convention Area,
- <u>Further considering</u> the remoteness of those waters and in consequence the difficulties of search and rescue response,
- Noting the duty to render assistance and to proceed with all possible speed to the rescue of persons in distress, as enshrined in the United Nations Convention on the Law of the Sea,
- <u>Conscious of</u> the importance of intervention in maritime accidents to ensure the safety of fishing crews and CCAMLR scientific observers and to minimise damage to the marine environment and the surrounding ecosystems,
- <u>Aware of</u> the potential costs associated with the rescue of fishing crews and CCAMLR scientific observers or the salvage of a vessel, its cargo or any other property,
- <u>Desiring</u> swift intervention in the event of a maritime accident without undue delay due to concern about the process to recover costs,

recommends all Members of CCAMLR that have not yet ratified the International Convention on Salvage, 1989, to consider its ratification, or the adoption of other mechanisms that Members may deem appropriate, to facilitate recovery of expenses reasonably incurred to operators of vessels that assist a vessel or any other property in danger in the CAMLR Convention Area.

<b>RESOLUTION 30/XXVIII</b>	Species	all
Climate change	Area	all
Chinate change	Season	all

- <u>Recognising</u> that global climate change is one of the greatest challenges facing the Southern Ocean,
- <u>Understanding</u> that the Southern Ocean will continue to warm over this century and believing that the Southern Ocean will experience increased acidification with possible impacts on its marine ecosystems,
- <u>Concerned</u> about the effects of climate change in Antarctica, on Antarctic marine living resources,
- <u>Recalling</u> Article II of the Convention, which provides, *inter alia*, that any harvesting and associated activities shall be conducted in accordance with provisions of this Convention and with the following principles of conservation:
  - prevention of decrease in the size of any harvested population to levels below those which ensure its stable recruitment;
  - maintenance of the ecological relationships between harvested, dependent and related populations of Antarctic marine living resources;
  - prevention of changes or minimisation of the risk of changes in the marine ecosystem which are not potentially reversible over two or three decades, taking into account the effects of environmental changes, with the aim of making possible the sustained conservation of Antarctic marine living resources,
- <u>Conscious</u> of the need to safeguard the environment and protect the integrity of marine ecosystems in the seas surrounding Antarctica in the face of climate change effects,
- Noting that management action can help build resilience and protect the unique Southern Ocean environment against potentially irreversible impacts of climate change, and ensure the continued conservation and rational use of the Antarctic marine living resources,

<u>Recalling</u> that the Commission has previously endorsed the work of the Scientific Committee (CCAMLR-XXVII, paragraph 4.61) in relation to the impacts of climate change,

- 1. Urges increased consideration of climate change impacts in the Southern Ocean to better inform CCAMLR management decisions.
- 2. Encourages the commitment of all CCAMLR Parties to actively contribute towards relevant science initiatives, such as the *Integrating Climate and Ecosystem Dynamics* science program, and the *Southern Ocean Sentinel* program, which will contribute information needed to improve CCAMLR management actions.

- 3. Encourages wide dissemination of the Scientific Committee on Antarctic Research's report on Antarctic Climate Change and the Environment when it is published at the end of November 2009, including among delegations to the United Nations Framework Convention on Climate Change (UNFCCC) 15th Conference of the Parties (CoP15) in Copenhagen in December 2009.
- 4. Requests that the Chairman of the Commission writes to the President of the Conference of the Parties of the UNFCCC, to express that the CAMLR Commission considers that an effective global response by the UNFCCC is urgently needed to address the challenge of climate change in order to protect and preserve the Southern Ocean ecosystems and their biodiversity.

<b>RESOLUTION 31/XXVIII</b>	Species	all
Best available science	Area	all
best uvulluble science	Season	all

- <u>Recognising</u> the importance of sound scientific advice as the centerpiece of its ecosystem approach to the conservation and management of Antarctic marine living resources,
- <u>Aware</u> that the availability of adequate scientific information is fundamental to carrying out the objectives of the Convention and, in particular, those in Article II,
- <u>Determined</u> to preserve its leading position in the development of the precautionary approach and the ecosystem approach embodied in Article II,
- <u>Conscious</u> that Article XIV establishes the Scientific Committee and that each Member of the Commission shall be a Member of the Scientific Committee and shall appoint a representative to the Committee with suitable scientific qualifications,
- <u>Emphasising</u> the importance of the effective participation of the developing Member countries in the work of the Scientific Committee and its working groups,
- <u>Reminded</u> that under Article XV, the Scientific Committee was established as a forum for consultation and cooperation concerning the collection, study and exchange of information and to provide to the Commission with assessments, analyses, reports and recommendations to implement the objectives of the Convention,
- <u>Reaffirming</u> its commitment to Article IX.4 of the Convention, whereby the Commission shall take full account of the recommendations and advice of the Scientific Committee in the development of measures to implement the principles of conservation embodied in the Convention,
- <u>Determined</u> to preserve its record as a global leader in science-based conservation, sustainable use and fisheries management,
- <u>Building</u> on the deliberations and conclusions of the Working Group for the Development of Approaches to Conservation of Antarctic Marine Living Resources (WG-DAC) in

1990 (CCAMLR-IX, Annex 7, Appendix 2) regarding the ways in which scientific evidence is used by the Commission to aid its decision-making, and the Commission's conclusion that the Commission should regard the Scientific Committee as the source of the best scientific evidence available (CCAMLR-IX, paragraph 7.6),

<u>Acknowledging</u> the recommendations received from the independent Review Panel in 2008 regarding the collection and use of scientific information in the conservation and management of Antarctic marine living resources,

urges all Members to,

- 1. Take full account of the best scientific information available from the Scientific Committee in the formulation, adoption and revision of conservation measures.
- 2. Work together to ensure that scientific information is adequately collected, reviewed and applied in a transparent fashion in accordance with sound scientific principles.
- 3. Facilitate a coordinated and coherent approach to ecosystem monitoring, research and management that provides robust scientific advice to the Commission by:
  - (i) participating actively in the work of the Scientific Committee and its working groups, and becoming involved in the programs initiated by these bodies;
  - (ii) contributing to the scientific data and real-time information necessary to the work of the Scientific Committee and its working groups.
- 4. Contribute to, and enhance the quality of, the work of the Scientific Committee and its working groups as a means to promote rigorous science-based discussions. In particular, Members are encouraged to:
  - (i) regularly notify the Commission of potentially relevant research and monitoring being conducted within the Convention Area;
  - (ii) promote active dialogue, information exchange and scientific collaborations between Members' representatives to the Commission and the Scientific Committee, and the scientists in their respective Member countries;
  - (iii) ensure the participation of scientists with suitable scientific qualifications or experience at intersessional and sessional meetings of the Scientific Committee and its working groups;
  - (iv) contribute to the capacity-building of the developing Member countries and to enhance their effective participation in the work of the Scientific Committee and its working groups, by providing, *inter alia*, financial assistance and training programs;
  - (v) seek mechanisms for obtaining financial means to provide scientific analysis and support for the Scientific Committee and its working groups more equitably among all Members of the Commission without compromising the quality of the scientific input.

- 5. Promote the independence and excellence of the Scientific Committee and its working groups process by:
  - (i) enabling the presentation to the Commission of their scientists' best, independent, objective advice;
  - (ii) providing for transparent and effective decision-making;
  - (iii) providing clear expression of the contents and significance of scientific findings to the Commission.
- 6. Support and encourage the peer review, wide distribution and discussion of assessments and other significant outputs of the Scientific Committee and its working groups, within and outside of CCAMLR's organisational structure.

<b>RESOLUTION 32/XXIX</b>	Species	all
Prevention, deterrence and elimination of IUU fishing	Area	all
in the Convention Area	Season	all
in the Convention Area	Gear	all

- <u>Convinced</u> that illegal, unreported and unregulated (IUU) fishing undermines the objectives of the Convention,
- <u>Concerned</u> about the increasing number of vessels repeatedly fishing in the Convention Area in an IUU manner,
- <u>Aware</u> that a number of vessels registered to non-Contracting Parties are engaged in activities which diminish the effectiveness of CCAMLR conservation measures,
- <u>Noting</u> that there have been sightings of IUU vessels fishing in the Convention Area using gillnetting,
- <u>Deeply concerned</u> that deep-sea gillnetting in the Convention Area and the associated ghost-fishing by lost or discarded nets has serious detrimental effects on the marine environment and many species of marine living resources,
- <u>Recognising</u> that IUU fishing is causing potentially irreversible damage to fish stocks and other marine species and preventing the Commission from achieving its objective of conservation of Antarctic marine living resources in the Convention Area,
- <u>Recalling</u> that Contracting Parties should cooperate in taking appropriate action to deter any activities which are not consistent with the objective of the Convention,
- <u>Also aware</u> that some Flag States do not comply with their obligations regarding jurisdiction and control according to international law in respect of fishing vessels entitled to fly their flag that carry out their activities in the Convention Area, and that as a result these vessels may not be under the effective control of such Flag States,

- <u>Deeply dismayed</u> that vessels that carry out activities in the Convention Area which do not comply with CCAMLR conservation measures are benefitting from the support provided by persons subject to the jurisdiction of Contracting Parties, including through participation in transhipment, transport and trade of illegally harvested catches or engagement on board or in the management of these vessels,
- <u>Also conscious</u> that, without prejudice to the primacy of the responsibility of the Flag State, taking action in accordance with existing domestic law against individuals who engage in, or support IUU fishing activities is one effective way to confront IUU fishing,
- <u>Also noting</u> that Contracting Parties are required to undertake inspections of all fishing vessels carrying *Dissostichus* spp. which enter their ports, and where there is evidence that the vessel has fished in contravention of CCAMLR conservation measures not allow the catch to be landed or transhipped,
- <u>Further concerned</u> that many of these vessels are flagged to non-Contracting Parties that have failed to respond to correspondence from the Commission and diplomatic and other representations by Commission Members seeking that they cooperate with the Commission,
- <u>Noting</u> in addition that many non-Contracting Parties whose vessels are engaged in IUU fishing in the Convention Area are also Parties to the United Nations Convention on the Law of the Sea (UNCLOS) and other relevant international agreements,
- <u>Also recalling</u> that Resolution 25/XXV on combating IUU fishing in the Convention Area by flag vessels of non-Contracting Parties referred to a range of action measures by which Contracting Parties should exert influence and seek the cooperation of non-Contracting Parties,
- <u>Further recognising</u> the importance of enhancing cooperation with non-Contracting Parties to help prevent, deter and eliminate IUU fishing in the Convention Area,

Reaffirming its commitment to eliminate IUU fishing in the Convention Area,

urges all Contracting Parties, individually and collectively, and to the extent possible in accordance with their applicable laws and regulations, to:

- 1. <u>Strengthen</u> their efforts to address the problem of IUU fishing in the Convention Area through implementation of all relevant CCAMLR conservation measures, including in particular:
  - Conservation Measure 10-03 regarding port inspections of vessels carrying toothfish
  - Conservation Measure 10-05 regarding the Catch Documentation Scheme for *Dissostichus* spp.
  - Conservation Measure 10-06 regarding a scheme to promote compliance by Contracting Party vessels with CCAMLR conservation measures

- Conservation Measure 10-07 regarding a scheme to promote compliance by non-Contracting Party vessels with CCAMLR conservation measures
- Conservation Measure 10-08 regarding a scheme to promote compliance by Contracting Party nationals with CCAMLR conservation measures
- Conservation Measure 10-09 regarding a notification system for transhipments within the Convention Area.
- 2. <u>Actively contribute</u>, to the extent possible<u></u> to the CCAMLR System of Inspection in the Convention Area.
- 3. <u>Pursue</u> action in accordance with international law, with non-Contracting Party Flag States, seeking, as appropriate, that they:
  - (i) recognise that CCAMLR conservation measures constitute relevant standards needed to achieve conservation and rational use of Antarctic marine living resources;
  - (ii) investigate the activities of vessels fishing under their flag in the Convention Area, in accordance with Article 94 of UNCLOS, and report findings of such investigations to the Commission;
  - (iii) direct their flag vessels not to fish in the Convention Area and take legal action in accordance with their domestic legislation against those vessels that disobey this directive;
  - (iv) grant permission for boarding and inspection by CCAMLR-designated inspectors of their flag vessels suspected of, or found to be, carrying out IUU fishing activities in the Convention Area, in accordance with the CCAMLR System of Inspection and the procedures set out therein.
- 4. <u>Seek</u> the cooperation of non-Contracting Party Port States when IUU fishing vessels seek to use the ports of non-Contracting Parties, urging them to take the steps in accordance with Conservation Measure 10-07, and also to take similar port inspection steps as provided for Contracting Parties in Conservation Measure 10-03, including providing the CCAMLR Secretariat with reports of port inspections conducted.
- 5. <u>Encourage</u> the cooperation of non-Contracting Parties to take similar steps to implement CCAMLR's Catch Documentation Scheme for *Dissostichus* spp. at their ports in order to verify the origin of *Dissostichus* spp. imported and/or re-exported from its territory and that it was caught in a manner consistent with CCAMLR's conservation measures as provided for Contracting Parties in Conservation Measure 10-05.

#### **RESOLUTION 33/XXX Provision of flag vessel information to Maritime Rescue Coordination Centres**

Species	all
Area	all
Season	all
Gear	all

The Commission,

- <u>Recognising</u> the difficult and dangerous conditions in which high-latitude fisheries operate in the Convention Area, and the challenges of search and rescue response,
- Noting the duty to render assistance and to act as quickly as possible in order to rescue persons in distress, as enshrined in the United Nations Convention on the Law of the Sea, the International Convention for the Safety of Life at Sea and other international conventions,
- Noting that many Contracting Parties have ratified the International Convention on Maritime Search and Rescue (SAR 1979),
- <u>Bearing in mind</u> that designated Search and Rescue (SAR) Areas cover the Convention Area, with search and rescue responsibilities being carried out by relevant Maritime Rescue Coordination Centres (MRCCs) in accordance with the arrangements that each State has established with the International Maritime Organization (IMO) in particular in the Global SAR Plan,

urges CCAMLR Members to provide, or encourage fishing vessels<sup>1</sup> under their flag to provide, contact details and other relevant information related to fishing vessels under their flag to the appropriate MRCC, in advance of vessels entering the Convention Area.

<sup>1</sup> For the purposes of this resolution, 'fishing vessel' means any vessel of any size used for, equipped to be used for, or intended for use for the purposes of fishing or fishing related activities, including support ships, fish processing vessels, vessels engaged in transhipment and carrier vessels equipped for the transportation of fishery products except container vessels and excluding Members' marine science research vessels.

<b>RESOLUTION 34/XXXI</b>	Species	all
Enhancing the safety of fishing vessels in the	Area	all
Convention Area	Season	all
	Gear	all

The Commission,

<u>Concerned</u> about the safety of life and potential environmental consequences of a maritime incident involving a fishing vessel operating in the CAMLR Convention Area,

<u>Recognising</u> the progress in the development at the International Maritime Organization (IMO) of a mandatory code for vessels operating in Polar waters,

<u>Recalling</u> Resolution 20/XXII on ice-strengthening standards in high-latitude fisheries and Resolution 23/XXIII on safety on board vessels fishing in the Convention Area, Noting the Cape Town Agreement of 2012 on the Implementation of the Provisions of the 1993 Protocol relating to the Torremolinos International Convention for the Safety of Fishing Vessels, 1977 ('Cape Town Agreement'),

encourages Members:

- 1. To continue the work, through their delegations to the IMO, on the mandatory code for ships operating in Polar waters.
- 2. To consider ratifying the Cape Town Agreement as soon as practicable.
- 3. To consider and implement appropriate measures to enhance the safety standards of those fishing vessels which they license to operate in the Convention Area.

<b>RESOLUTION 35/XXXIV</b>	Species	all
Vessels without nationality	Area	all
vessels without nationality	Season	all
	Gear	all

The Commission,

Concerned that vessels without nationality continue to operate in the Convention Area,

Recognising that vessels without nationality operate without governance and oversight,

- <u>Further recognising</u> that fishing in the Convention Area by vessels without nationality undermines the objective of the Convention and effectiveness of the conservation measures adopted by the Commission,
- 1. Affirms that fishing in the Convention Area by vessels determined under international law to be without nationality undermines the Convention and the conservation measures adopted by the Commission and that these vessels are engaged in illegal, unreported and unregulated (IUU) fishing.
- 2. Encourages Contracting Parties and non-Contracting Parties to take measures in accordance with their applicable domestic legislation and international law, including by sharing information about the activities of vessels without nationality and, where appropriate, by enacting domestic legislation, to prevent and deter vessels without nationality from engaging in fishing or fishing-related activities in the Convention Area.
- 3. Encourages Contracting Parties and non-Contracting Parties to take action, in accordance with their applicable domestic legislation and international law, against vessels without nationality that have engaged in IUU fishing, including to prohibit the landing and transhipment of fish and fish products and access to port services<sup>1</sup> by such vessels.
- 4. Encourages Members to cooperate with non-Contracting Party Flag States to strengthen their legal, operational and institutional capacity to take action against their flagged vessels that have engaged in IUU fishing in the Convention Area, including the imposition of adequate sanctions, as an alternative to de-registering such vessels, thereby rendering such vessels without nationality.
  - <sup>1</sup> Except where such access is essential to the safety or health of the crew or the safety of the vessel.

# POLICY TO ENHANCE COOPERATION BETWEEN CCAMLR AND NON-CONTRACTING PARTIES

#### POLICY TO ENHANCE COOPERATION BETWEEN CCAMLR AND NON-CONTRACTING PARTIES<sup>1</sup>

The Commission, in order to:

- ensure the effectiveness of CCAMLR conservation measures;
- enhance cooperation with non-Contracting Parties, including those implicated in fishing which undermines the effectiveness of those measures (hereafter referred to as illegal, unreported and unregulated fishing (IUU) fishing); and
- eliminate IUU fishing, including that by non-Contracting Parties,

hereby adopts the following policy:

- I. The Executive Secretary is requested to develop a list of non-Contracting Parties implicated in IUU fishing and/or trade either after the adoption of this policy or during the three years prior, which has undermined the effectiveness of CCAMLR conservation measures.
- II. The Chairman of the Commission shall write to the Minister for Foreign Affairs of each non-Contracting Party included in the abovementioned list explaining how IUU fishing undermines the effectiveness of CCAMLR conservation measures. The letter, as appropriate, will:
  - (a) invite and encourage non-Contracting Parties to attend as observers at meetings of the Commission in order to improve their understanding of the work of the Commission and the effects of IUU fishing;
  - (b) encourage non-Contracting Parties to accede to the Convention;
  - (c) inform non-Contracting Parties of the development and implementation of the CCAMLR Catch Documentation Scheme for *Dissostichus* spp. and provide them with a copy of the conservation measure and the explanatory memorandum;
  - (d) encourage non-Contracting Parties to participate in the CCAMLR Catch Documentation Scheme and draw their attention to the consequences for them of not participating;
  - (e) highlight the CDS Fund as a potential mechanism that could provide assistance for projects which would help prevent, deter and eliminate IUU fishing in the Convention Area and encourage non-Contracting Parties to request such assistance from the Commission by contacting the Secretariat with information on the support required for consideration by the Commission at its annual meeting;

<sup>&</sup>lt;sup>1</sup> As adopted at CCAMLR-XVIII and amended at CCAMLR-XXV and CCAMLR-XXVII.

- (f) request non-Contracting Parties to prevent their flag vessels from fishing in the Convention Area in a manner which undermines the effectiveness of measures adopted by CCAMLR to ensure conservation and sustainably managed fisheries;
- (g) if their flag vessels are involved in IUU fishing, request non-Contracting Parties to provide information to the CCAMLR Secretariat on their vessels' activities, including catch and effort data;
- (h) seek the assistance of non-Contracting Parties in investigating the activities of their flag vessels suspected of being involved in IUU fishing, including inspecting such vessels when they next reach port;
- (i) request non-Contracting Parties to report to the CCAMLR Secretariat on landings and transhipments in their ports in accordance with the format specified in Attachment A; and
- (j) request non-Contracting Parties to deny landing or transhipments in their ports for fish harvested in CCAMLR waters not taken in compliance with CCAMLR conservation measures and requirements under the Convention.
- III. Parties shall individually and collectively take all appropriate efforts to implement or assist in the implementation of this policy; such efforts may include taking concerted action on joint demarches on non-Contracting Parties to complement correspondence from the Chairman.
- IV. The Commission will annually review the effectiveness of the implementation of this policy.
- V. The Executive Secretary will inform non-Contracting Parties concerned of new conservation measures adopted by CCAMLR after each annual meeting of the Commission.

#### SUBMISSION OF INFORMATION BY NON-CONTRACTING PARTIES ON LANDINGS AND TRANSHIPMENTS OF TOOTHFISH (DISSOSTICHUS SPP.) IN THEIR PORTS

To the extent possible the required information should be submitted in the following format:

- (i) whether the vessel is a fishing or cargo vessel; if it is a fishing vessel, what type of vessel (trawler/longliner);
- (ii) the name, international call sign and registration number of the vessel;
- (iii) the flag and port of registration;
- (iv) whether an inspection had been conducted by the Port State and, if so, its findings, including information on the fishing licence of the vessel concerned;
- (v) the species of fish involved, including the weight and form of catch, and whether it was landed or transhipped;
- (vi) if a fishing vessel, the location(s) in which it had operated according to the vessel's records and where it reported the catch as having been taken (CCAMLR or non CCAMLR); and
- (vii) the nature of any matters requiring further investigation by the Flag State.

### CCAMLR COOPERATION ENHANCEMENT PROGRAM

#### **Objectives**

The aim of this Cooperation Enhancement Program is to encourage and build the capacity of non-Contracting Parties to cooperate with CCAMLR. The ultimate desired outcome is more countries working with CCAMLR to combat illegal, unreported and unregulated (IUU) fishing on the water and in their ports.

Cooperation between non-Contracting Parties and CCAMLR may be through:

- exchange of information about IUU fishing with CCAMLR;
- participation in key CCAMLR initiatives, such as the Catch Documentation Scheme for *Dissostichus* spp. (CDS), through implementation of conservation measures;
- acceding to the Convention and/or joining the Commission, as appropriate.

#### **Guiding Principles**

The Cooperation Enhancement Program has the following attributes:

- a focus on technical cooperation;
- flexibility to tailor cooperation to meet the needs of both the Commission and the recipient State on a case-by-case basis;
- a partnership model involving the CCAMLR Secretariat, experienced CCAMLR Member(s) as sponsors and the recipient States(s);
- matching of sponsors and recipients based on expertise, historical relationships between States and proximity;
- central repository of information and training material by the CCAMLR Secretariat.

#### Resourcing

CCAMLR Members and the Secretariat are able to submit proposals for consideration by the Commission under the auspices of the CDS Fund. Proposals will be considered by the Commission at its annual meeting against the provisions established under Conservation Measure 10-05, Annex B. Contracting Parties are encouraged to make contributions into the CDS Fund.

CCAMLR Members can develop their own training materials at any time as required. To encourage consistency and ensure effective use of resources, CCAMLR Members will actively share training materials. This will be facilitated by the Secretariat maintaining a central repository of relevant materials and information on the CCAMLR website. CCAMLR conservation measures will always form the basis of technical and training cooperation. CCAMLR will fund the development of a package of standing training materials for the CDS that will be available to all Members.

#### Selecting Countries for Capacity Building

The Commission will agree a priority list of countries that may benefit from technical cooperation and update this list as required. The list will be developed from information submitted by Members, including reports on the activity and movement of IUU fishing vessels and their interactions with non-Contracting Parties.

Inclusion of countries on the list will be guided by the following criteria:

- The country is a key Flag and/or Port State for toothfish, and its cooperation would assist the Commission to better control IUU fishing and trade of fish caught in an IUU manner and/or achieve the objective of the Convention.
- The country is open to change and there is genuine political will to cooperate with CCAMLR and combat IUU fishing, but the country does not do so because it lacks the resources or expertise.
- With some training and technical assistance over time, the country would eventually be able to implement relevant conservation measures on their own.
- The country has appropriate government structures to commit the necessary time and resources to allow it to effectively participate in technical cooperation and is prepared to make a commitment to such cooperation (for example, by nominating a competent authority for implementation of the CDS).

#### <u>Reporting</u>

CCAMLR Members are encouraged to report on the nature and outcomes of their technical cooperation. This reporting is at the discretion of Members, but could take the form of a Commission circular or a presentation at the Commission meeting.

TEXT OF THE CCAMLR SYSTEM OF INSPECTION

## **TEXT OF THE CCAMLR SYSTEM OF INSPECTION**<sup>1</sup>

I. Each Member of the Commission may designate Inspectors referred to in Article XXIV of the Convention.

- (a) Designated Inspectors shall be familiar with the fishing and scientific research activities to be inspected, the provisions of the Convention and measures adopted under it.
- (b) Members shall certify the qualifications of each Inspector they designate.
- (c) Inspectors shall be nationals of the Contracting Party which designates them and, while carrying out inspection activities, shall be subject solely to the jurisdiction of that Contracting Party.
- (d) Inspectors shall be able to communicate in the language of the Flag State of the vessels on which they carry out their activities.
- (e) Inspectors shall be accorded the status of ship's officer while on board such vessels.
- (f) Names of Inspectors shall be communicated to the Secretariat within fourteen days of designation.

II. The Commission shall maintain a register of certified Inspectors designated by Members.

(a) The Commission shall communicate, each year, the register of Inspectors to each Contracting Party within a month of the last day of the Commission meeting.

III. In order to verify compliance with conservation measures adopted under the Convention, Inspectors designated by Members shall be entitled to board a fishing or fisheries research vessel in the area to which the Convention applies to determine whether the vessel is, or has been, engaged in scientific research, or harvesting, of marine living resources<sup>2</sup>.

- (a) Inspection may be carried out by designated Inspectors from vessels of the Designating Member.
- (b) Ships carrying Inspectors shall carry a special flag or pennant approved by the Commission to indicate that the Inspectors on board are carrying out inspection duties in accordance with this system.

<sup>&</sup>lt;sup>1</sup> As adopted at CCAMLR-VII (paragraph 124) and amended at CCAMLR-XII (paragraphs 6.4 and 6.8), CCAMLR-XIII (paragraph 5.26), CCAMLR-XIV (paragraphs 7.22, 7.26 and 7.28), CCAMLR-XV (paragraph 7.24), CCAMLR-XVI (paragraph 8.14), CCAMLR-XVIII (paragraph 8.25), CCAMLR-XXV (paragraph 12.73) and CCAMLR-XXVI (paragraphs 13.79 to 13.83).

<sup>&</sup>lt;sup>2</sup> The System of Inspection applies to flag vessels of all Members of the Commission and Contracting Parties.

- (c) Such Inspectors may also be placed on board vessels, with the schedule of embarkation and disembarkation of Inspectors subject to arrangements to be concluded between the Designating Member and the Flag State.
- IV. Each Contracting Party shall provide to the Secretariat:
  - (a) One month before the commencement of the research cruise and in accordance with Conservation Measure 24-01 'The Application of Conservation Measures to Scientific Research', the names of all vessels intending to conduct fishing for research purposes.
  - (b) Within seven days of the issuance of each permit or licence in accordance with Conservation Measure 10-02 'Licensing and Inspection Obligations of Contracting Parties with regard to their Flag Vessels Operating in the Convention Area', the following information about licences or permits issued by its authorities to its flag vessels authorising them to fish in the Convention Area:
    - name of the vessel;
    - time periods authorised for fishing (start and end dates);
    - area(s) of fishing;
    - species targeted; and
    - gear used.
  - (c) By 31 August, an annual report of steps it has taken to implement the inspection, investigation and sanction provisions of Conservation Measure 10-02 'Licensing and Inspection Obligations of Contracting Parties with regard to their Flag Vessels Operating in the Convention Area'.
- V. (a) Any vessel present in the Convention Area for the purpose of harvesting or conducting scientific research on marine living resources shall, when given the appropriate signal in the International Code of Signals by a ship carrying an Inspector (as signified by flying the flag or pennant referred to above), stop or take other such actions as necessary to facilitate the safe and prompt transfer of the Inspector to the vessel, unless the vessel is actively engaged in harvesting operations, in which case it shall do so as soon as practicable.
  - (b) The Master of the vessel shall permit the Inspector, who may be accompanied by appropriate assistants, to board the vessel.

VI. Inspectors shall have the authority to inspect catch, nets and other fishing gear as well as harvesting and scientific research activities, and shall have access to records and reports of catch and location data insofar as necessary to carry out their functions.

- (a) Each Inspector shall carry an identity document issued by the Designating Member in a form approved or provided by the Commission stating that the Inspector has been designated to carry out inspection in accordance with this system.
- (b) On boarding a vessel, an Inspector shall present the document described in paragraph VI(a), above.

- (c) The inspection shall be carried out so that the vessel is subject to the minimum interference and inconvenience. Inquiries shall be limited to the ascertainment of facts in relation to compliance with the Commission measures in effect for the Flag State concerned.
- (d) Inspectors may take photographs and/or video footage as necessary to document any alleged violation of Commission measures in force.
- (e) Inspectors shall affix an identification mark approved by the Commission to any net or other fishing gear which appears to have been used in contravention to conservation measures in effect and shall record this fact in the reports and notification referenced in paragraph VIII, below.
- (f) Inspectors shall be provided appropriate assistance by the Master of the vessel in carrying out their duties, including access as necessary to communications equipment.
- (g) Each Contracting Party, subject to and in accordance with their applicable laws and regulations, including rules governing the admissibility of evidence in domestic courts, shall consider and act on reports from Inspectors of Designating Members under this scheme on the same basis as reports from its own inspectors, and both Contracting Party and designating Member concerned shall cooperate in order to facilitate judicial or other proceedings arising from any such report.

VII. If a vessel refuses to stop or otherwise facilitate transfer of an Inspector, or if the Master or crew of a vessel interferes with the authorised activities of an Inspector, the Inspector involved shall prepare a detailed report, including a full description of all the circumstances and provide the report to the Designating Member to be transmitted in accordance with the relevant provisions of paragraph IX.

- (a) Interference with an Inspector or failure to comply with reasonable requests made by an Inspector in the performance of his duties shall be treated by the Flag State as if the Inspector were an Inspector of that State.
- (b) The Flag State shall report on actions taken under this paragraph in accordance with paragraph XI, below.

VIII. Inspectors shall complete the approved CCAMLR inspection report form.

- (a) The Inspector shall provide a written explanation, on the inspection report form, of any alleged violation of Commission measures in force. The Inspector shall allow the Master of the vessel being inspected to comment, on the inspection report form, about any aspect of the inspection.
- (b) The Inspector shall sign the inspection report form. The Master of the inspected vessel shall be invited to sign the inspection report form to acknowledge receipt of the report.
- (c) Before leaving the vessel that has been inspected, the Inspector shall give the Master of that vessel a copy of the completed inspection form.

- (d) The Inspector shall provide a copy of the completed inspection form along with photographs and video footage to the Designating Member not later than 15 days of his/her arrival to port.
- (e) The Designating Member shall forward a copy of the inspection form not later than 15 days from its reception along with two copies of photographs and video footage to the CCAMLR Executive Secretary who shall forward one copy of this material to the Flag State of the inspected vessel not later than seven days from receipt.
- (f) Fifteen days after the transmission of the completed inspection form to the Flag State, the CCAMLR Executive Secretary shall transmit that form to Members together with comments or observations, if any, received from the Flag State.

IX. Any supplementary reports or information, or any report prepared in accordance with paragraph VII, shall be provided by the Designating Member to the CCAMLR Executive Secretary. The latter shall provide such reports or information to the Flag State, which shall be then afforded the opportunity to comment. The CCAMLR Executive Secretary shall transmit the reports or information to Members within 15 days following their receipt from the Designating Member, and the observations or comments, if any, received from the Flag State.

X. A fishing vessel present in the area of application of the Convention shall be presumed to have been engaged in scientific research, or harvesting, of marine living resources (or to have been commencing such operations) if one or more of the following four indicators have been reported by an inspector, and there is no information to the contrary:

- (a) fishing gear was in use, had recently been in use or was ready to be used, e.g.:
  - nets, lines or pots were in the water;
  - trawl nets and doors rigged;
  - baited hooks, baited pots or traps or thawed bait were ready for use;
  - log indicated recent fishing or fishing commencing;
- (b) fish which occur in the Convention Area were being processed or had recently been processed, e.g.:
  - fresh fish or fish waste were on board;
  - fish were being frozen;
  - from operational or product information;
- (c) fishing gear from the vessel was in the water, e.g.:
  - fishing gear bore the vessel's markings;
  - fishing gear matched that on the vessel;
  - log indicated gear in the water;
- (d) fish (or their products) which occur in the Convention Area were stowed on board.

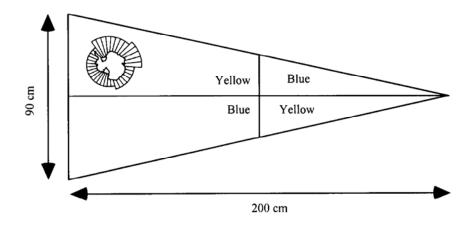
XI. If, as a result of inspection activities carried out in accordance with these provisions, there is evidence of violation of measures adopted under the Convention, the Flag State shall take steps to prosecute and, if necessary, impose sanctions.

XII. The Flag State shall, within fourteen days of the laying of charges or the initiation of proceedings relating to a prosecution, inform the Secretariat of this information, and shall continue thereafter to inform the Secretariat as the prosecution develops or is concluded. In addition, the Flag State shall at least once a year report to the Commission, in writing, about the results of such prosecutions and sanctions imposed. If a prosecution has not been completed, a progress report shall be made. When a prosecution has not been launched, or has been unsuccessful, the report shall contain an explanation.

XIII. Sanctions applied by Flag States in respect to infringements of CCAMLR provisions shall be sufficiently severe as to effectively ensure compliance with CCAMLR conservation measures and to discourage infringements and shall seek to deprive offenders of any economic benefit accruing from their illegal activities.

XIV. The Flag State shall ensure that any of its vessels which have been found to have contravened a CCAMLR conservation measure do not carry out fishing operations within the Convention Area until they have complied with the sanctions imposed.

#### **INSPECTION PENNANT**



#### FISHING GEAR IDENTIFICATION MARK

A standard marker has been approved for identifying fishing gear that has been judged by an Inspector to be contrary to standards set by the Commission. It is in the form of a sealable plastic ribbon with an identifying number stamped into it. The identifying number is to be recorded in the appropriate space in the form for reporting the inspection.



# **IDENTIFICATION DOCUMENT**

Inspectors are required to carry an identity document of the type shown below.

Fro	ont
COMMISSION FOR THE CONSERVATION OF ANTARCTIC MARINE LIVING RESOURCES	
The Bearer of this Document	(Name in Capitals)
(Signation (Signation ) (Signat	approved by the Commission.
Issued by:	
Signature:	Date:
(Name of issuing country in capital	
Photograph	
Ba	ck
Ba	ck
Ba The bearer of this card is an a CCAMLR System of Ob:	authorised inspector under the
The bearer of this card is an a	authorised inspector under the servation & Inspection un inspecteur autorisé à agir
The bearer of this card is an a CCAMLR System of Ob Le porteur de cette carte est	authorised inspector under the servation & Inspection un inspecteur autorisé à agir et d'inspection de la CCAMLR. имента является инспектором но Системе АНТКОМа по
The bearer of this card is an a CCAMLR System of Ob Le porteur de cette carte est selon le Système d'observation Предъявитель настоящего доку уполномоченным соглас	authorised inspector under the servation & Inspection un inspecteur autorisé à agir et d'inspection de la CCAMLR. имента является инспектором но Системе АНТКОМа по и инспекции es un inspector autorizado
The bearer of this card is an a CCAMLR System of Ob Le porteur de cette carte est selon le Système d'observation Предъявитель настоящего доку уполномоченным соглас наблюдению El portador de esta tarjeta según el Sistema de Observaci Der Träger dieses Ausweises is Inspektions- und Beobachtungss 本 証 の所持人 は 南相	authorised inspector under the servation & Inspection un inspecteur autorisé à agir et d'inspection de la CCAMLR. имента является инспектором но Системе АНТКОМа по и инспекции es un inspector autorizado ón e Inspección de la CCRVMA st ein im Rahmen des CCAMLR systems authorisierter Inspekto Бо海洋性物資源の こ АМL R)の監視及
The bearer of this card is an a CCAMLR System of Ob: Le porteur de cette carte est selon le Système d'observation Предъявитель настоящего доку уполномоченным соглас наблюдению El portador de esta tarjeta según el Sistema de Observaci Der Träger dieses Ausweises is Inspektions- und Beobachtungss 本証の所持人は南極 宋存に関する美給) (C C	authorised inspector under the servation & Inspection un inspecteur autorisé à agir et d'inspection de la CCAMLR. /мента является инспектором но Системе АНТКОМа по и инспекции es un inspector autorizado ón e Inspección de la CCRVMA st ein im Rahmen des CCAMLR systems authorisierter Inspekto 區の海洋性物資源の こ A M L R)の監視及 正規の検査員である
The bearer of this card is an a CCAMLR System of Ob Le porteur de cette carte est selon le Système d'observation Предъявитель настоящего доку уполномоченным соглас наблюдению El portador de esta tarjeta según el Sistema de Observaci Der Träger dieses Ausweises is Inspektions- und Beobachtungss 本証の所持人は南和 深存に関する条約(C C 検査の側度に基づく と중의 소지자는 납국 해	authorised inspector under the servation & Inspection un inspecteur autorisé à agir et d'inspection de la CCAMLR. /мента является инспектором но Системе АНТКОМа по и инспекции es un inspector autorizado ón e Inspección de la CCRVMA et ein im Rahmen des CCAMLR systems authorisierter Inspekto 庭の海洋性物資源の こ A M L R ) の監視及 正規の検査員である 양생물 자원보존위원회의
The bearer of this card is an a CCAMLR System of Ob Le porteur de cette carte est selon le Système d'observation Предъявитель настоящего доку уполномоченным соглас наблюдению El portador de esta tarjeta según el Sistema de Observaci Der Träger dieses Ausweises is Inspektions- und Beobachtungss 本証の所持人は南極 呆存に関する条約 (CC 検査の制度に基づく	authorised inspector under the servation & Inspection un inspecteur autorisé à agir et d'inspection de la CCAMLR. /мента является инспектором но Системе АНТКОМа по и инспекции es un inspector autorizado ón e Inspección de la CCRVMA st ein im Rahmen des CCAMLR systems authorisierter Inspekto 庭の海洋性物資源の こ A M L R ) の監視及 正規の検査員である 양생물 자원보존위원회의 리한을 부어받은 겁사관입. ct upowaznionym inspektorem Obserwacji i Kontroli Konwenc

# TEXT OF THE CCAMLR SCHEME OF INTERNATIONAL SCIENTIFIC OBSERVATION

#### TEXT OF THE CCAMLR SCHEME OF INTERNATIONAL SCIENTIFIC OBSERVATION<sup>1</sup>

A. Each Member of the Commission may designate observers referred to in Article XXIV of the Convention.

- (a) The Commission will specify activities of scientific observers on board vessels. These activities are described in Annex I and may be modified taking into account advice from the Scientific Committee. Additional scientific activities may be agreed between the Receiving and Designating Member States provided these do not conflict with, or detract from, the activities specified by the Commission.
- (b) The Member wishing to place scientific observers on board a vessel of another Member shall be referred to as the 'Designating Member' and the Member who accepts a scientific observer on board its vessel shall be referred to as the 'Receiving Member'. Scientific observers in this scheme shall be nationals of the Designating Member and shall conduct themselves in accordance with the customs and order existing on the vessel on which they are operating.
- (c) Members shall designate adequately qualified scientific observers who shall be familiar with the harvesting and scientific research activities to be observed, the provisions of the Convention and the measures adopted under it and who are adequately educated and trained to carry out competently the duties of scientific observers as required by the Commission.
- (d) Scientific observers shall be able to communicate in the language of the Flag State of the vessels on which they carry out their activities.
- (e) Scientific observers shall each carry a document issued by the Designating Member in a form approved by the Commission identifying them as CCAMLR scientific observers.
- (f) Scientific Observers shall submit to the Commission through the Designating Member, not later than one month after the completion of the observer trip or after the return of the observer to his/her home country, all observer logbooks and reports of each observation assignment undertaken, using the observation formats approved by the Scientific Committee as they appear in the *Scientific Observers Manual*. The Secretariat shall send a copy of the scientific observer's report to the Receiving Member within 14 days of receipt. The language of the scientific observer's report shall be in one of the Commission's official languages, as agreed upon in the bilateral agreement between the Designating and Receiving Members.

<sup>&</sup>lt;sup>1</sup> As adopted at CCAMLR-XI (paragraph 6.11) and amended at CCAMLR-XVI (paragraph 8.21) and CCAMLR-XXVII (paragraph 13.68).

- (g) The Designating Member, in consultation with the scientific observer, shall be responsible for providing clarification about data collected, observations made, and incidents that may have occurred during deployment.
- (h) Upon review of the observer's report, the Receiving Member shall advise the Secretariat and the Designating Member of any discrepancies as soon as they are identified. In the event of such notification, the Designating and Receiving Members will make every effort to resolve the issue. If the Designating and Receiving Members notify the Secretariat that they are unable to resolve such issues, the Secretariat will note any unresolved discrepancy.

B. In order to promote the objectives of the Convention, Members agree to take on board their vessels engaged in scientific research or harvesting of marine living resources designated scientific observers, who shall operate in accordance with bilateral arrangements concluded.

Such a bilateral arrangement shall include the following principles:

- (a) The scientific observers shall be given the status of ship's officers. Accommodation and meals for scientific observers on board shall be of a standard commensurate with this status.
- (b) Receiving Members shall ensure that their vessel operators cooperate fully with the scientific observers to enable them to carry out the tasks assigned to them by the Commission. This will include allowing scientific observers access to data, equipment and those operations of the vessel necessary to fulfil their duties as required by the Commission.
- (c) Receiving Members shall ensure that their vessel operators cooperate fully with scientific observers to enable the observers to carry out their data collection duties as specified in the *Scientific Observers Manual* without impediment or influence. Arrangements shall be made for messages to be sent and received on behalf of scientific observers using the vessel's communication equipment and operator. Reasonable costs of such communications shall normally be borne by the Designating Member. After notifying the Master, scientific observers shall be allowed such access as is necessary to undertake observation duties, including the vessel's navigation equipment and personnel to determine the vessel's position, course and speed.
- (d) Receiving Members shall take appropriate action with respect to their vessels to ensure safe working conditions, the protection, security and welfare of scientific observers in the performance of their duties, and to provide them with medical care and safeguard their freedom and dignity in adherence to all pertinent international maritime regulations.
- (e) For transfers at sea, Members shall: (i) ensure that their vessel operators conduct transfers of observers under safe conditions and with the agreement of the observers (ii) conduct the transfer in a manner which maximises the safety of observers and crew during the procedure, and (iii) provide experienced crew members to assist observers during any transfer which is made.

- (f) Arrangements involving the transportation and boarding of scientific observers shall be organised so as to minimise interference with harvesting and research operations.
- (g) Scientific observers shall provide to the relevant masters copies of such records, prepared by the scientific observers, as the masters may wish to retain.
- (h) Designating Members shall ensure that their scientific observers carry insurance satisfactory to the Parties concerned.
- (i) Transportation of scientific observers to and from boarding points shall be the responsibility of the Designating Member.
- (j) Unless otherwise agreed, the equipment, clothing and salary and any related allowances of a scientific observer shall normally be borne by the Designating Member. The vessel of the Receiving Member shall bear the cost of on-board accommodation and meals of the scientific observer.
- (k) The bilateral arrangement shall address such other matters as deemed appropriate by both the Designating and Receiving Members, such as liability and confidentiality.

C. For each observer deployed, the Designating Members shall provide the following information to the Secretariat prior to the deployment of the observer:

- (a) date of signing the arrangement;
- (b) name and flag of the vessel receiving the observer;
- (c) Member designating the observer;
- (d) area of fishing (CCAMLR statistical area, subarea, division);
- (e) type of data to be collected by the observer and submitted to the Secretariat (e.g. by-catch, target species, biological data);
- (f) expected dates of the start and end of the observation program;
- (g) expected date of returning the observer to his/her home country.

D. In order to maintain the objectivity and scientific integrity of the data, Designating Members, Receiving Members, the vessels on which scientific observers are deployed and the scientific observers themselves, shall uphold and promote the following provisions:

- (a) A scientific observer appointed in accordance with the CCAMLR Scheme of International Scientific Observation shall not:
  - (i) contravene the requirements established in the laws and regulations of the Receiving Member or violate general rules of behaviour and safety that

apply to all vessel personnel, provided such rules do not interfere with the duties of the observer under this Scheme, as stipulated in the bilateral arrangement between the Designating and the Receiving Members;

- (ii) inhibit the proper functioning and fishing activities of the vessel;
- (iii) solicit or accept, directly or indirectly, any gratuity, gift, favour, loan, or anything of monetary value from anyone who conducts fishing or fish processing activities that are regulated by CCAMLR, or who has interests that may be substantially affected by the performance or non-performance of the official duties of scientific observers, with the exception of meals, accommodations, or salary when provided by the vessel;
- (iv) have been convicted of a serious criminal offense for five years prior to appointment as an observer;
- (v) engage in any illegal actions or any other activities that would reflect negatively on his/her image as a professional scientist, on other scientific observers, on the integrity of data collection, or on CCAMLR as a whole;
- (vi) have any financial interest in, or relationship with, any vessel or business harvesting or processing products from a CCAMLR fishery.
- (b) The owner, Master, agent, and crew of a vessel on which a scientific observer is deployed shall not:
  - (i) offer a scientific observer, either directly or indirectly, any gratuity, gift, favour, loan, or anything of monetary value, except for meals, accommodations or salary when provided by the vessel;
  - (ii) intimidate, or interfere with the duties of a scientific observer;
  - (iii) interfere with or bias the sampling procedure employed by a scientific observer;
  - (iv) tamper with, destroy, or discard a scientific observer's collected samples, equipment, records, photographic film, papers, or effects without the express consent of the observer;
  - (v) prohibit, impede, threaten, or coerce, an observer from/into collecting samples, making observations, or otherwise performing the observer's duties; or
  - (vi) harass a scientific observer.
- (c) Deployment limitations. Designating Members shall seek, to the extent possible, to avoid having a scientific observer appointed in accordance with the CCAMLR Scheme of International Scientific Observation undertake multiple consecutive trips on the same vessel.

- (d) Confidentiality. Designating Members shall require that a scientific observer appointed in accordance with the CCAMLR Scheme of International Scientific Observation shall not:
  - disclose verbal, written, or other evidence or observations made on-board a vessel, or observations made in a processing facility, including data or commercially sensitive vessel-specific fishing, processing, and marketing information, to any person except to the Secretariat and as provided for in the bilateral arrangement;
  - (ii) take data or observer logbooks from one vessel onto another, except that if an observer is unable to submit data before being redeployed on another vessel, the scientific observer shall take reasonable steps to safeguard the data and observer logbooks.
- E. (a) When the Designating Member receives information regarding actions of the scientific observer that may contravene the provisions of this Scheme, the Designating Member shall take prompt and appropriate action, in accordance with its domestic law. The Designating Member will notify the Receiving Member and the Commission of any appropriate action taken.
  - (b) When the Receiving Member receives information regarding actions of the vessel owner, Master, agent, or crew that may contravene the provisions of this Scheme, the Receiving Member shall take prompt and appropriate action, in accordance with its domestic law. The Receiving Member will notify the Designating Member and the Commission of any appropriate action taken.

F. Members who have designated scientific observers will take the initiative in implementing assignments identified by the Commission.

G. The scope of functions and tasks described in Annex I should not be interpreted to suggest in any way the number of required observers which will be accepted on board a vessel.

#### FUNCTIONS AND TASKS OF INTERNATIONAL SCIENTIFIC OBSERVERS ON BOARD VESSELS ENGAGED IN SCIENTIFIC RESEARCH OR HARVESTING OF MARINE LIVING RESOURCES

1. The function of scientific observers on board vessels engaged in scientific research or harvesting of marine living resources is to observe and report on the operation of fishing activities in the Convention Area with the objectives and principles of the Convention for the Conservation of Antarctic Marine Living Resources in mind.

2. In fulfilling this function, scientific observers will undertake the following tasks, using the observation formats approved by the Scientific Committee:

- (i) record details of the vessel's operation (e.g. partition of time between searching, fishing, transit etc., and details of hauls);
- (ii) take samples of catches to determine biological characteristics;
- (iii) record biological data by species caught;
- (iv) record by-catches, their quantity and other biological data;
- (v) record entanglement and incidental mortality of birds and mammals;
- (vi) record the procedure by which declared catch weight is measured and collect data relating to the conversion factor between green weight and final product in the event that catch is recorded on the basis of weight of processed product;
- (vii) prepare reports of their observations using the observation formats approved by the Scientific Committee and submit them to CCAMLR through the Designating Member;
- (viii) assist, if requested, the captain of the vessel in the catch recording and reporting procedures;
- (ix) undertake other tasks as may be decided by mutual agreement of the parties involved;
- (x)<sup>1</sup> collect and report factual data on sightings of fishing vessels in the Convention Area, including vessel type identification, position and activity;
- (xi)<sup>2</sup> collect information on fishing gear loss and garbage disposal by fishing vessels at sea.

<sup>&</sup>lt;sup>1</sup> Added in accordance with CCAMLR-XVII (paragraph 8.16). The Commission decided to review the effectiveness and the need to continue this activity after a two-year trial period (CCAMLR-XVII, paragraph 8.17).

<sup>&</sup>lt;sup>2</sup> Added in accordance with CCAMLR-XVIII (paragraph 8.21).